

Land and Minerals Department

Tax Forfeited Sealed Bid Timber Auction February 17, 2022 9:30 a.m.



Land Commissioner's Office 320 West 2nd Street, Suite 302 Duluth, MN 55802 218-726-2606

Pike Lake Area Office 5713 Old Miller Trunk Hwy Duluth, MN 55803 218-625-3700 Virginia Area Office 7820 Highway 135 Virginia, MN 55792 218-742-9898

NOTICE OF ST. LOUIS COUNTY SEALED BID PUBLIC TIMBER AUCTION

Notice is hereby given that the St. Louis County Auditor shall sell to the highest bidder the designated timber located on the following described parcels of land forfeited to the state for the nonpayment of taxes which have been classified and appraised as provided by Minnesota Statutes 282.04, Subd. 1(1982) subject, in part, to the following conditions:

- To be eligible to bid at a St. Louis County Timber auction, a Responsible Operator Application Form must be on file at the St. Louis County Land and Minerals Department, 320 West 2nd Street, Suite 302, Duluth, MN 55802, at least 2 (two) working days prior to the auction. An application can be obtained at any Land and Minerals Department Office.
- 2. The timber will be sold to the highest bidder but for not less than the total appraised **Tract Value**. A <u>bid value per unit</u> must be indicated for each species listed. This bid value will be applied to each specie. Bid value per unit must meet or exceed the appraised bid value per unit. St. Louis County reserves the right to accept or reject any or all bids.
- 3. All bid forms must be received in the Land Commissioner's Office by **4:30 P.M.** on February16th. All bids must be on the official bid form.
- 4. A \$300 bid bond, i.e. personal check, payable to the **St. Louis County Auditor** is required and must be included with the bid form. One bid bond will cover all tract bids and will be returned if the bids are not the successful bidder. For a successful bidder, the bid bond will be applied to the down payment on the first tract awarded.
- 5. Successful bidders will have **10 business days** to submit a check, payable to the County Auditor, for **15%** of the appraised tract value for each tract awarded. Failure to make any or all of these down payments on time will result in the forfeiture of the bid bond. Successful bidders will be notified by mail.
- 6. Should the successful bidder not submit the down payment on time, the sale may be awarded to the next highest bidder. In the case of tie bids, the successful bidder will be decided by the toss of a coin by the Auditor.
- 7. St. Louis County has developed an Environmental Management System to assist it in meeting the Sustainable Forestry Initiative (SFI) standard and is certified to this standard.
- 8. Many of the tracts have special requirements. The St. Louis County Land and Minerals Department offers sales of various sizes, species and products to meet the needs of a wide variety of purchasers. There are some sales offered on this auction that allow the purchaser to decide if they want to purchase the sale as offered, either all species scaled or a mix of scaled and SOAV species, or choose to have all the species sold as SOAV. These are identified with the following sentence in the comments of each tract: "The purchaser has the option to purchase this sale as advertised or to purchase all species as Sold On Appraised Volume (SOAV)". If there is any conflict between the Timber Sale Package and this advertisement, the Timber Sale Package is the controlling document. The Timber Sale Package contains maps, volume and values, contract information and harvest provisions, and is available at the applicable AREA OFFICE listed below or on the county website: STLOUISCOUNTYMN.GOV.

Pike Lake Area Mark Pannkuk, Area Land Manager 5713 Old Miller Trunk Highway Duluth, MN 55811

218-625-3700

Virginia Area
Dave Skurla, Area Land Manager
7820 Highway 135
Virginia, MN 55792

218-742-9898

Sale will be held at:

St. Louis County Land and Minerals Department Land Commissioner's Office 320 West 2nd Street, Suite 302 Duluth, MN 55802

9:30 A.M.—February 17, 2022

St. Louis County Land and Minerals Department does not accept cash payments.

Payment must be made by Check or Money Order.

Please Note:

Successful bidders of sales with the option of choosing Sold On Appraised Volume (SOAV) will have ten (10) business days to choose the option for the sale(s). A \$300 bid bond, i.e. personal check, payable to the St. Louis County Auditor is required and must be paid the day of the auction. One bid bond will cover all purchased tracts that have an SOAV option.

Successful bidders using a Letter of Credit to secure the purchase of a sale will have ten (10) business days to provide the Letter of Credit to the Land and Minerals Department. A \$300 bid bond, i.e. personal check, payable to the St. Louis County Auditor is required and must be paid the day of the auction. One bid bond will cover all purchased tracts that will be secured by Letter of Credit.

Timber Sale Operators must have the following minimum training for at least the owner of the firm and the foreman who will supervise the logging on St. Louis County Lands:

- Master Logging Certification; or
- Minnesota Logger Education (MLEP) Member in Good Standing; or SFI Training FISTA member; or
- Training equivalent to the Minnesota SFI Implementation Committee Training Standard for a trained Professional Logger.

All field employees must have training in best management practices.

Published as follows is the list of timber to be offered at sealed bid public auction sale as announced and advertised in the official newspaper within this county.



Sale Administrator: Casey Anderson

Twp. 64N Rge. 17W Sec. 24

St. Louis County February 17, 2022 Timber Auction



Tract #: 1 Virginia Area C19220001 Total Acres: 45.2

Blocks: 1

C22-641724

Total Appraised: \$2,185.00

Down Payment Required: \$327.75

Expires: 4/15/2025 48° 0.951' N 92° 26.786' W

Species	Sticks	Dia.	Cords/ac
Pine-Norway	3.8	9.4	24.9
Pine-Jack	3.4	7.7	4.1
Aspen	3.3	7.7	3.3
Pine-White	3.1	9.1	2.8
Balsam Fir	2.9	6.6	1.3
Birch	1.7	5.5	0.3

Comments:

All species will be scaled.

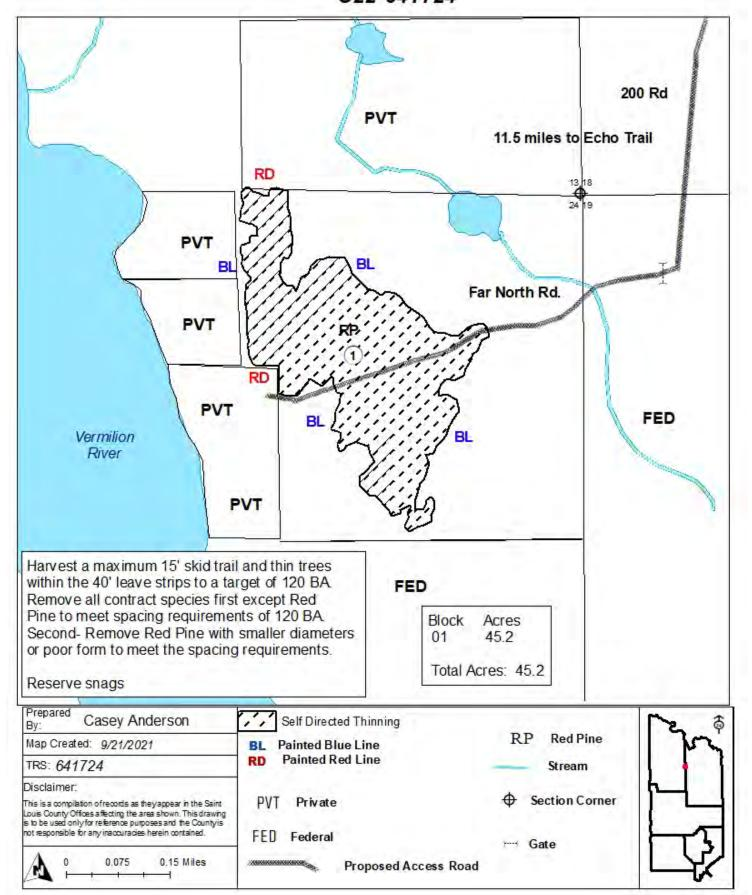
Access:

Purchaser will be required to secure a Road Use Permit from the USFS LaCroix Ranger District. USFS gate restricts access to the sale, contact Sale Administrator for access through the gate.

Block	Operational Periods
1	Frozen ground or Dry soil after July 1st

SOAV	Product	No Bid	Total Volume	A	Appraised Value		Total Value
Total	For All Blocks						
	Aspen pulpwood		10 Cords	@	\$5.00	=	\$50.00
	Balsam Fir pulpwood		10 Cords	@	\$5.00	=	\$50.00
	Birch pulpwood		1 Cords	@	\$5.00	=	\$5.00
	Red Maple pulpwood		1 Cords	@	\$5.00	=	\$5.00
	Jack Pine pulpwood		15 Cords	@	\$5.00	=	\$75.00
	Norway Pine pulp & bolts		394 Cords	@	\$5.00	=	\$1,970.00
	White Pine pulpwood		5 Cords	@	\$5.00	=	\$25.00
	White Spruce pulpwood		1 Cords	@	\$5.00	=	\$5.00
			Total Appraised Value:				\$2,185.00

St. Louis County C22-641724









Tract #: 2 Virginia Area C19220002 **Total Acres: 61.8**

Blocks: 2

Maple-Red

C22-641904

Total Appraised: \$1,980.00 **Down Payment Required:** \$297.00

> **Expires:** 4/15/2025

> > 0.3

Sale Administrator: Casey Anderson

Twp. 64N Rge. 19W Sec. 4

48° 3.034' N 92° 47.239' W

Species	Sticks	Dia.	Cords/ac
Pine-Norway	3.4	10.3	8.2
Oak-Red	2.7	10.5	1.7
Pine-White	2.8	10.3	0.6
Spruce-White	3.1	9.2	0.6
Balsam Fir	2.1	7.2	0.4

7.6

Comments:

All species will be scaled.

Operational Periods:

Block #1 operation period is from August 1 to March 10.

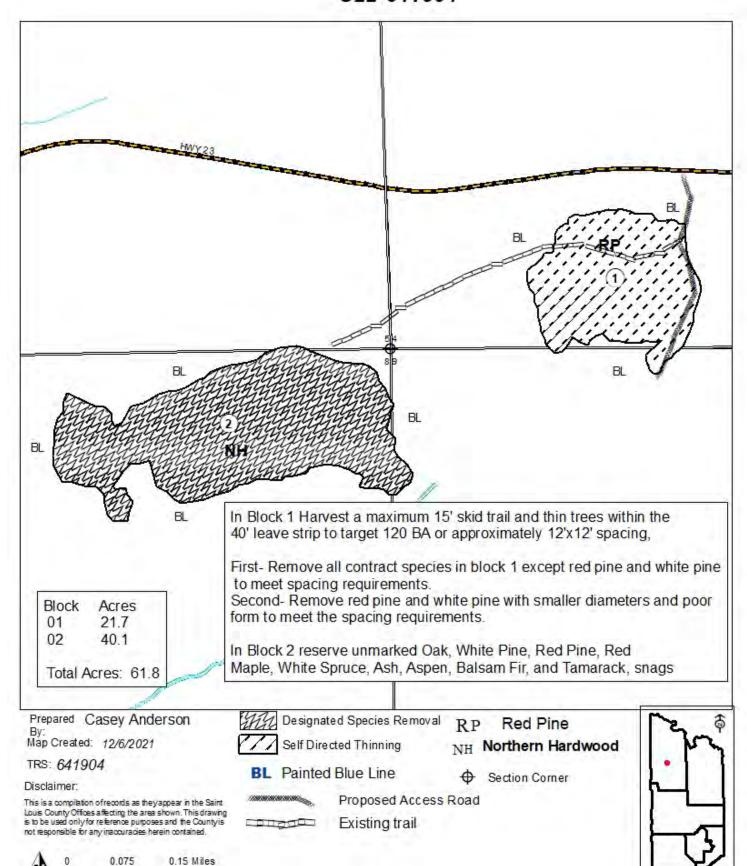
2.1

Block	Operational Periods
2	Frozen ground or Dry soil after July 1st

SOAV	Product	No Bid	Total Volume	Α	Appraised Value		Total Value
Total	For All Blocks						
	Aspen pulpwood		5 Cords	@	\$5.00	=	\$25.00
	Balsam Fir pulpwood		5 Cords	@	\$5.00	=	\$25.00
	Birch pulpwood		12 Cords	@	\$5.00	=	\$60.00
	Red Maple pulpwood		15 Cords	@	\$5.00	=	\$75.00
	Red Oak pulpwood		101 Cords	@	\$5.00	=	\$505.00
	Jack Pine pulpwood		5 Cords	@	\$5.00	=	\$25.00
	Norway Pine pulpwood		220 Cords	@	\$5.00	=	\$1,100.00
	White Pine pulpwood		18 Cords	@	\$5.00	=	\$90.00
	White Spruce pulpwood		15 Cords	@	\$5.00	=	\$75.00
			1	otal	Appraised	Value:	\$1,980.00

Volume Per Block	Block 1	Block 2
Aspen pulpwood	5	
Balsam Fir pulpwood	5	
Birch pulpwood	3	9
Red Maple pulpwood	3	12
Red Oak pulpwood	4	97
Jack Pine pulpwood		5
Norway Pine pulpwood	220	
White Pine pulpwood	15	3
White Spruce pulpwood	15	

St. Louis County C22-641904





4/15/2025



Tract #: 3 Virginia Area C19220003 C22-652010

Total Appraised: \$1,895.00

Down Payment Required: \$284.25

400 = 4041 N. 400 = 2 = 2001 N.

Sale Administrator: Brandon Pierzina

Total Acres: 102.5

es: 102.5 Expires:

48° 7.621' N 92° 53.599' W

Twp. 65N Rge. 20W Sec. 10

Blocks: 2

Species	Sticks	Dia.	Cords/ac
Aspen	4.7	13.9	5.7
Pine-Jack	4.5	13.2	2.8
Maple-Red	2.2	7.9	2.8
Birch	2.8	8.6	1.9
Ash	3.7	10.8	1.9
Balsam Fir	2.1	6.6	1.4

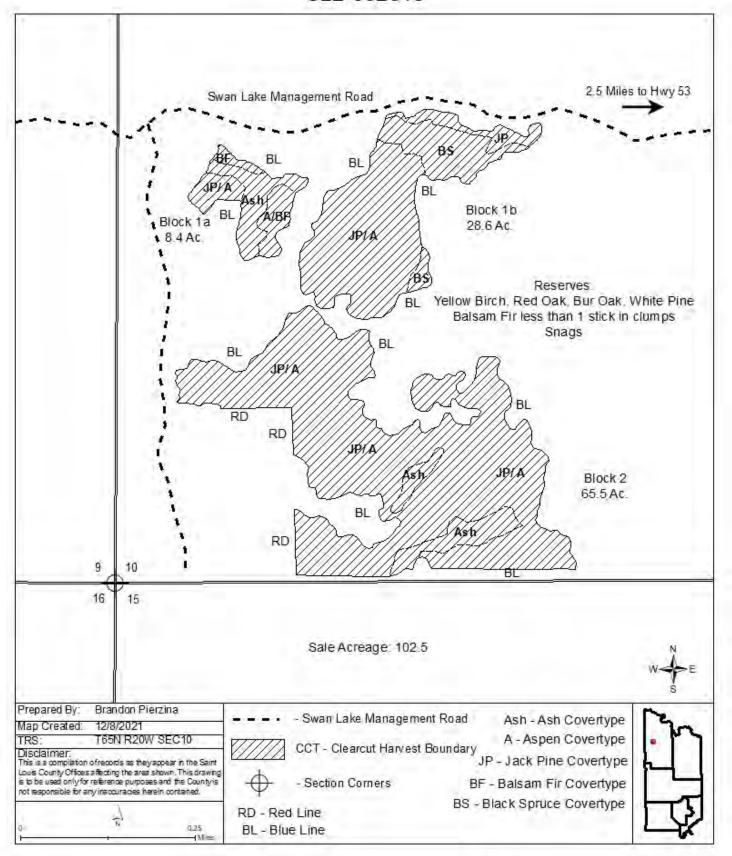
Comments:

- -The purchaser has the option to purchase this sale as advertised or as Sold On Appraised Volume (SOAV).
- -Harvesting the residual tops or whole tree chipping/grinding will not be allowed if the sale is purchased as a scaled option.
- -This sale is being re-offered with a reduced price.
- -Undefined portions of the harvest area on the sale map are dry soil operable- meaning harvesting around wetland inclusions, lowland drainages and unstable soils, along with road construction through ash and spruce wetlands will be needed to achieve this. Contact Sale Administrator for more details.

Block		Operational Periods						
1, 2		Frozen ground or Dry s	soil after July 1st					
SOAV	Product	No Bid Total Volume Appraised Value				Total Value		
Total F	or All Blocks							
	Ash pulpwo	ood		185 Cords	@	\$1.00	=	\$185.00
	Aspen pulp	owood		590 Cords	@	\$1.00	=	\$590.00
	Balsam Fir	pulpwood		138 Cords	@	\$1.00	=	\$138.00
	Basswood	pulpwood		2 Cords	@	\$1.00	=	\$2.00
	Birch pulpv	wood		191 Cords	@	\$1.00	=	\$191.00
	Red Maple	pulpwood		282 Cords	@	\$1.00	=	\$282.00
	Jack Pine p	ulpwood		297 Cords	@	\$1.00	=	\$297.00
	Norway Pir	ne pulpwood		25 Cords	@	\$1.00	=	\$25.00
	Black Sprud	ce pulpwood		116 Cords	@	\$1.00	=	\$116.00
	White Spru	ice pulpwood		67 Cords	@	\$1.00	=	\$67.00
	Tamarack p	oulpwood		2 Cords	@	\$1.00	=	\$2.00
				1	otal	Appraised	l Value:	\$1,895.00

Volume Per Block	Block 1	Block 2
Ash pulpwood	41	144
Aspen pulpwood	201	389
Balsam Fir pulpwood	37	101
Basswood pulpwood		2
Birch pulpwood	50	141
Red Maple pulpwood	79	203
Jack Pine pulpwood	150	147
Norway Pine pulpwood	6	19
Black Spruce pulpwood	103	13
White Spruce pulpwood	9	58
Tamarack pulpwood	2	

St. Louis County C22-652010









Tract #: 4 Virginia Area C19220004 Total Acres: 49.7

Blocks: 1

C22-661819

Total Appraised: \$29,487.37

Down Payment Required: \$4,423.11

Expires: 4/15/2025

Sale Administrator: Christopher Lintula

Twp. 66N Rge. 18W Sec. 7, 19

48° 11.594' N 92° 42.382' W

Species	Sticks	Dia.	Cords/ac
Aspen	5.2	11.0	28.9
Balsam Fir	3.1	8.8	1.5
Spruce-White	4.9	13.0	0.5
Birch	3.4	9.5	0.3
Balm Of Gilead	4.2	9.5	0.3

Comments:

The purchaser has the option to purchase this sale as advertised or to purchase all species as Sold On Appraised Volume (SOAV).

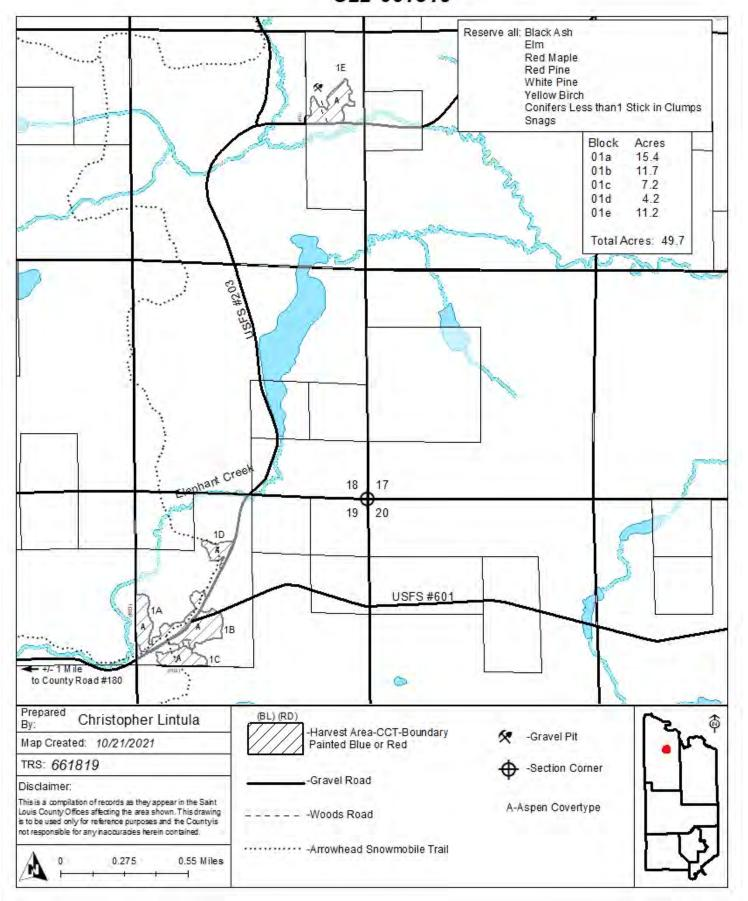
Harvesting the residual tops or whole tree skidding will not be allowed if the sale is purchased as a scaled option.

Access:

The purchaser will be required to secure a Road Use Permit from the LaCroix Ranger District in Cook, MN. The Road Use Permit will involve road toll fees or a maintenance agreement.

Block		Operational Periods						
1		Frozen ground						
SOAV	Product		No Bid	Total Volume	A	Appraised V	alue	Total Value
Total	For All Blocks	3						
	Aspen pulp	owood		1443 Cords	@	\$19.44	=	\$28,051.92
	Balm Of Gi	lead pulpwood		15 Cords	@	\$19.44	=	\$291.60
	Balsam Fir	pulpwood		75 Cords	@	\$9.29	=	\$696.75
	Birch pulpy	wood		15 Cords	@	\$5.54	=	\$83.10
	White Spru	ice pulp & bolts		28 Cords	@	\$13.00	=	\$364.00
				1	Γotal	Appraised	Value	\$29,487,37

St. Louis County C22-661819









Tract #: 5 Virginia Area C19220005 Total Acres: 85.6 Blocks: 2 C22-662034

Total Appraised: \$53,064.94

Down Payment Required: \$7,959.74

Expires: 4/15/2025

Sale Administrator: Shontel Adam

Twp. 66N Rge. 20W Sec. 34, 35

48° 9.364' N 92° 52.834' W

Species	Sticks	Dia.	Cords/ac
Aspen	5.8	11.6	20.1
Balsam Fir	3.6	7.9	6.0
Pine-Jack	6.0	11.7	4.8
Spruce-White	6.5	15.1	2.1
Pine-Norway	6.6	18.7	1.2
Spruce-Black	4.7	8.9	0.7

Comments:

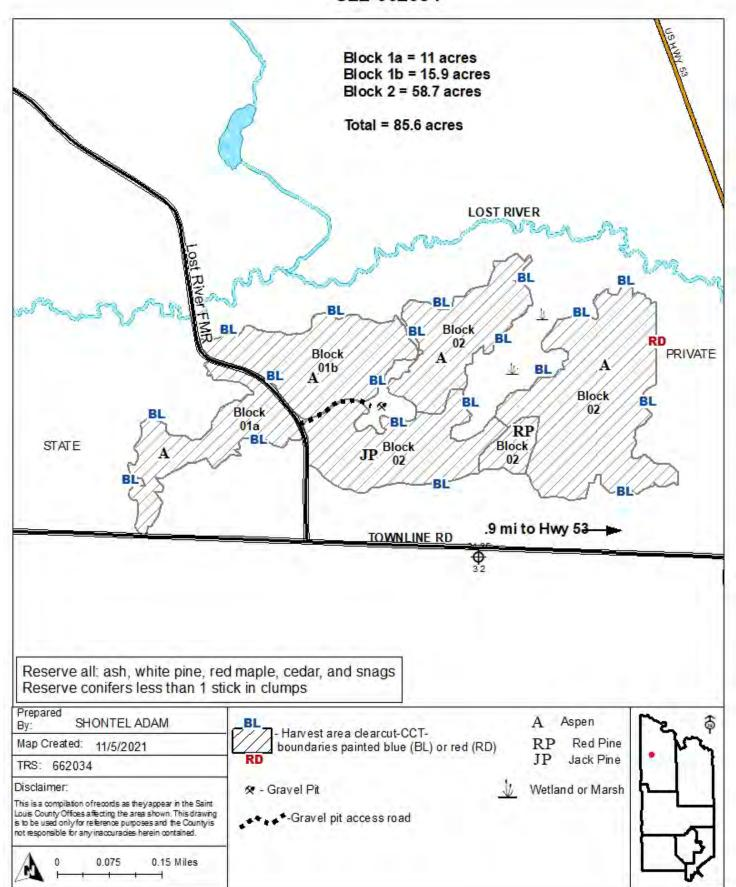
The purchaser has the option to purchase this sale as advertised or to purchase all species as Sold On Appraised Volume (SOAV). Harvesting the residual tops or whole tree chipping/grinding will not be allowed if the sale is purchased as a scaled option.

Block	Operational Periods
1 & 2	Frozen ground or Dry soil after July 1st

SOAV	Product	No Bid	Total Volume	A	ppraised V	'alue	Total Value
Total	For All Blocks						
	Aspen pulpwood		1759 Cords	@	\$19.44	=	\$34,194.96
	Balm Of Gilead pulpwood		16 Cords	@	\$19.44	=	\$311.04
	Balsam Fir pulpwood		527 Cords	@	\$9.29	=	\$4,895.83
	Birch pulpwood		57 Cords	@	\$5.54	=	\$315.78
	Jack Pine pulp & bolts		378 Cords	@	\$18.13	=	\$6,853.14
	Norway Pine pulp & bolts		95 Cords	@	\$32.91	=	\$3,126.45
	Black Spruce pulpwood		64 Cords	@	\$13.69	=	\$876.16
	White Spruce pulp & bolts		182 Cords	@	\$13.69	=	\$2,491.58
			Total Appraised Value:				\$53,064.94

Volume Per Block	Block 1	Block 2
Aspen pulpwood	861	898
Balm Of Gilead pulpwood	11	5
Balsam Fir pulpwood	148	379
Birch pulpwood	12	45
Jack Pine pulp & bolts	32	346
Norway Pine pulp & bolts		95
Black Spruce pulpwood	3	61
White Spruce pulp & bolts	32	150

St. Louis County C22-662034









Tract #: 6 Virginia Area C19220006 Total Acres: 36.3

Blocks: 1

Total Appraised: \$9,560.79

Down Payment Required: \$1,434.12

Expires: 4/15/2025

Twp. 60N Rge. 15W Sec. 2, 11 and Twp. 61N Rge. 15W

Sec. 35

47° 42.419' N 92° 12.745' W

Sale Administrator: Tom Salzer

Species	Sticks	Dia.	Cords/ac
Aspen	5.2	13.3	13.5
Balsam Fir	2.4	7.9	0.9
Spruce-Black	3.2	8.8	0.8
Spruce-White	5.4	14.7	0.7
Maple-Red	2.5	8.5	0.4
Pine-Jack	4.0	14.0	0.2

E22-601502

Comments:

The purchaser has the option to purchase this sale as advertised or to purchase all species as Sold On Appraised Volume (SOAV).

Harvesting the residual tops or whole tree chipping/grinding will not be allowed if the sale is purchased as a scaled option.

Access:

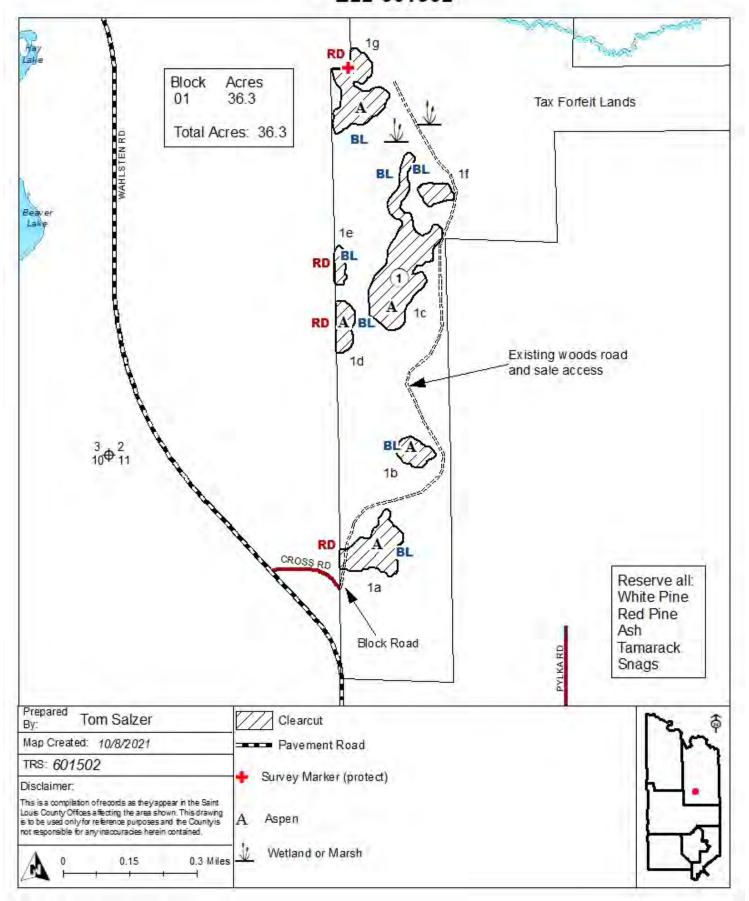
Block

Access road to the sale area must be blocked to satisfaction of the Seller.

Operational Periods

J.00.1		operational relicus						
1		Frozen ground						
SOAV	Product		No Bid	Total Volume	A	Appraised V	alue	Total Value
Total	For All Blocks	5						
	Aspen pulp	owood		474 Cords	@	\$17.67	=	\$8,375.58
	Balm Of Gi	ilead pulpwood		2 Cords	@	\$16.98	=	\$33.96
	Balsam Fir	pulpwood		35 Cords	@	\$8.26	=	\$289.10
	Birch pulp	wood		10 Cords	@	\$5.04	=	\$50.40
	Red Maple	pulpwood		17 Cords	@	\$2.97	=	\$50.49
	Jack Pine p	oulpwood		4 Cords	@	\$16.48	=	\$65.92
	Black Spru	ce pulpwood		30 Cords	@	\$13.93	=	\$417.90
	White Spru	ice pulpwood		24 Cords	@	\$11.56	=	\$277.44
				7	Tot al	Appraised	Value:	\$9,560.79

St. Louis County E22-601502







Tract #: 7 Virginia Area C19220007 E22-601609

Total Appraised:

Down Payment Required:

15.3

0.1

\$60,805.40 \$9,120.81 Twp. 60N Rge. 16W Sec. 3, 4, 9 and Twp. 61N Rge. 16W

Sec. 34 47° 42.394' N 92° <u>22.399' W</u>

Sale Administrator: James Simons

Total Acres: 175.1

Blocks: 4

Expires: 4/15/2025

Species Sticks Dia. Cords/ac Aspen 4.1 7.9 18.9 2.8 7.7 Balsam Fir 0.6 Maple-Red 2.3 7.8 0.3 Birch 3.8 9.5 0.2 Ash 4.4 9.9 0.2

Comments:

-The purchaser has the option to purchase this sale as advertised, or to purchase all species as Sold On Appraised Volume (SOAV), except white pine must be scaled.

-Harvesting the residual tops or whole tree chipping/grinding will not be allowed if the sale is purchased as a scaled option.

Pine-White Access:

North Pike (Dahl) Forest Management Road

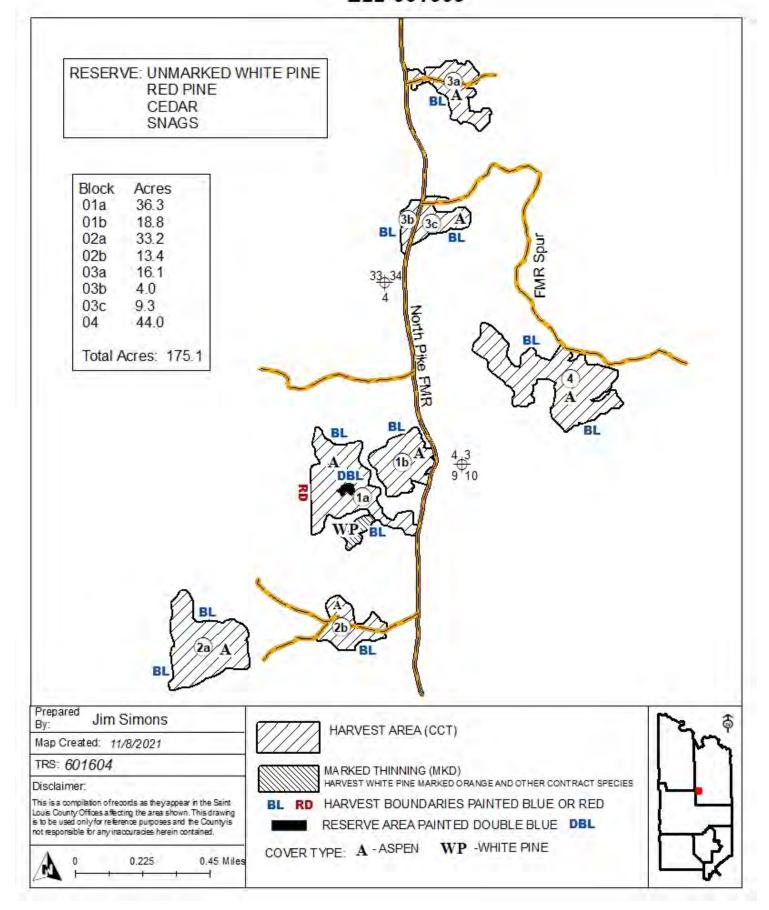
5.3

Block	Operational Periods
All	Frozen ground

SOAV	Product	No Bid	Total Volume	A	ppraised V	alue	Total Value
Total	For All Blocks						
	Ash pulpwood		26 Cords	@	\$3.00	=	\$78.00
	Aspen pulpwood		3321 Cords	@	\$17.67	=	\$58,682.07
	Balsam Fir pulpwood		108 Cords	@	\$8.26	=	\$892.08
	Birch pulpwood		41 Cords	@	\$5.04	=	\$206.64
	Red Maple pulpwood		53 Cords	@	\$2.97	=	\$157.41
	Jack Pine pulpwood		9 Cords	@	\$16.48	=	\$148.32
	White Pine pulp & bolts		13 Cords	@	\$21.63	=	\$281.19
	Black Spruce pulpwood		3 Cords	@	\$13.93	=	\$41.79
	White Spruce pulpwood		22 Cords	@	\$14.45	=	\$317.90
			1	otal	Appraised	Value:	\$60,805.40

Volume Per Block	Block 1	Block 2	Block 3	Block 4
Ash pulpwood	7		11	8
Aspen pulpwood	832	1076	591	822
Balsam Fir pulpwood	20	16	13	59
Birch pulpwood	22	3	2	14
Red Maple pulpwood	47	1		5
Jack Pine pulpwood	2			7
White Pine pulp & bolts	13			
Black Spruce pulpwood	3			
White Spruce pulpwood		5		17

St. Louis County E22-601609









Sale Administrator: Robert Cozzo

Twp. 61N Rge. 16W Sec. 18, 19

Tract #: 8 Virginia Area C19220008 Total Acres: 96.1 Blocks: 2 E22-611618

Total Appraised: \$26,452.35

Down Payment Required: \$3,967.85

Expires: 4/15/2025 47° 45.557' N 92° 25.450' W

Comments:

Species	Sticks	Dia.	Cords/ac
Aspen	4.5	7.6	13.4
Birch	4.2	6.5	2.6
Maple-Red	2.7	4.7	0.8
Spruce-White	6.8	10.7	0.8
Spruce-Black	4.1	6.4	0.6
Balsam Fir	2.4	4.1	0.4

The purchaser has the option to purchase this sale as advertised or to purchase all species as Sold On Appraised Volume (SOAV).

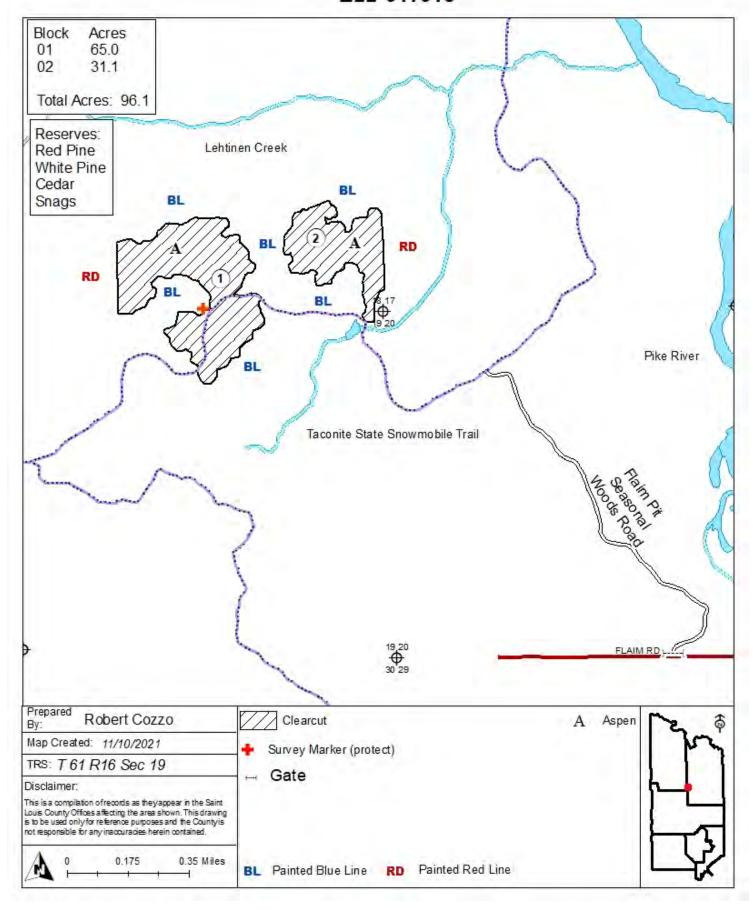
Harvesting the residual tops or whole tree chipping/grinding will not be allowed if the sale is purchased as a scaled option.

Block	Operational Periods
1, 2	Frozen ground or Dry soil after July 1st

SOAV	Product	No Bid	Total Volume	A	ppraised V	'alue	Total Value	
Total	For All Blocks						_	
	Ash pulpwood		5 Cords	@	\$3.00	=	\$15.00	
	Aspen pulpwood		1312 Cords	@	\$17.67	=	\$23,183.04	
	Balsam Fir pulpwood		37 Cords	@	\$8.26	=	\$305.62	
	Birch pulpwood		240 Cords	@	\$5.04	=	\$1,209.60	
	Red Maple pulpwood		70 Cords	@	\$2.97	=	\$207.90	
	Black Spruce pulpwood		51 Cords	@	\$13.93	=	\$710.43	
	White Spruce pulpwood		71 Cords	@	\$11.56	=	\$820.76	
		Total Appraised Value:						

Volume Per Block	Block 1	Block 2
Ash pulpwood	5	
Aspen pulpwood	856	456
Balsam Fir pulpwood	28	9
Birch pulpwood	176	64
Red Maple pulpwood	55	15
Black Spruce pulpwood	38	13
White Spruce pulpwood	25	46

St. Louis County E22-611618









\$16,487.06

Tract #: 9 Virginia Area C19220009 Total Acres: 62.2

Blocks: 3

E22-631436

Total Appraised: \$16,487.06

Down Payment Required: \$2,473.06

Expires: 4/15/2025

Sale Administrator: James Simons

Twp. 62N Rge. 13W Sec. 6 and Twp. 63N Rge. 13W Sec. 31, 32 and Twp. 63N Rge. 14W Sec. 36

47° 53.346' N 92° 2.529' W

Species	Sticks	Dia.	Cords/ac
Aspen	4.1	9.2	13.3
Birch	3.5	8.6	0.6
Balsam Fir	2.5	7.2	0.4
Maple-Red	2.5	7.5	0.3
Spruce-White	4.5	10.6	0.2
Spruce-Black	4.0	8.0	0.0

Comments:

The purchaser has the option to purchase this sale as advertised or as Sold On Appraised Volume (SOAV).

Harvesting the residual tops or whole tree chipping/ grinding will not be allowed if the sale is purchased as a scaled option.

Total Appraised Value:

Access:

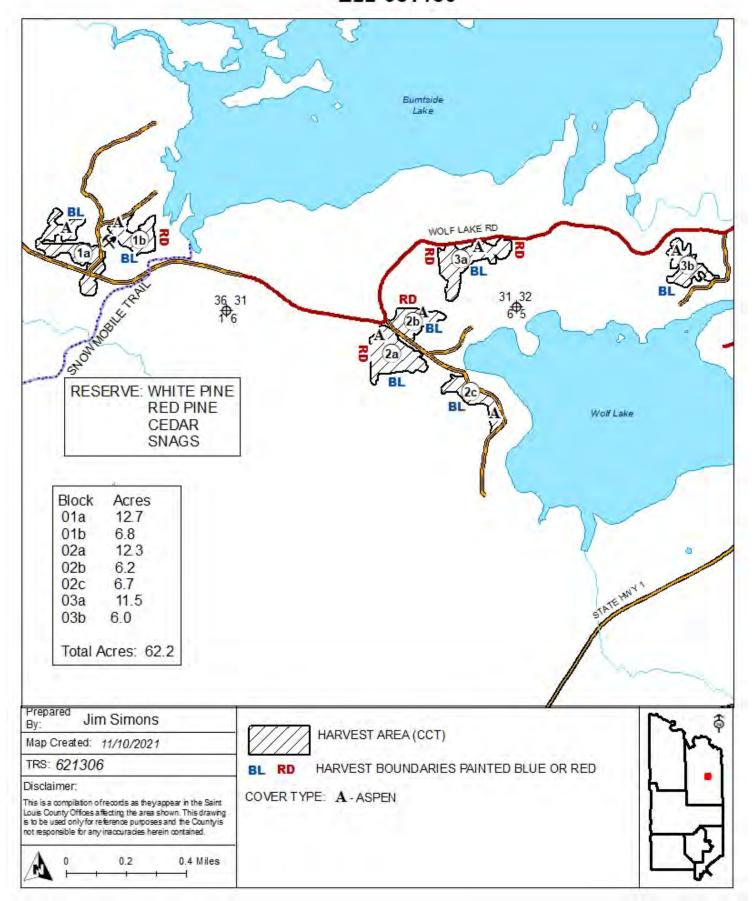
#404 Wolf Lake Road

Culvert installation may be needed and culverts will be supplied upon request.

Block		Operational Period	ds					
All		Frozen ground or D	ry soil after July 1st					
SOAV	Product		No Bid	Total Volume	ļ	Appraised \	/alue	Total Value
Total I	For All Blocks	5						
	Aspen pulp	owood		896 Cords	@	\$17.67	=	\$15,832.32
	Balsam Fir	pulpwood		27 Cords	@	\$8.26	=	\$223.02
	Birch pulp	wood		42 Cords	@	\$5.04	=	\$211.68
	Red Maple	pulpwood		18 Cords	@	\$2.97	=	\$53.46
	Black Spru	ce pulpwood		2 Cords	@	\$13.93	=	\$27.86
	White Spru	ice pulpwood		12 Cords	@	\$11.56	=	\$138.72

Volume Per Block	Block 1	Block 2	Block 3
Aspen pulpwood	265	472	159
Balsam Fir pulpwood		14	13
Birch pulpwood	6	29	7
Red Maple pulpwood	3	5	10
Black Spruce pulpwood			2
White Spruce pulpwood	3	9	

St. Louis County E22-631436







Sale Administrator: Brandon Pierzina

Twp. 57N Rge. 13W Sec. 11, 12, 14

Tract #: 10 Virginia Area C19220010 Total Acres: 126.8

Blocks: 3

V22-571314

Total Appraised: \$13,350.66

Down Payment Required: \$2,002.60

Expires: 4/15/2025 47° 25.864' N 91° 56.772' W

Comments:

Species	Sticks	Dia.	Cords/ac
Birch	4.3	12.3	10.2
Aspen	4.6	12.3	2.9
Maple-Red	3.2	10.0	2.5
Balsam Fir	3.1	8.4	1.9
Spruce-Black	3.3	8.6	0.3
Tamarack	4.8	12.4	0.2

The purchaser has the option to purchase this sale as advertised or as Sold On Appraised Volume (SOAV).

Harvesting the residual tops or whole tree chipping/ grinding will not be allowed if the sale is purchased as a scaled option.

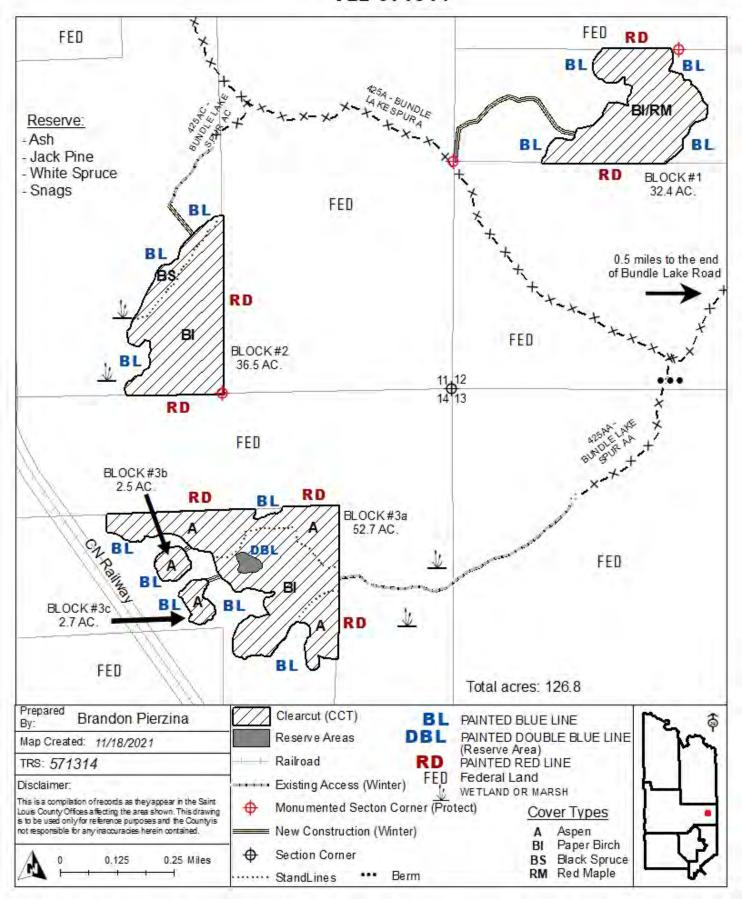
Access:

Access for this timber sale will require a road use permit from the US Forest Service. Once timber sale is completed, a berm will need to be put in place at the intersection of 452A and 425AA.

Block		Operational Periods						
1, 2, 3		Frozen ground						
SOAV	Product		No Bid	Total Volume	A	ppraised V	alue	Total Value
Total	For All Blocks	.						
	Aspen pulp	owood		342 Cords	@	\$14.14	=	\$4,835.88
	Balsam Fir	pulpwood		248 Cords	@	\$8.26	=	\$2,048.48
	Birch pulp	wood		1253 Cords	@	\$4.03	=	\$5,049.59
	Red Maple	pulpwood		344 Cords	@	\$2.37	=	\$815.28
	Black Spru	ce pulpwood		38 Cords	@	\$13.93	=	\$529.34
	Tamarack	pulpwood		27 Cords	@	\$2.67	=	\$72.09
					Γotal	Appraised	Value:	\$13,350.66

Volume Per Block	Block 1	Block 2	Block 3
Aspen pulpwood	16	22	304
Balsam Fir pulpwood	96	67	85
Birch pulpwood	242	378	633
Red Maple pulpwood	164	42	138
Black Spruce pulpwood		18	20
Tamarack pulpwood		17	10

St. Louis County V22-571314







Tract #: 11 Virginia Area C19220011 **Total Acres: 65.1**

Blocks: 3

V22-581319 Total Appraised: \$32,402.06 **Down Payment Required:** \$4,860.31

Twp. 58N Rge. 13W Sec. 19, 20

Sale Administrator: John Muhich

47° 29.690' N 92° 1.913' W

Species	Sticks	Dia.	Cords/ac
Aspen	6.8	14.0	12.5
Pine-Norway	7.2	18.5	4.7
Birch	4.5	10.7	3.0
Maple-Red	3.2	8.5	1.9
Balsam Fir	2.9	9.2	0.9
Pine-White	4.9	12.8	0.4

Comments:

The purchaser has the option to purchase this sale as advertised or to purchase all species as Sold On Appraised Volume (SOAV) except for White and Red Pine.

Harvesting the residual tops or whole tree chipping/grinding will not be allowed if the sale is purchased as a scaled option.

Access:

Existing driveway is in place off Skibo Road. All roads and trails planned for use are on county ownership.

Expires: 4/15/2025

Operational Periods:

Block 2: Dry soil after August 1st or during frozen ground conditions, as per harvest provisions. August 1st date was chosen to prevent bark beetle damage on Red and White Pines.

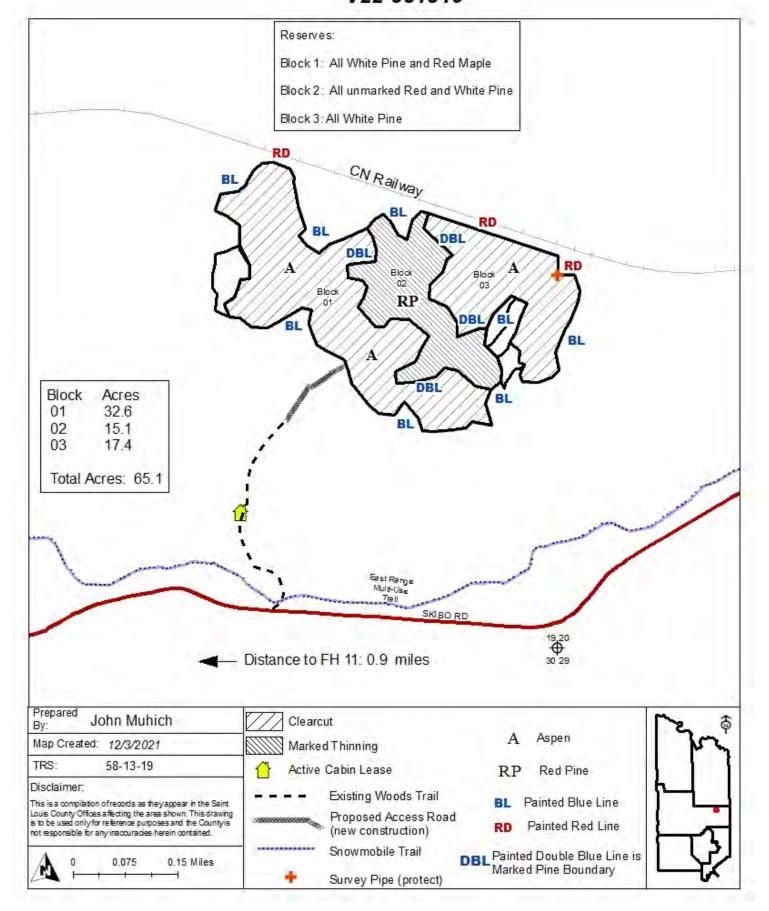
Blocks 1 and 3 is dry soil operation after July 1st or during frozen ground conditions.

Block	Operational Periods
1 and 3	Frozen ground or Dry soil after July 1st

SOAV	Product	No Bid	Total Volume	A	ppraised V	alue	Total Value
Total	For All Blocks						
	Aspen pulp & bolts		824 Cords	@	\$21.21	=	\$17,477.04
	Balsam Fir pulpwood		60 Cords	@	\$10.32	=	\$619.20
	Birch pulp & bolts		198 Cords	@	\$6.05	=	\$1,197.90
	Red Maple pulpwood		68 Cords	@	\$3.56	=	\$242.08
	Jack Pine pulp & bolts		7 Cords	@	\$19.78	=	\$138.46
	Norway Pine pulp & bolts		321 Cords	@	\$35.90	=	\$11,523.90
	White Pine pulp & bolts		33 Cords	@	\$25.96	=	\$856.68
	White Spruce pulp & bolts		24 Cords	@	\$14.45	=	\$346.80
			Т	otal	Appraised	Value:	\$32,402.06

Volume Per Block	Block 1	Block 2	Block 3
Aspen pulp & bolts	402	84	338
Balsam Fir pulpwood	52	4	4
Birch pulp & bolts	110	35	53
Red Maple pulpwood		20	48
Jack Pine pulp & bolts	5	2	
Norway Pine pulp & bolts	148	64	109
White Pine pulp & bolts		33	
White Spruce pulp & bolts	14	3	7

St. Louis County V22-581319





Sale Administrator: Karl Rudstrom

Twp. 58N Rge. 15W Sec. 22

St. Louis County February 17, 2022 Timber Auction



Tract #: 12 Virginia Area C19220012 Total Acres: 32.7

Blocks: 1

V22-581522

Total Appraised: \$15,006.42

Down Payment Required: \$2,250.96

Expires: 4/15/2025 47° 29.836' N 92° 13.569' W

Species	Sticks	Dia.	Cords/ac
Aspen	5.7	11.9	21.7
Spruce-White	4.9	11.8	1.4
Birch	3.4	8.4	1.1
Balsam Fir	2.8	8.2	0.6
Pine-Jack	5.2	8.0	0.4
Maple-Red	2.0	7.0	0.0

Comments:

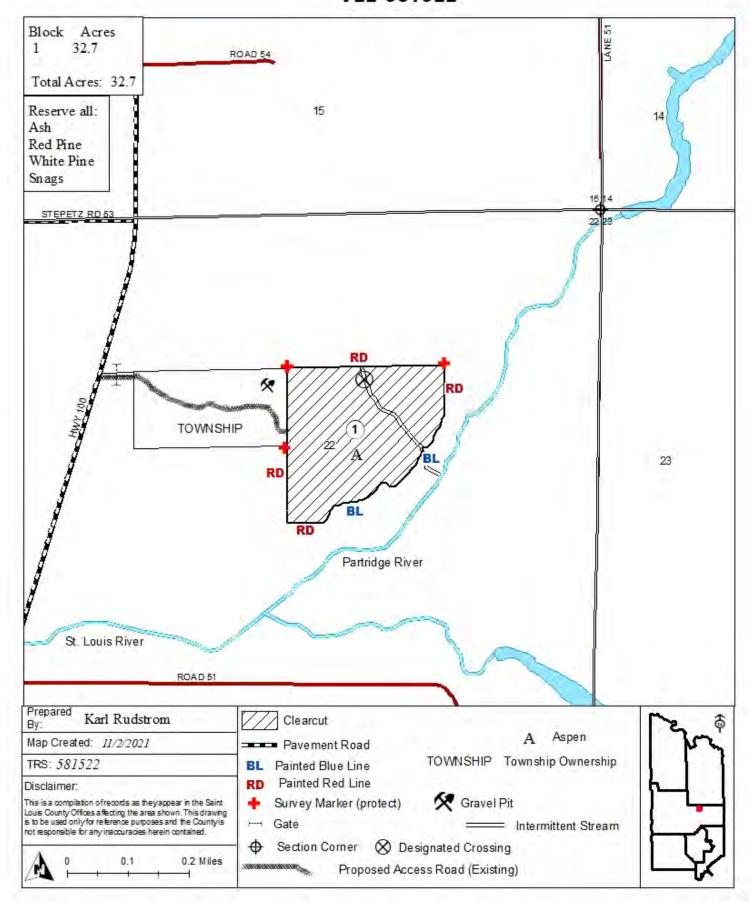
- -The purchaser has the option to purchase this sale as advertised or as Sold On Appraised Volume (SOAV).
- -Harvesting the residual tops or whole tree chipping/grinding will not be allowed if the sale is purchased as a scaled option.
- -A minimum of \$1,000 of the down payment will be retained and will be held until satisfactory completion of the contract.

Access:

See Sale Administrator for gate key.

Block		Operational Periods						
1		Frozen ground						
SOAV	Product		No Bid	Total Volume	A	Appraised V	alue	Total Value
Total	For All Blocks	3						
	Aspen pulp	owood		710 Cords	@	\$19.44	=	\$13,802.40
	Balsam Fir	pulpwood		18 Cords	@	\$9.29	=	\$167.22
	Birch pulp	wood		37 Cords	@	\$5.54	=	\$204.98
	Red Maple	pulpwood		1 Cords	@	\$3.26	=	\$3.26
	Jack Pine p	oulpwood		12 Cords	@	\$18.13	=	\$217.56
	White Spru	ice pulpwood		47 Cords	@	\$13.00	=	\$611.00
				7	otal	Appraised	Value:	\$15,006.42

St. Louis County V22-581522









Tract #: 13 Virginia Area C19220013

Blocks: 4

Total Acres: 166.1

V22-602113 **Total Appraised:** \$2,370.00 **Down Payment Required:** \$355.50

Expires: 4/15/2025 Sale Administrator: Karl Rudstrom

Twp. 60N Rge. 21W Sec. 13, 14

47° 41.090' N 92° 56.723' W

Species	Sticks	Dia.	Cords/ac
Spruce-Black	3.1	7.7	3.8
Birch	3.1	8.8	2.8
Aspen	4.5	12.1	2.7
Tamarack	3.2	9.0	1.5
Spruce-White	4.4	10.9	1.4
Balm Of Gilead	4.0	10.2	1.3

Comments:

- -This sale is being re-offered with a reduced price.
- -Sale can be purchased SOAV or as a scaled option.
- -Larch Beetle Damage in Block 4a. It is recommended to harvest as soon as possible to capture live volume. There is approximately 57 cords of dead tamarack not included in the sale volume on this block. If purchaser utilizes the dead tamarack, this dead timber in 4a will be charged at the live tamarack price.

Access:

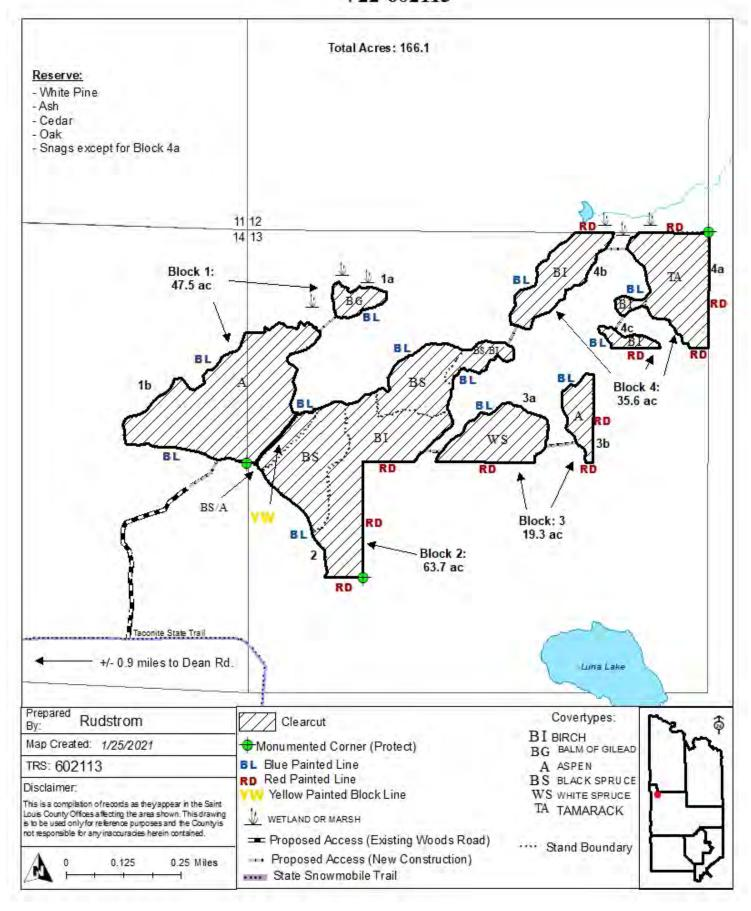
Access is off of Taconite State Snowmobile Trail.

Potential access through the State from the East of Block 4a off of Mudhole Road. This access route must be secured by purchaser.

Block		Operational Periods						
1, 2, 3, 4		Frozen ground						
SOAV	Product		No Bid	Total Volume	A	ppraised \	/alue	Total Value
Total F	or All Blocks							
	Aspen pulp	wood		446 Cords	@	\$1.00	=	\$446.00
	Balm Of Gi	lead pulpwood		197 Cords	@	\$1.00	=	\$197.00
	Balsam Fir	pulpwood		130 Cords	@	\$1.00	=	\$130.00
	Birch pulpy	vood		455 Cords	@	\$1.00	=	\$455.00
	Red Maple	pulpwood		13 Cords	@	\$1.00	=	\$13.00
	Black Sprud	ce pulpwood		579 Cords	@	\$1.00	=	\$579.00
	White Spru	ce pulpwood		231 Cords	@	\$1.00	=	\$231.00
	Tamarack p	oulpwood		319 Cords	@	\$1.00	=	\$319.00
					Total	Appraised	l Value:	\$2,370.00

Volume Per Block	Block 1	Block 2	Block 3	Block 4
Aspen pulpwood	208	147	87	4
Balm Of Gilead pulpwood	41	100	56	
Balsam Fir pulpwood	33	61	17	19
Birch pulpwood	105	191	57	102
Red Maple pulpwood		7	6	
Black Spruce pulpwood	187	279	41	72
White Spruce pulpwood	40	82	62	47
Tamarack pulpwood	18			301

St. Louis County V22-602113







Tract #: 14 Virginia Area C19220014 Total Acres: 82.6

Blocks: 3

V22-602115

Total Appraised: \$87,163.23

Down Payment Required: \$13,074.48

Expires: 4/15/2025

Sale Administrator: Karl Rudstrom
Twp. 60N Rge. 21W Sec. 15

47° 41.043' N 92° 59.247' W

Species	Sticks	Dia.	Cords/ac
Aspen	5.6	11.4	13.2
Pine-Norway	6.7	14.4	13.2
Pine-Jack	6.0	10.2	10.3
Birch	4.6	9.5	2.8
Balsam Fir	3.3	9.7	1.6
Maple-Red	3.2	8.5	1.1

Comments:

- Harvesting the residual tops or whole tree chipping/grinding will not be allowed.
- -All species must be scaled.

Access:

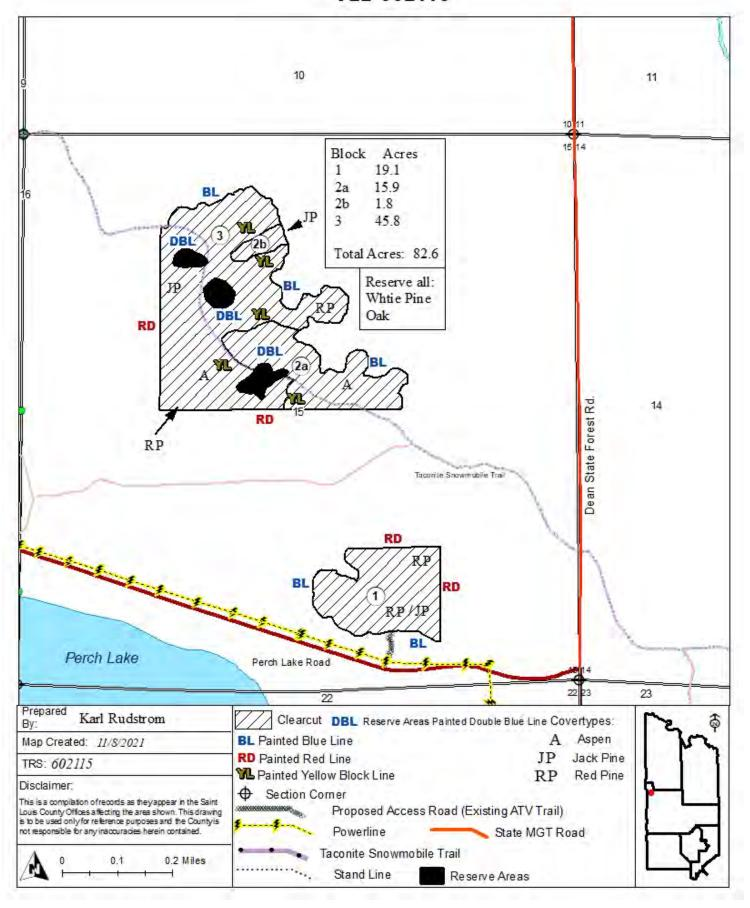
Sale access to Block 1 is through existing trail off of Perch Lake Road approximately 1.3 miles East of Hwy 5. Taconite Trail may be used for access to Blocks 2 & 3 (See Harvest Regulations).

Block	Operational Periods
1, 3	Frozen ground or Dry soil after July 1st
2	Frozen ground

SOAV	Product	No Bid	Total Volume	Α	ppraised V	alue /	Total Value
Total	For All Blocks						
	Aspen pulpwood		1147 Cords	@	\$21.21	=	\$24,327.87
	Balsam Fir pulpwood		125 Cords	@	\$10.32	=	\$1,290.00
	Birch pulpwood		227 Cords	@	\$6.05	=	\$1,373.35
	Red Maple pulpwood		95 Cords	@	\$3.56	=	\$338.20
	Jack Pine pulp & bolts		855 Cords	@	\$19.78	=	\$16,911.90
	Norway Pine pulp & bolts		1079 Cords	@	\$38.90	=	\$41,973.10
	Black Spruce pulpwood		16 Cords	@	\$17.41	=	\$278.56
	White Spruce pulpwood		45 Cords	@	\$14.45	=	\$650.25
	Tamarack pulpwood		5 Cords	@	\$4.00	=	\$20.00
			7	otal	Appraised	Value:	\$87,163.23

Volume Per Block	Block 1	Block 2	Block 3
Aspen pulpwood	2	509	636
Balsam Fir pulpwood	2	37	86
Birch pulpwood	44	14	169
Red Maple pulpwood		27	68
Jack Pine pulp & bolts	369	34	452
Norway Pine pulp & bolts	681	8	390
Black Spruce pulpwood		16	
White Spruce pulpwood			45
Tamarack pulpwood			5

St. Louis County V22-602115









Tract #: 15 Pike Lake Area C19220015 Total Acres: 96.2

Blocks: 4

B22-531314

Total Appraised: \$7,160.00

Down Payment Required: \$1,074.00

Expires: 4/15/2025

Sale Administrator: Drake Schroeder

Twp. 53N Rge. 13W Sec. 13, 14, 23

47° 4.528' N 91° 56.876' W

Species	Sticks	Dia.	Cords/ac
Maple-Sugar	3.3	11.1	15.0
Birch	4.7	12.8	6.5
Basswood	6.0	13.2	4.9
Ash	3.0	10.6	1.2
Aspen	5.4	15.0	0.3
Maple-Red	3.5	10.0	0.1

Comments:

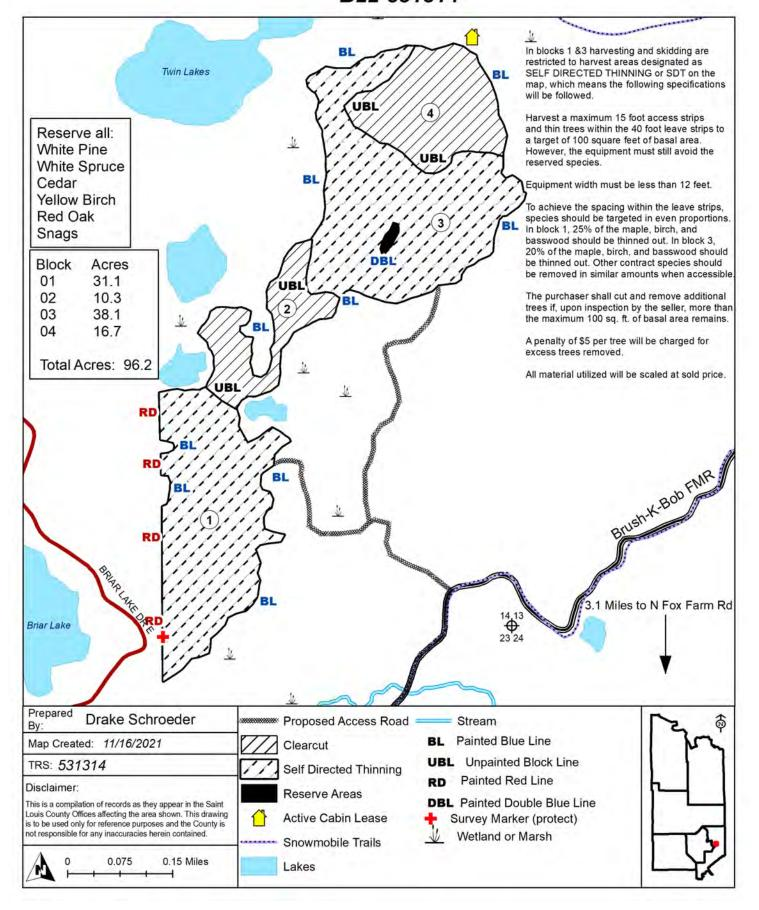
No skidding in Blocks 1 and 3. All timber must be removed with a forwarder.

Block	Operational Periods
1, 2, 3, 4	Frozen ground

SOAV	Product	No Bid	Total Volume	Α	ppraised V	'alue	Total Value
Total	For All Blocks						
	Ash pulpwood		76 Cords	@	\$5.00	=	\$380.00
	Aspen pulpwood		28 Cords	@	\$5.00	=	\$140.00
	Balsam Fir pulpwood		7 Cords	@	\$5.00	=	\$35.00
	Basswood pulpwood		181 Cords	@	\$5.00	=	\$905.00
	Birch pulpwood		374 Cords	@	\$5.00	=	\$1,870.00
	Red Maple pulpwood		16 Cords	@	\$5.00	=	\$80.00
	Sugar Maple pulpwood		750 Cords	@	\$5.00	=	\$3,750.00
			1	otal	Appraised	Value:	\$7,160.00

Volume Per Block	Block 1	Block 2	Block 3	Block 4
Ash pulpwood			20	56
Aspen pulpwood	12	8	8	
Balsam Fir pulpwood			3	4
Basswood pulpwood	24	13	138	6
Birch pulpwood	120	97	85	72
Red Maple pulpwood		14	2	
Sugar Maple pulpwood	321	148	203	78

St. Louis County **B22-531314**







Tract #: 16 Pike Lake Area C19220016

Total Acres: 130.9

Blocks: 2

Sale Administrator: Robert Benson

Twp. 54N Rge. 13W Sec. 27, 28, 33, 34

47° 7.547' N 91° 59.089' W

Total Appraised: \$51,942.63

Down Payment Required: \$7,791.39

Expires: 4/15/2025

Species	Sticks	Dia.	Cords/ac
Aspen	4.0	10.7	14.0
Spruce-Black	4.4	8.3	5.5
Balsam Fir	3.6	10.5	2.4
Balm Of Gilead	2.8	8.3	1.1

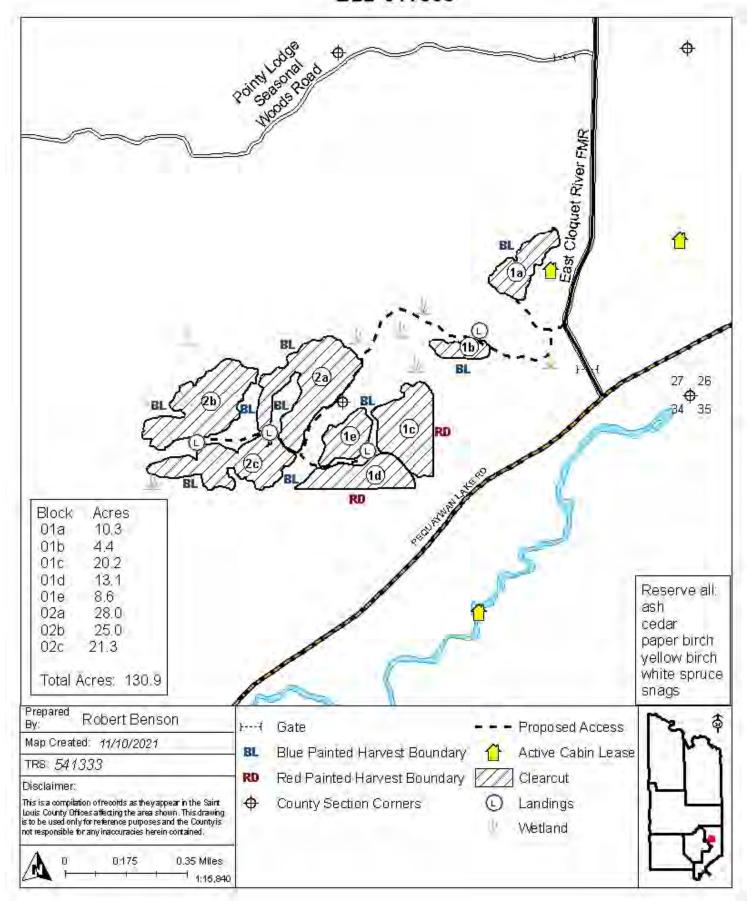
B22-541333

Block	Operational Periods
1, 2	Frozen ground

SOAV	Product	No Bid	Total Volume	Appraised Valu	ie Total Value
Total	For All Blocks				_
	Aspen pulpwood		1809 Cords	@ \$19.44	= \$35,166.96
	Balm Of Gilead pulpwood		143 Cords	@ \$18.68	= \$2,671.24
	Balsam Fir pulpwood		351 Cords	@ \$9.29	= \$3,260.79
	Black Spruce pulpwood		692 Cords	@ \$15.67	= \$10,843.64
			Te	otal Appraised Va	lue: \$51,942.63

Volume Per Block	Block 1	Block 2
Aspen pulpwood	931	878
Balm Of Gilead pulpwood	96	47
Balsam Fir pulpwood	47	304
Black Spruce pulpwood	87	605

St. Louis County B22-541333









Tract #: 17 Pike Lake Area C19220017 Total Acres: 82.2

Blocks: 2

F22-501935

Total Appraised: \$32,024.88

Down Payment Required: \$4,803.73

Expires: 4/15/2025

Sale Administrator: Daniel Preiner

Twp. 50N Rge. 19W Sec. 35

46° 46.531' N 92° 42.719' W

Species	Sticks	Dia.	Cords/ac
Aspen	4.9	12.1	20.2
Maple-Red	2.0	7.5	3.0
Birch	3.6	10.4	1.3
Balsam Fir	2.7	8.4	0.7
Spruce-Black	4.6	11.5	0.6

7.3

0.0

Comments:

The purchaser has the option to purchase this sale as advertised or to purchase all species as Sold On Appraised Volume (SOAV)

Harvesting the residual tops or whole tree chipping/grinding will not be allowed if the sale is purchased as a scaled option.

Maple-Sugar **Access:**

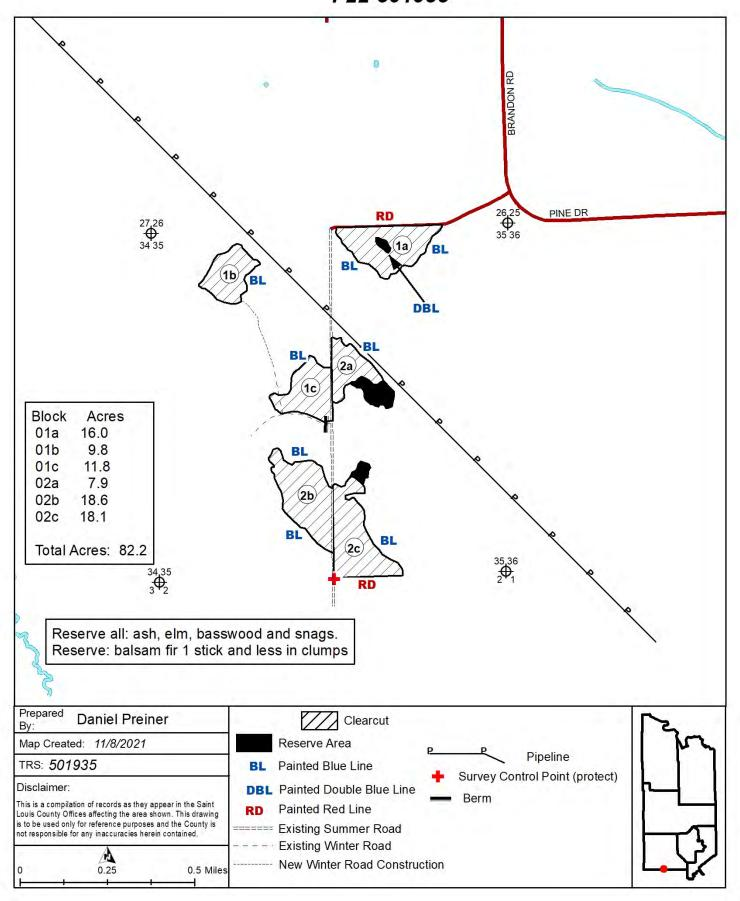
This sale will be accessed off of Pine Drive.

2.0

Block		Operational Periods				
1, 2		Frozen ground				
SOAV	Product		No Bid	Total Volume	Appraised Value	Total Value
Total	For All Block	is				
	Acnon mul	human d		1670 Cords	@ ¢17.67 _	\$20,667,02

Total	For All Blocks					
	Aspen pulpwood	1679 Cords	@	\$17.67	=	\$29,667.93
	Balsam Fir pulpwood	55 Cords	@	\$8.26	=	\$454.30
SOAV	Birch pulpwood	105 Cords	@	\$5.04	=	\$529.20
SOAV	Red Maple pulpwood	239 Cords	@	\$2.97	=	\$709.83
SOAV	Sugar Maple pulpwood	3 Cords	@	\$2.97	=	\$8.91
	Black Spruce pulpwood	47 Cords	@	\$13.93	=	\$654.71
			Tota	Appraised	l Value:	\$32,024.88

Volume Per Block	Block 1	Block 2
Aspen pulpwood	784	895
Balsam Fir pulpwood	41	14
Birch pulpwood	80	25
Red Maple pulpwood	68	171
Sugar Maple pulpwood	3	
Black Spruce pulpwood	9	38









\$730.66

\$13,644.64

Tract #: 18
Pike Lake Area
C19220018
Total Acres: 69.9

Blocks: 2

F22-521719

Total Appraised: \$13,644.64

Down Payment Required: \$2,046.70

Expires: 4/15/2025

Sale Administrator: Mark Baker

Twp. 52N Rge. 17W Sec. 19, 20

46° 58.454' N 92° 31.794' W

Species	Sticks	Dia.	Cords/ac
Aspen	5.7	12.0	8.0
Balsam Fir	3.1	6.8	4.9
Basswood	5.3	13.9	4.5
Maple-Sugar	4.3	12.2	3.5
Maple-Red	3.7	9.3	2.6

Comments:

238 Cords @

\$3.07

Total Appraised Value:

Contact Administrator for details and to arrange a site visit.

Access:

SOAV

Road work will be required to access this sale for summer operations, and as a condition of operating this sale. Existing trails will be widened and extended, culverts placed, and gravel placed to stabilize new road segments. The distances total approximately 4,000 feet of improvements, primarily to get into Block 2. After harvest, the roads must be bermed to the satisfaction of the seller.

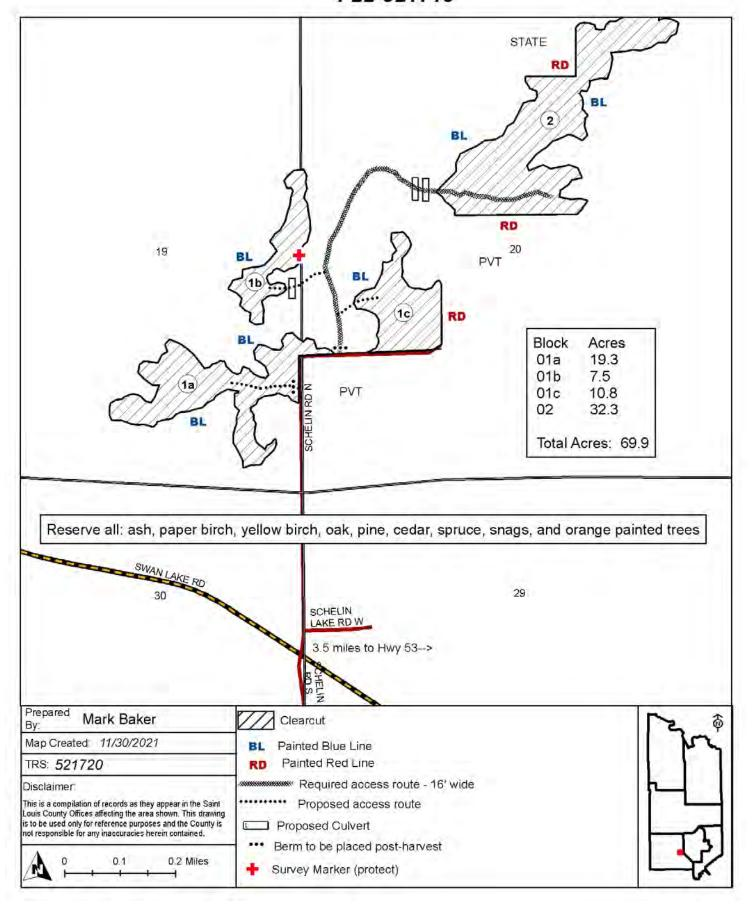
Operational Periods:

Sale may be worked under dry summer conditions, but when significant fall rain occurs all work will cease.

Block		Operational Periods						
ALL		Frozen ground or Dry	soil after July 1st					
SOAV	Product		No Bid	Total Volume	P	Appraised V	alue	Total Value
Total	For All Block	S						
	Aspen pul	pwood		549 Cords	@	\$15.90	=	\$8,729.10
	Balsam Fir	pulpwood		347 Cords	@	\$7.22	=	\$2,505.34
SOAV	Basswood	pulpwood		308 Cords	@	\$3.91	=	\$1,204.28
SOAV	Red Maple	e pulpwood		178 Cords	@	\$2.67	=	\$475.26

Volume Per Block	Block 1	Block 2
Aspen pulpwood	298	251
Balsam Fir pulpwood	297	50
Basswood pulpwood	105	203
Red Maple pulpwood	78	100
Sugar Maple pulpwood	36	202

Sugar Maple pulpwood









Tract #: 19 Pike Lake Area C19220019

Blocks: 4

Total Acres: 102.3

F22-541911

Total Appraised: \$68,483.44

Down Payment Required: \$10,272.52

Expires: 4/15/2025

Sale Administrator: Steven Boberg

Twp. 54N Rge. 19W Sec. 11, 12

47° 10.395' N 92° 42.564' W

Species	Sticks	Dia.	Cords/ac
Aspen	5.2	10.3	27.1
Balsam Fir	2.3	6.9	2.7
Birch	2.2	8.0	0.5
Balm Of Gilead	1.8	8.5	0.2

Comments:

Contact Sale Administrator for access to pit. The purchaser has the option to purchase this sale as advertised or to purchase all species as Sold On Appraised Volume (SOAV). Harvesting the residual tops or whole tree chipping/grinding will not be allowed if the sale is purchased as a scaled option.

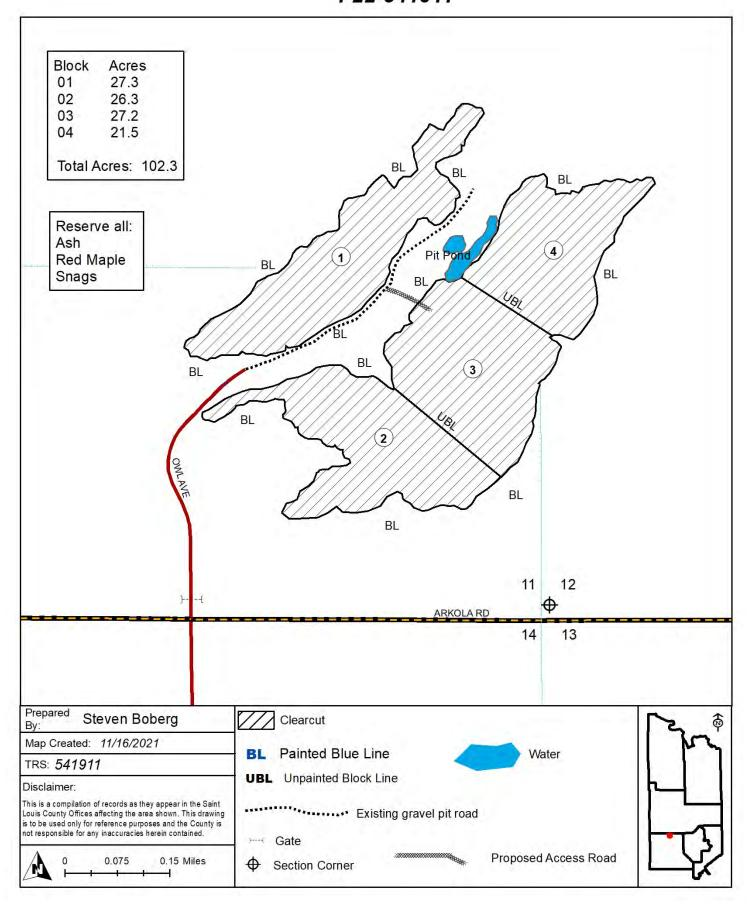
Access:

Sale can be accessed approximately .3 miles north of where Owl Avenue and Arkola Road intersect.

Block	Operational Periods
1, 2	Frozen ground or Dry soil after July 1st

SOAV	Product	No Bid	Total Volume	Α	ppraised V	alue	Total Value
Total	For All Blocks						
	Aspen pulpwood		2800 Cords	@	\$22.97	=	\$64,316.00
	Balm Of Gilead pulpwood		23 Cords	@	\$22.08	=	\$507.84
	Balsam Fir pulpwood		293 Cords	@	\$11.35	=	\$3,325.55
SOAV	Birch pulpwood		51 Cords	@	\$6.55	=	\$334.05
			Total Appraised Value:				\$68,483.44

Volume Per Block	Block 1	Block 2	Block 3	Block 4
Aspen pulpwood	710	733	758	599
Balm Of Gilead pulpwood		8	8	7
Balsam Fir pulpwood	56	83	86	68
Birch pulpwood	10	14	15	12







可能的。 Fract #: 20 K22-511528 Sale Administrate

Tract #: 20 Pike Lake Area C19220020 Total Acres: 38.4

Total Appraised: \$7,686.47 Down Payment Required: \$1,152.97

Expires: 4/15/2025

Sale Administrator: Tim Rutka
Twp. 51N Rge. 15W Sec. 28

46° 52.793' N 92° 15.144' W

Blocks: 1

Species	Sticks	Dia.	Cords/ac
Balsam Fir	3.5	8.8	5.7
Birch	4.1	10.8	5.3
Aspen	5.0	13.4	5.2
Ash	3.5	8.7	2.7
Maple-Sugar	3.3	9.0	1.8
Balm Of Gilead	4.2	11.5	0.9

Comments:

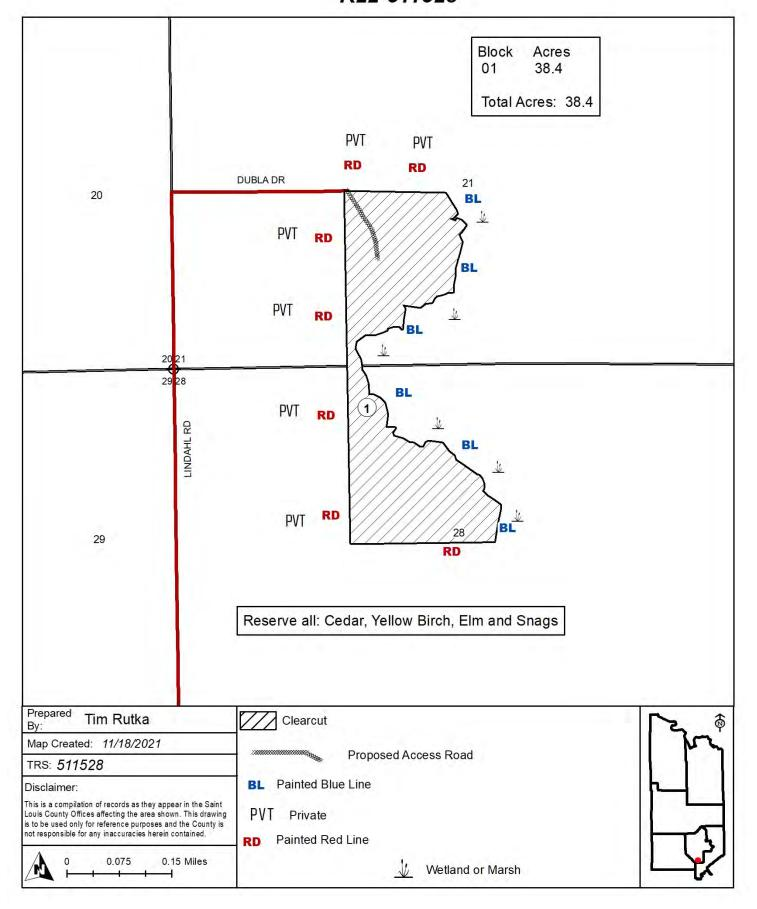
This sale is in the Emerald Ash Borer Quarantine Area.

Operational Periods:

Hours of operation will be between 7 AM and 8 PM.

Block	Operational Periods
1	Frozen ground

SOAV	Product	No Bid	Total Volume	Appraised Value		Total Value	
Total	For All Blocks						
SOAV	Ash pulpwood		110 Cords	@	\$3.00	=	\$330.00
	Aspen pulpwood			@	\$17.67	=	\$3,534.00
	Balm Of Gilead pulpwood	f Gilead pulpwood		@	\$16.98	=	\$611.28
	Balsam Fir pulpwood		213 Cords	@	\$8.26	=	\$1,759.38
SOAV	Basswood pulpwood		25 Cords	@	\$4.34	=	\$108.50
SOAV	Birch pulpwood		197 Cords	@	\$5.04	=	\$992.88
SOAV	Sugar Maple pulpwood		66 Cords	@	\$3.41	=	\$225.06
	Black Spruce pulpwood		9 Cords	@	\$13.93	=	\$125.37
			1	\$7,686.47			









Tract #: 21 Pike Lake Area C19220021 Total Acres: 83.6

Blocks: 2

K22-511605

Total Appraised: \$50,229.10

Down Payment Required: \$7,534.37

Expires: 4/15/2025

Sale Administrator: Erik Anton

Twp. 51N Rge. 16W Sec. 5 and Twp. 52N Rge. 16W Sec.

46° 56.179' N 92° 24.128' W

Species	Sticks	Dia.	Cords/ac
Aspen	6.4	12.3	29.4
Maple-Red	3.6	11.3	4.8
Maple-Sugar	2.9	10.9	1.4
Ash	3.9	9.7	1.0
Balsam Fir	2.9	8.6	0.5

Comments:

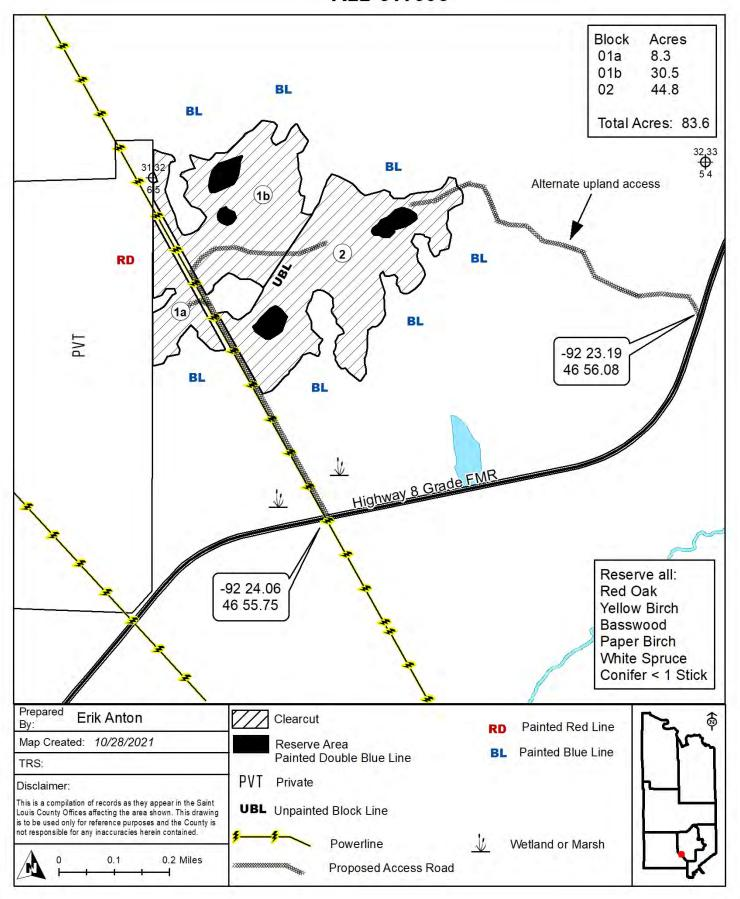
Sale is within the Emerald Ash Borer Quarantine Area.

Access:

Sale access will be frozen ground off the Highway 8 Grade Forest Management Road. A frozen ground access will be constructed for approximately 0.5 miles up a powerline right-of-way that bisects the Highway 8 Grade Forest Management Road. An alternate upland pre-existing access exists and can be used for sale access from the east.

Block		Operational Periods						
All		Frozen ground						
SOAV	Product		No Bid	Total Volume	A	Appraised V	alue	Total Value
Total I	For All Blocks							
SOAV	Ash pulpwo	ood		86 Cords	@	\$3.30	=	\$283.80
	Aspen pulp	wood		2458 Cords	@	\$19.44	=	\$47,783.52
	Balsam Fir	pulpwood		45 Cords	@	\$9.29	=	\$418.05
SOAV	Red Maple	pulpwood		398 Cords	@	\$3.26	=	\$1,297.48
SOAV	Sugar Map	le pulpwood		119 Cords	@	\$3.75	=	\$446.25
				1	Γotal	Appraised	Value:	\$50,229.10

Volume Per Block	Block 1	Block 2
Ash pulpwood	43	43
Aspen pulpwood	1131	1327
Balsam Fir pulpwood	18	27
Red Maple pulpwood	183	215
Sugar Maple pulpwood	57	62





Tract #: 22 Pike Lake Area C19220022 **Total Acres: 60.1**

Blocks: 1

K22-531435 Total Appraised: \$9,231.94 Down Payment Required: \$1,384.79

Expires: 4/15/2025

Sale Administrator: Tim Rutka

Twp. 53N Rge. 14W Sec. 35

47° 1.781' N 92° 4.859' W

Comments:

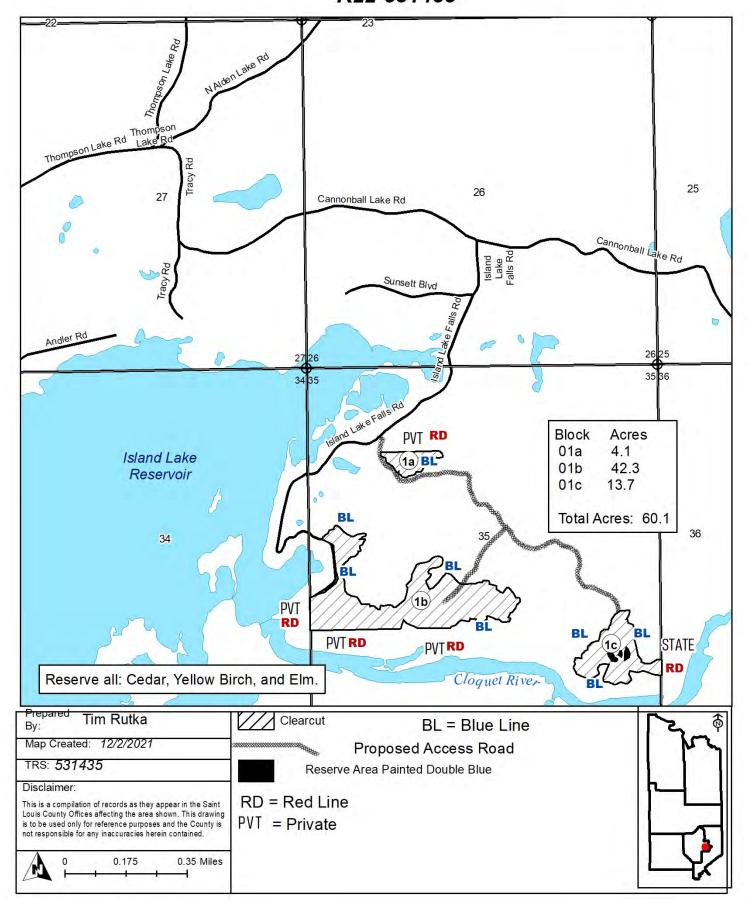
Sale is in the Emerald Ash Borer Quarantine Area. No extensions will be allowed.

Species	Sticks	Dia.	Cords/ac
Birch	4.2	11.4	5.5
Aspen	5.2	13.4	3.5
Maple-Sugar	3.5	10.6	2.2
Pine-White	6.4	19.6	1.5
Spruce-White	5.5	14.0	1.1
Balsam Fir	3.2	7.5	1.0

Operational Periods:

Harvest and skidding may occur from September 15th to April 15th due to wood turtle concerns.

SOAV	Product	No Bid	Total Volume	A	ppraised V	alue (Total Value
Total For All Blocks							
SOAV	Ash pulpwood		22 Cords	@	\$3.00	=	\$66.00
	Aspen pulpwood		197 Cords	@	\$17.67	=	\$3,480.99
	Balsam Fir pulp & bolts		59 Cords	@	\$8.26	=	\$487.34
SOAV	Birch pulpwood		333 Cords	@	\$5.04	=	\$1,678.32
SOAV	Red Maple pulpwood		5 Cords	@	\$2.97	=	\$14.85
SOAV	Sugar Maple pulpwood		141 Cords	@	\$3.41	=	\$480.81
	Norway Pine pulp & bolts		17 Cords	@	\$29.92	=	\$508.64
	White Pine pulp & bolts		81 Cords	@	\$21.63	=	\$1,752.03
	White Spruce pulp & bolts		66 Cords	@	\$11.56	=	\$762.96
_			Total Appraised Value:				\$9,231.94







Tract #: 23 Pike Lake Area C19220023 **Total Acres: 48.3**

Blocks: 1

K22-551407 Total Appraised: \$15,818.86 Down Payment Required: \$2,372.83

Expires: 4/15/2025

Twp. 55N Rge. 14W Sec. 7 and Twp. 55N Rge. 15W Sec.

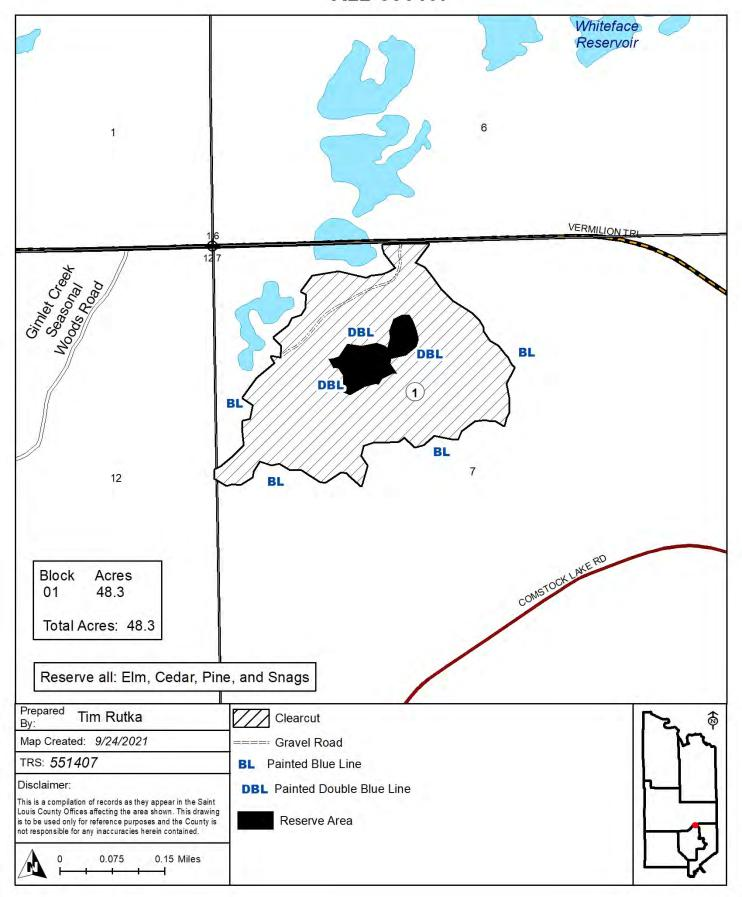
47° 16.085' N 92° 10.253' W

Sale Administrator: Tim Rutka

Species	Sticks	Dia.	Cords/ac
Aspen	4.4	10.9	15.2
Balsam Fir	3.6	9.6	4.1
Maple-Red	2.7	7.2	1.8
Birch	3.8	10.9	0.7
Spruce-White	6.3	16.1	0.7
Spruce-Black	4.9	11.4	0.5

Block	Operational Periods
1	Frozen ground or Dry soil after July 1st

SOAV	Product	No Bid	Total Volume	Α	ppraised V	alue	Total Value
Total I	For All Blocks						
SOAV	Ash pulpwood		10 Cords	@	\$3.00	=	\$30.00
SOAV	Aspen pulpwood		733 Cords	@	\$17.67	=	\$12,952.11
SOAV	Balsam Fir pulpwood		198 Cords	@	\$8.26	=	\$1,635.48
SOAV	Birch pulpwood		36 Cords	@	\$5.04	=	\$181.44
SOAV	Red Maple pulpwood		86 Cords	@	\$2.97	=	\$255.42
SOAV	Black Spruce pulpwood		25 Cords	@	\$13.93	=	\$348.25
SOAV	White Spruce pulpwood		36 Cords	@	\$11.56	=	\$416.16
	Total Appraised Value:					\$15,818.86	






Exhibit B1. Harvesting Provisions Standard Contract Provisions

1. Access, Landings and Skid Trails

1.1. Location

- 1.1.1 Std The location and construction of roads, skid trails, and landings must be approved by the Seller.
- 1.1.2 Std Place fueling and maintenance areas outside of filter strips, riparian management zones and wetlands, where possible. Locations must be approved by the Seller.

1.2. Specifications

- 1.2.1 Std No leaning, hanging or bent trees will be left, nor will stumps or debris be pushed against standing timber.
- 1.2.2 Std Placement of earthen material or corduroy may be required to prevent excessive rutting on roads or skid trails, as determined by the Seller.
- 1.2.3 Std All borrow pits, ditches and other exposed soil areas must be sloped to 2:1 or flatter unless approved by the Seller.
- 1.2.4 Std All logging roads and skid trails must be shaped so as to allow for proper drainage and erosion control at all times.
- 1.2.5 Std Water control structures, such as water bars, slash mats, diversion channels, hay bales or other appropriate measures must be constructed and maintained as needed or as determined by the seller.

1.3. Maintenance

1.3.1 Std - Purchaser must maintain or immediately repair any access that is located on an established road or trail. If damage occurs to a public road, purchaser will immediately contact the Seller and the road authority for direction and repair requirements.

1.4. Gating and Signing

1.4.1 Std - A sign, provided by the Seller, with the Timber Harvesting Contract number will be posted and maintained by Purchaser on the access to the sale area.

2. Slash

2.0.1 Std - No slash may be left within 50 feet of any road, trail, stream, red painted harvest boundary or structure unless otherwise agreed upon.

3. Harvest Practices

- 3.0.1 Std Cutting must proceed in a manner which will protect site productivity and ensure regeneration.
- 3.0.2 Std Painted boundary trees must not be cut.
- 3.0.3 Std Exposure of mineral soil must be minimized in filter strips. Equipment movement in the filter strip should generally be perpendicular to the wetland and not parallel to it.

Standard Contract Provisions Exhibit B1 - Page 1 of 3

Exhibit B1. Harvesting Provisions Standard Contract Provisions

- 3.0.4 Std Skidding of timber within the right-of-way or across any road must be approved by the Seller.
- 3.0.5 Std Stump heights must be no more than the stem diameter or 10" whichever is less.

4. Reserves

4.0.1 Std - Reserve and limit damage to pre-existing coarse woody debris.

5. Operational Periods

5.1. Harvest and Skidding

- 5.1.1 Std Purchaser is responsible for monitoring conditions and postponing, shutting down or modifying operations to prevent site damage.
- 5.1.16 Std -If this contract was purchased under restricted bidding conditions, the contract is deemed non-transferable and cannot be reassigned.

7. Other

7.0.1 Std - If an unsafe condition is identified, the purchaser is required to take immediate steps to mitigate the hazard and notify the Seller.

8. Scaling of Timber

- 8.0.1 Std Products to be ground scaled must be piled so that an accurate scale can be made.
- 8.0.2 Std Consumer Scaling
 - (1) The instructions in the load ticket booklet are part of this agreement.
 - (2) A scale ticket must accompany each load of scaled species delivered.
 - (3) Any penalties assessed against the Purchaser will be charged to the contract and subtracted from any block credit, downpayment balance or will be billed for each penalty assessed.
 - (4) Consumer Scaling is not allowed after the contract completion date unless a Consumer Scaling extension has been authorized by the Seller. Therefore, with the exception of SOAV wood and wood under a Consumer Scaling extension, all cut products that remain on the landings must be scaled by the seller.
- 8.0.3 Std Purchaser must give the Seller three days notice before on-site scales will be made. The Seller's costs may be billed to the Purchaser for all scaling involving less than 30 cords per scaling trip.

9. Timber Utilization


9.0.1 Std - No snags or coarse woody debris may be utilized.

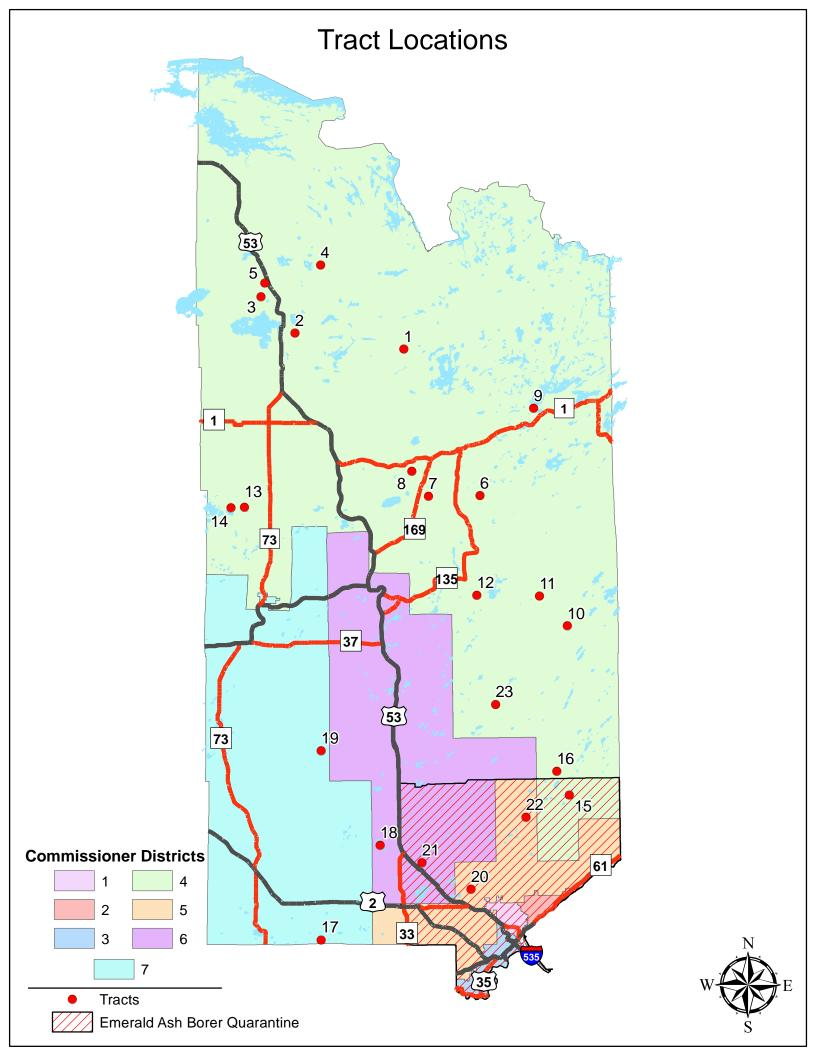
Standard Contract Provisions Exhibit B1 - Page 2 of 3

Exhibit B1. Harvesting Provisions Standard Contract Provisions

- 9.0.2 Std All bole material in the main stem of trees of the species listed in the Contract as harvest trees which contain one 100-inch cordwood sticks with a top diameter of at least 3 inches for spruce and tamarack and 4 inches for all other species are included in the sale volume. All other material will be defined as residual (tops, limbs and undersized).
- 9.0.3 Std Purchaser will be billed for any timber that is sold and not utilized.
- 9.0.4 Std Some or all of the down payment may be held to ensure removal of bio-fuels piles.
- 9.0.5 Std Piles left on site beyond one year from completion of a Block may be disposed of by the Seller at the Purchaser's expense.
- 9.0.6 Std The Purchaser will notify the Seller of their intention to store cut products, including residues to be chipped, prior to placing any piles. The location of piles and their size will be at the Seller's discretion.
- 9.0.7 Std No less than 20% of the harvested tops on the sale must be reserved and evenly distributed on the site. The Seller and Purchaser will determine which species or combination of species will have tops reserved. No refunds will be made for residuals that are reserved.
- 9.0.8 Std SOAV species are intended to include the entire above ground portion of the tree, including residuals and may be removed at the discretion of the contractor, unless otherwise specified. Roundwood measure is shown for bidding purposes only, and does not include any estimate of residuals.
- 9.0.9 Std The residuals of the Scaled species will be available for purchase on this sale. A contract amendment for the additional volume must be completed and additional payment made before any residuals may be removed.

Standard Contract Provisions Exhibit B1 - Page 3 of 3







Land and Minerals Department

Tax Forfeited Sealed Bid Timber Auction List



February 17, 2022 9:30 a.m.

Barrier Free: All St. Louis County Timber Auctions are accessible to the handicapped. Attempts will be made to accommodate any other individual needs for special services. Contact the St. Louis County Land and Minerals Department (218-726-2606) prior to the auction, so necessary arrangements can be made.