

Land and Minerals Department

Tax Forfeited Intermediate Oral Timber Auction List

August 18, 2022

11:00 A.M.

Cotton Town Hall

PLEASE NOTE:

Pre-Registration (enclosed) for Rounds A and B Required!

Decisions for sales offering the SOAV option must be made the day of sale when making down payment.

For this auction, a maximum of 2 contracts can be purchased in Rounds A and B.

Photo Credit: Carrie Bristol, IS II GSC Duluth

Land Commissioner's Office 320 West 2nd Street, Suite 302 Duluth, MN 55802 218-726-2606

Pike Lake Area Office 5713 Old Miller Trunk Highway Duluth, MN 55811 218-625-3700 Virginia Area Office 7820 Highway 135 Virginia, MN 55792 218-742-9898

stlouiscountymn.gov

NOTICE OF ST. LOUIS COUNTY PUBLIC INTERMEDIATE TIMBER AUCTION

Notice is hereby given that the St. Louis County Auditor shall sell to the highest bidder the designated timber located on the following described parcels of land forfeited to the state for the nonpayment of taxes, which have been classified and appraised as provided by Minnesota Statutes 282.04, Subd. 1(1982); and that this auction may include other lands which the St. Louis County Land and Minerals Department is authorized to manage, subject, in part, to the following conditions:

- To be eligible to bid at a St. Louis County Timber Auction, a Responsible Operator Application Form must be on file at the St. Louis County Land and Minerals Department, 320 West 2nd Street, Suite 302, Duluth, MN 55802, at least 2 working days prior to the auction. An application can be obtained at any Land and Minerals Department Office.
- To be eligible to bid on Rounds A and/or B of a St. Louis County Intermediate Auction, a Registration Form must be on file with the St. Louis County Land and Minerals Department, 320 West 2nd Street, Suite 302, Duluth, MN 55802, at least 2 working days prior to the auction. *See next page for more information on the Intermediate Auction.
- A minimum of fifteen (15) percent of the appraised value shall be paid immediately following the auction along with obtaining contractor signature. Fully signed contracts will be mailed to winning bidders after the auction. The remaining balance shall be paid prior to entry. <u>REQUIRED DOWN PAYMENT IS SPECIFIED</u> <u>ON LIST.</u>
- 4. Minimum bid shall be the appraised value of the sale. Bids shall be at one (1) or more percent over and above the appraised prices. The final percent bid is to be added to the price of each kind of timber advertised, unless otherwise stipulated in individual contract regulations. Species denoted as No Bid will not be subject to the percent bid increase.
- 5. Many of the tracts have special requirements. The St. Louis County Land and Minerals Department offers sales of various sizes, species and products to meet the needs of a wide variety of purchasers. There are some sales offered on this auction that allow the purchaser to decide if they want to purchase the sale as offered, either all species scaled or a mix of scaled and SOAV species, or choose to have all the species sold as SOAV. These are identified with the following sentence in the comments of each tract: "The purchaser has the option to purchase this sale as advertised or to purchase all species as Sold On Appraised Volume (SOAV)". If there is any conflict between the Timber Sale Package and this advertisement, the Timber Sale Package is the controlling document. The Timber Sale Package contains maps, volume and values, contract information and harvest provisions, and is available at the applicable AREA OFFICE listed below or on the county website:

Virginia Area Dave Skurla, Area Land Manager 7820 Highway 135 Virginia, MN 55792

218-742-9898

Pike Lake Area Mark Pannkuk, Area Land Manager 5713 Old Miller Trunk Highway Duluth, MN 55811

218-625-3700

STLOUISCOUNTYMN.GOV

Sale will be held at: Cotton Town Hall Hwy 53, Cotton, MN 11:00 A.M. - August 18, 2022

St. Louis County Land and Minerals Department does not accept cash payments. Payment must be made by Check or Money Order.

Published as follows is the list of timber to be offered at public auction sale as announced and advertised in the official newspaper within this county.

St. Louis County Intermediate Timber Auction Terms & Procedure

St. Louis County Intermediate Timber Auctions have three rounds of bidding (**Round A, Round B, Round C**). Each round has specific bidding provisions outlined below.

Round A (Tracts 1-10)

<u>Eligible Bidders:</u> Pre-registered businesses with a Responsible Operator Application Form on file with the St. Louis County Land and Minerals Department as outlined in item 1 under the "Notice of St. Louis County Timber Auction" and with **5 or less** employees as determined by the information submitted on the required Registration Form.

*Each business is limited to a maximum of 2 contracts in Round A. Once a bidder/business is successful in receiving 2 contracts, that bidder/business can no longer bid for the remainder of Round A.

*If a contract is purchased in this round, the contract is deemed non-transferable and cannot be reassigned.

*Note: Those wishing to bid on Round A of a St. Louis County Intermediate Timber Auction must pre-register by filling out and returning the Registration Form included in this booklet at least 2 working days prior to the auction.

Round B (Tracts 11-21)

<u>Eligible Bidders:</u> Pre-registered businesses with a Responsible Operator Application Form on file at the St. Louis County Land and Minerals Department as outlined in item 1 under the "Notice of St. Louis County Timber Auction" and with **15 or less** employees as determined by the information submitted on the required Registration Form.

*Successful bidders in Round A can also bid in Round B.

*Each business is limited to a maximum of 2 contracts in Round B. Once a bidder/business is successful in receiving 2 contracts, that bidder/business can no longer bid for the remainder of Round B.

*If a contract is purchased in this round, the contract is deemed non-transferable and cannot be reassigned.

*Note: Those wishing to bid on Round B of a St. Louis County Intermediate Timber Auction must pre-register by filling out and returning the Registration Form included in this booklet at least 2 working days prior to the auction.

Round C (Tracts 22-23)

<u>Eligible Bidders:</u> All businesses with a Responsible Operator Application Form on file at the St. Louis County Land and Minerals Department as outlined in item 1 under the "Notice of St. Louis County Timber Auction".

*There are no requirements as to business size. Successful bidders in Round A and B can also bid in Round C.

*There is no restriction as to the number of tracts a business can purchase in Round C.

Auction Procedure

Auctioneer will offer tracts in sequential order as outlined in the auction booklet, Round A, Round B, Round C.

Upon conclusion of Round A, auctioneer will immediately begin Round B and offer tracts in sequential order as outlined in auction booklet. Any tracts remaining unsold from Round A will be offered at the end of Round B. Any tracts remaining unsold from Round A and B will be offered at the end of Round C.

Please Note:

Successful bidders pay down payment and submit signature immediately following the auction. For contracts offering the option of choosing Sold On Appraised Volume (SOAV), successful bidders must elect to choose this option when paying the down payment pursuant to Minnesota Statute 90.14.

If a contract is purchased under restricted bidding conditions, the contract is deemed non-transferable and cannot be reassigned.

Timber Sale Operators must have the following minimum training for at least the owner of the firm and the foreman who will supervise the logging on St. Louis County Lands:

- Master Logging Certification; or
- Minnesota Logger Education (MLEP) Member in Good Standing; or SFI Training FISTA member: or
- Training equivalent to the Minnesota SFI Implementation Committee Training Standard for a trained Professional Logger.

All field employees must have training in best management practices.

Round A Tracts 1-10

*contracts purchased in this round are deemed non-transferable and cannot be reassigned.



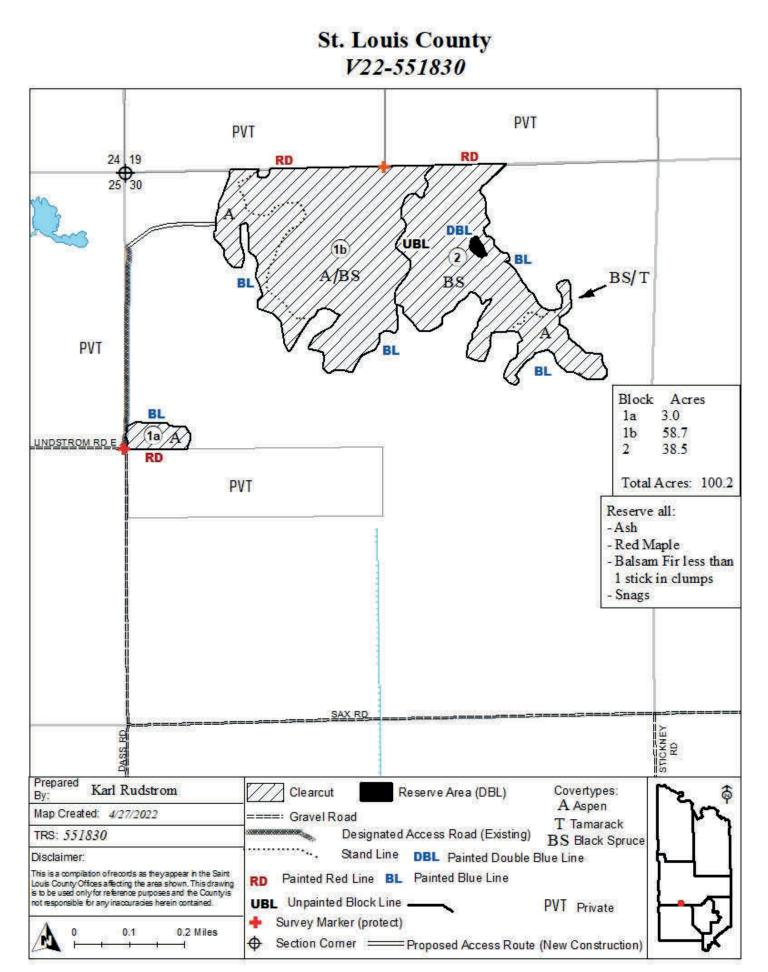
St. Louis County August 18, 2022 Timber Auction



Sales Package

EPSZ9R02	20								EDWX:NV/EV20		
Tract #: 1		V22-551830				S	ale Admi	nistrato	r: Karl Rudstrom		
Virginia AreaTotal Appraised:C19220068Down Payment Required:				\$43,610.11			Twp. 55N Rge. 18W Sec. 30				
				\$6,541.52			IW). 55N K	ge. 18W Sec. 30		
Total Acre	s: 100.2		Expires:	4/15/2025			47°	13.373' 🛚	N 92° 40.411' W		
Blocks: 2											
Species		Sticks	Dia.	Comments:							
Aspen 5.0 12.6			- The purchaser	has the option to pu	rchase	this sale a	ıs adverti	sed or to			
1			8.8	purchase all species as Sold On Appraised Volume (SOAV).							
Tamarack		4.0	9.2	- Harvesting the residual tops or whole tree chipping/grinding will not be					will not be		
Balsam Fir 2.8 8.4 Birch 2.7 8.0			8.4	allowed if the sale is purchased as a scaled option.							
			-								
Balm Of Gi	lead	3.0	8.0								
Block		Operationa	l Periods								
1, 2		Frozen grou	Ind								
SOAV	Product			No Bid	Total Volume	Арј	praised V	alue	Total Value		
Total	For All Blo	cks									
	Aspen p	ulpwood			1234 Cords	@	\$21.21	=	\$26,173.14		
	Balm Of	Gilead pulpwo	od		2 Cords	@	\$20.38	=	\$40.76		
	Balsam I	Fir pulpwood			211 Cords	@	\$12.38	=	\$2,612.18		
	Birch pu	Ipwood			22 Cords	@	\$6.05	=	\$133.10		
	Black Sn	oruce pulpwood	I		637 Cords	@	\$20.89	=	\$13,306.93		
	Black Sp										
		k pulpwood			336 Cords	@	\$4.00	=	\$1,344.00		

Volume Per Block	Block 1	Block 2
Aspen pulpwood	1031	203
Balm Of Gilead pulpwood	2	
Balsam Fir pulpwood	146	65
Birch pulpwood	14	8
Black Spruce pulpwood	197	440
Tamarack pulpwood	54	282





St. Louis County August 18, 2022 Timber Auction



Sales Package

EPONO INAVENADO								
Tract #: 2	F22-511819			Sale Administrator: John Klost				
		Total Appraised: \$21,127.71 n Payment Required: \$3,169.16 Expires: 4/15/2025		Twp. 51N Rge. 18W Sec. 19 and Twp. 51N Rge Sec. 46° 53.403' N 92° 40.				
Blocks: 2								
Species	Sticks	Dia.	Comments:					
Aspen	5.2	13.2	- Harvesting the	e residual tops or whole tree chipping/grinding will not be				
Maple-Red	3.6	9.1	allowed if the sale is purchased as a scaled option.					
Ash 3.6 8.1		8.1	- The purchaser has the option to purchase this sale as advertised or to					
Birch	4.5	9.9	purchase all species as Sold On Appraised Volume (SOAV).					

Operational Periods:

4.1

1.0

10.7

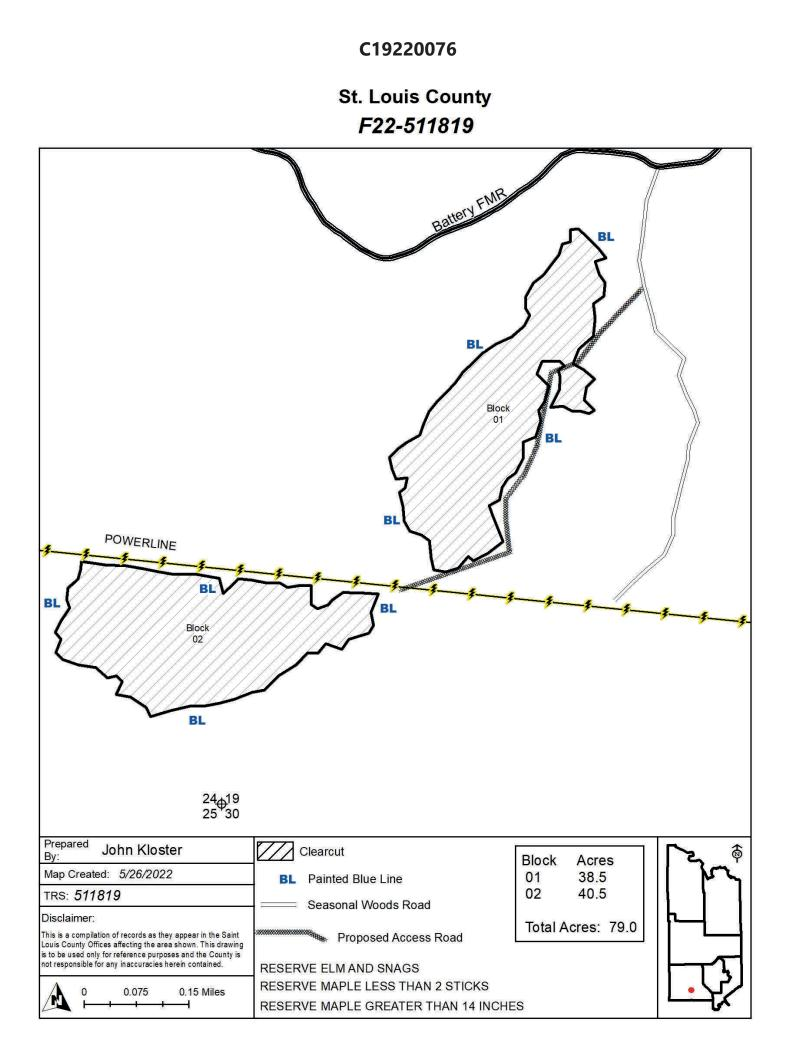
6.0

Balm Of Gilead

Spruce-Black

Block	Operational Perio	ds					
1&2	Frozen ground						
SOAV	Product	No Bid	Total Volume	A	Appraised V	alue	Total Value
Total	For All Blocks						
	Ash pulp & bolts		191 Cords	@	\$3.30	=	\$630.30
	Aspen pulp & bolts		829 Cords	@	\$19.44	=	\$16,115.76
	Balm Of Gilead pulp & bolts		37 Cords	@	\$18.68	=	\$691.16
	Birch pulp & bolts		199 Cords	@	\$5.54	=	\$1,102.46
	Red Maple pulp & bolts		788 Cords	@	\$3.26	=	\$2,568.88
	Black Spruce pulp & bolts		1 Cords	@	\$19.15	=	\$19.15
			T	otal	Appraised	Value:	\$21,127.71

Volume Per Block	Block 1	Block 2
Ash pulp & bolts	123	68
Aspen pulp & bolts	352	477
Balm Of Gilead pulp & bolts	25	12
Birch pulp & bolts	138	61
Red Maple pulp & bolts	442	346
Black Spruce pulp & bolts	1	







Sales Package

Tract #: 3	V22-581332			Sale Administrator: Tom Salzer
Virginia Area	Tota	al Appraised:	\$21,612.50	Twp. 57N Rge. 13W Sec. 4 and Twp. 58N Rge. 13W Sec.
C19220071	Down Payme	nt Required:	\$3,241.88	32, 33
Total Acres: 90.3		Expires:	4/15/2025	47° 27.844' N 92° 0.532' W
Blocks: 2				
			٦_	
Species	Sticks	Dia.	Comments:	
Aspen	5.4	14.3	- The purchase	r has the option to purchase this sale as advertised or to

Aspen	5.4	14.3
Birch	3.8	10.6
Spruce-Black	3.9	9.0
Pine-Jack	5.1	14.8
Balsam Fir	2.3	8.2
Tamarack	4.8	11.9

The purchaser has the option to purchase this sale as advertised or to purchase all species as Sold On Appraised Volume (SOAV).Harvesting the residual tops or whole tree chipping/grinding will not be

allowed if the sale is purchased as a scaled option.

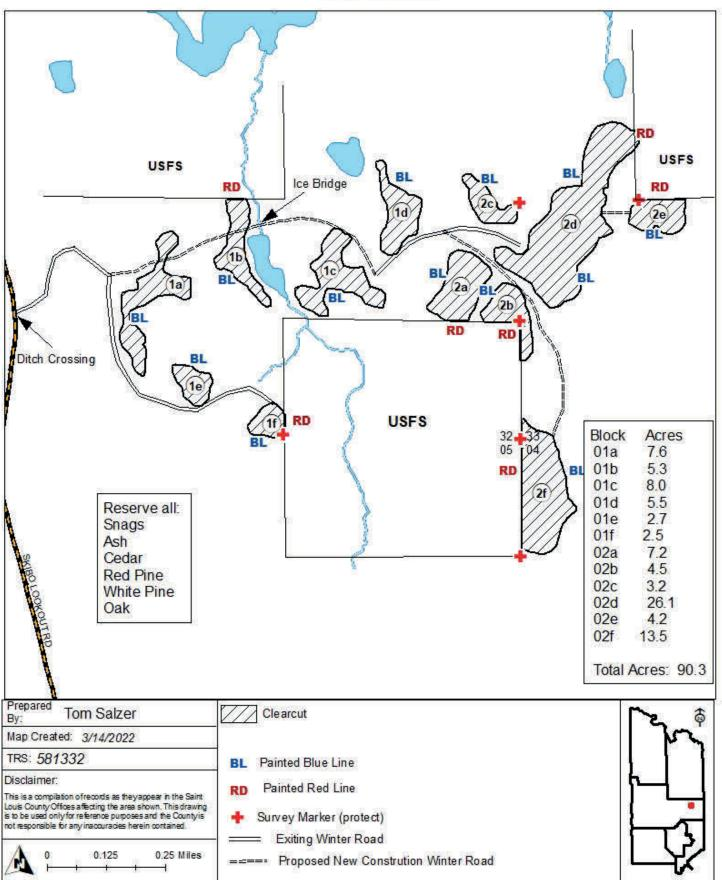
Access:

Entrance approach off Hwy #11 will need to be installed according to Public Works permit, requiring an 18 in. x 65 ft. culvert and fill. Culvert and fill will be supplied by the Land and Minerals Department. One ice bridge is also required.

Block		Operational Periods						
1&2		Frozen ground						
SOAV	Product		No Bid	Total Volume	Α	ppraised V	alue	Total Value
Total	For All Blocks	;						
	Aspen pulp	owood		631 Cords	@	\$17.67	=	\$11,149.77
	Balsam Fir	pulpwood		99 Cords	@	\$10.32	=	\$1,021.68
	Birch pulp	wood		322 Cords	@	\$5.04	=	\$1,622.88
	Red Maple	pulpwood		27 Cords	@	\$2.97	=	\$80.19
	Jack Pine p	oulpwood		130 Cords	@	\$16.48	=	\$2,142.40
	Black Sprue	ce pulpwood		230 Cords	@	\$17.41	=	\$4,004.30
	White Spru	ice pulpwood		88 Cords	@	\$14.45	=	\$1,271.60
	Tamarack p	pulpwood		96 Cords	@	\$3.33	=	\$319.68
				Т	otal	Appraised	Value:	\$21,612.50

Volume Per Block	Block 1	Block 2
Aspen pulpwood	183	448
Balsam Fir pulpwood	43	56
Birch pulpwood	210	112
Red Maple pulpwood	3	24
Jack Pine pulpwood	28	102
Black Spruce pulpwood	47	183
White Spruce pulpwood	59	29
Tamarack pulpwood	30	66

St. Louis County V22-581332





St. Louis County August 18, 2022 Timber Auction

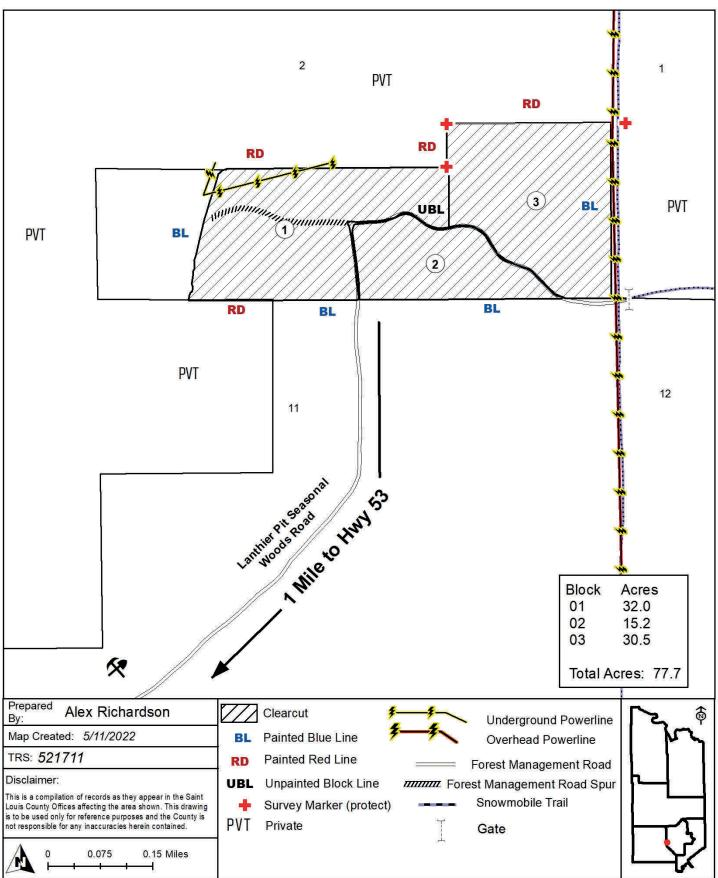


Tract #: 4	K22-521711			Sa	le Administrator: Alex	ander Richardso		
Pike Lake Area C19220081		al Appraised: ent Required:	\$20,855.37 \$3,128.31		Twp. 52N Rge. 17W Sec. 1			
Total Acres: 77.7		Expires:	4/15/2025		47° 0.519'	'N 92° 27.354' V		
Blocks: 3								
Species	Sticks	Dia.	Comments:					
Aspen	4.8	9.5	- No extensions	s will be allowed.				
Aspen-Largetooth	5.1	8.7		,	own down. The blow do			
Maple-Sugar	2.9	7.6			itial buyers are encoura	ged to visit and		
Balsam Fir	2.9	7.0	 inspect the site. This sale is in the second s	the Emerald Ash Borer	Ouarantine Area			
Maple-Red	2.3	7.8			Qualantine Area.			
Birch	3.2	7.6						
Block	Operationa	al Periods						
1, 2, 3	Frozen grou	und or Dry soil	after road restriction	ons are lifted				
SOAV Product			No Bid	Total Volume	Appraised Value	Total Value		
Total For All Blo	cks							

				• •		
Total I	For All Blocks					
SOAV	Ash pulpwood	20 Cords	@	\$3.00	=	\$60.00
	Aspen pulpwood	709 Cords	@	\$17.67	=	\$12,528.03
	Largetooth Aspen pulpwood	238 Cords	@	\$17.67	=	\$4,205.46
	Balm Of Gilead pulpwood	4 Cords	@	\$16.98	=	\$67.92
	Balsam Fir pulpwood	165 Cords	@	\$10.32	=	\$1,702.80
SOAV	Basswood pulpwood	68 Cords	@	\$4.34	=	\$295.12
SOAV	Birch pulpwood	74 Cords	@	\$5.04	=	\$372.96
SOAV	Yellow Birch pulpwood	32 Cords	@	\$5.04	=	\$161.28
	N.White Cedar pulpwood	6 Cords	@	\$1.41	=	\$8.46
SOAV	Elm pulpwood	4 Cords	@	\$2.97	=	\$11.88
SOAV	Ironwood pulpwood	2 Cords	@	\$2.97	=	\$5.94
SOAV	Red Maple pulpwood	82 Cords	@	\$2.97	=	\$243.54
SOAV	Sugar Maple pulpwood	162 Cords	@	\$3.41	=	\$552.42
SOAV	Burr Oak pulpwood	2 Cords	@	\$2.97	=	\$5.94
	Norway Pine pulpwood	2 Cords	@	\$29.92	=	\$59.84
	White Pine pulpwood	2 Cords	@	\$21.63	=	\$43.26
	Black Spruce pulpwood	2 Cords	@	\$17.41	=	\$34.82
	White Spruce pulpwood	32 Cords	@	\$14.45	=	\$462.40
	Tamarack pulpwood	10 Cords	@	\$3.33	=	\$33.30
		1	otal	Appraised	Value:	\$20,855.37

Volume Per Block	Block 1	Block 2	Block 3	Volume Per Block	Block 1	Block 2	Block 3
Ash pulpwood	10		10	Ironwood pulpwood	1		1
Aspen pulpwood	287	149	273	Red Maple pulpwood	37	9	36
Largetooth Aspen pulpwood	89	65	84	Sugar Maple pulpwood	80	6	76
Balm Of Gilead pulpwood	2		2	Burr Oak pulpwood	1		1
Balsam Fir pulpwood	61	46	58	Norway Pine pulpwood	1		1
Basswood pulpwood	34	2	32	White Pine pulpwood	1		1
Birch pulpwood	32	11	31	Black Spruce pulpwood	1		1
Yellow Birch pulpwood	10	12	10	White Spruce pulpwood	13	7	12
N. White Cedar pulpwood	3		3	Tamarack pulpwood	5		5
Elm pulpwood	2		2				

St. Louis County *K*22-521711





Ash

Maple-Sugar

Spruce-White

St. Louis County August 18, 2022 Timber Auction



Tract #: 5	B22-531212			Sale Administrator: Anna Earley	
Pike Lake Area	Tot	al Appraised:	\$14,119.10	T CON Dres 1014/ Cas 1 0 11 10	
C19220072	Down Payme	ent Required:	\$2,117.87	Twp. 53N Rge. 12W Sec. 1, 2, 11, 12	
Total Acres: 124.2		Expires:	4/15/2025	47° 5.818' N 91° 48.280' W	
Blocks: 3					
Species	Sticks	Dia.	Comments:		
Birch 3.9 10.8		- There is an outbreak of Spruce budworm infecting the conifer species on this sale. Only currently live trees were cruised.			
Balsam Fir 2.7 6.4					
Aspen	3.8	9.5	- This sale is in the Emerald Ash Borer Quarantine Area.		

Operational Periods:

3.3

3.0

4.4

8.8

7.8

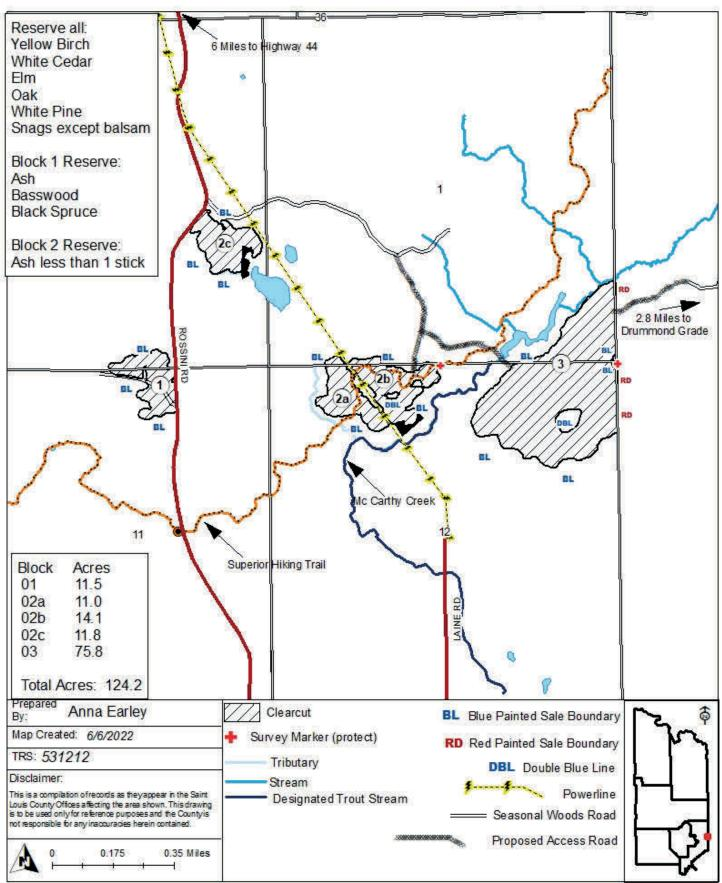
10.7

Block	Operational Periods						
1	Frozen ground or Dry soil after July 1st	Frozen ground or Dry soil after July 1st					
2 & 3	Frozen ground						
SOAV Product	No Bid	Total Volume	Appraised Value	Total Value			

Total For All Blocks				
Ash pulpwood	159 Cords	@ \$3.0	= 0	\$477.00
Aspen pulpwood	319 Cords	@ \$17.	67 =	\$5,636.73
Largetooth Aspen pulpwood	74 Cords	@ \$17.	67 =	\$1,307.58
Balsam Fir pulpwood	245 Cords	@ \$10.	32 =	\$2,528.40
Basswood pulpwood	21 Cords	@ \$4.3	4 =	\$91.14
Birch pulpwood	290 Cords	@ \$5.0	4 =	\$1,461.60
Red Maple pulpwood	79 Cords	@ \$2.9	7 =	\$234.63
Sugar Maple pulpwood	290 Cords	@ \$3. 4	1 =	\$988.90
Black Spruce pulpwood	2 Cords	@ \$17 .	41 =	\$34.82
White Spruce pulpwood	94 Cords	@ \$14.	45 =	\$1,358.30
	То	tal Appra	ised Value:	\$14,119.10

Volume Per Block	Block 1	Block 2	Block 3
Ash pulpwood		97	62
Aspen pulpwood	25	36	258
Largetooth Aspen pulpwood			74
Balsam Fir pulpwood	161	83	1
Basswood pulpwood	8		13
Birch pulpwood	18	175	97
Red Maple pulpwood		3	76
Sugar Maple pulpwood	15	95	180
Black Spruce pulpwood		2	
White Spruce pulpwood	3	91	

St. Louis County B22-531212





St. Louis County August 18, 2022 Timber Auction



Sales Package

ELECCION MENSOR				
Tract #: 6	V22-561731			Sale Administrator: John Muhich
Virginia Area	Tota	al Appraised:	\$9,907.31	Twp. 55N Rge. 17W Sec. 32 and Twp. 56N Rge. 17W
C19220069	Down Payme	nt Required:	\$1,486.10	Sec. 31
Total Acres: 61		Expires:	4/15/2025	47° 17.349' N 92° 32.615' W
Blocks: 3				
Species	Sticks	Dia.	Comments:	
Aspen	5.7	14.3	 The purchaser 	has the option to purchase this sale as advertised or to

purchase all species as Sold On Appraised Volume (SOAV).

- Harvesting the residual tops or whole tree chipping/grinding will not be allowed if the sale is purchased as a scaled option.

Access:

Balsam Fir

Maple-Red

Tamarack

Ash

Birch

3.8

4.4

4.1

5.1

3.6

State DNR Winter Access Permit 144-18-2403 is part of the timber sale contract, as per Harvest Provisions.

10.0

11.0

7.9

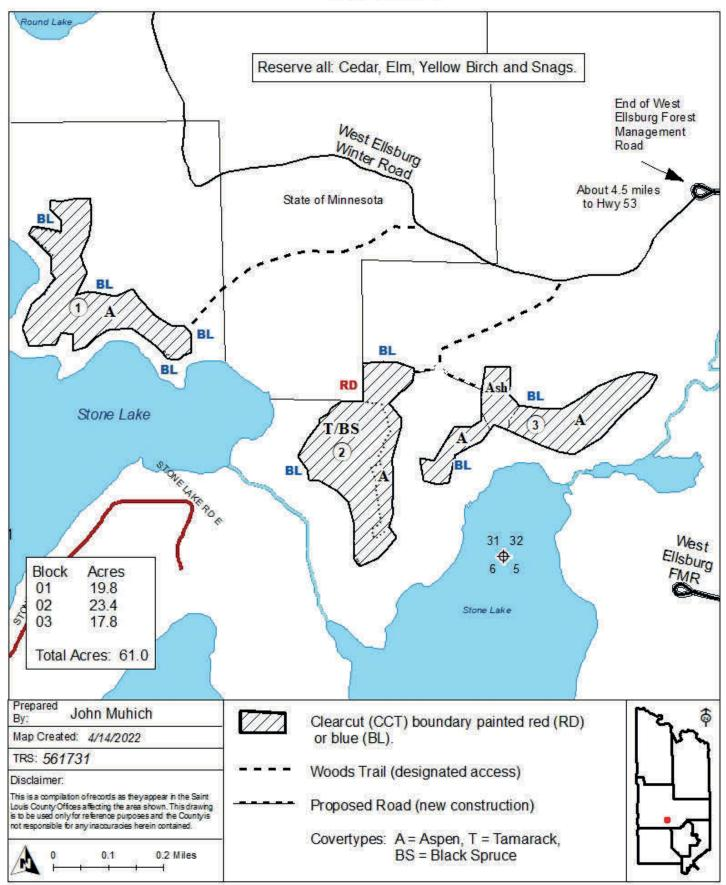
10.9

10.0

Block		Operational Periods						
1, 2 and 3		Frozen ground						
SOAV	Product		No Bid	Total Volume	A	ppraised V	alue	Total Value
Total F	or All Blocks	;						
	Ash pulpw	ood		154 Cords	@	\$2.70	=	\$415.80
	Aspen pulp	owood		343 Cords	@	\$15.90	=	\$5,453.70
	Balm Of Gilead pulpwood			4 Cords	@	\$15.28	=	\$61.12
	Balsam Fir	pulpwood		234 Cords	@	\$9.29	=	\$2,173.86
	Birch pulp	wood		82 Cords	@	\$4.54	=	\$372.28
	Red Maple	pulpwood		121 Cords	@	\$2.67	=	\$323.07
	Black Spru	ce pulpwood		44 Cords	@	\$15.67	=	\$689.48
	White Spru	ice pulpwood		10 Cords	@	\$13.00	=	\$130.00
	Tamarack J	pulpwood		96 Cords	@	\$3.00	=	\$288.00
				Т	otal	Appraised	Value:	\$9,907.31

Volume Per Block	Block 1	Block 2	Block 3
Ash pulpwood	18	11	125
Aspen pulpwood	146	96	101
Balm Of Gilead pulpwood			4
Balsam Fir pulpwood	82	40	112
Birch pulpwood	37	32	13
Red Maple pulpwood	98	8	15
Black Spruce pulpwood		44	
White Spruce pulpwood	7		3
Tamarack pulpwood		96	

St. Louis County V22-561731





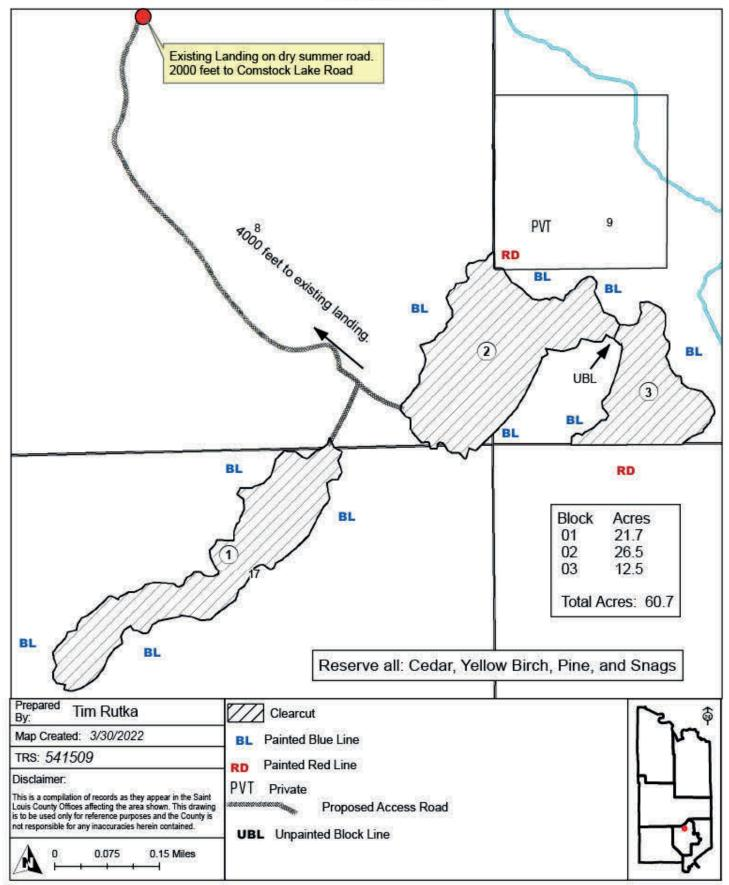
St. Louis County August 18, 2022 Timber Auction



Tract #: 7		K22-541509						Sale A	dminist	rator: Tim Rutka
Pike Lake Ar C19220082	rea		al Appraised: ent Required:	\$17,196.21 \$2,579.43			Twp. 541	N Rge. 1	5W Sec. 8, 9, 17	
Total Acres: Blocks: 3	60.7		Expires:	4/15/2025				47° ⁻	10.151' M	N 92° 15.675' W
Species		Sticks	Dia.	Comment	s:					
Aspen		4.2	12.8	- Harvesti	ng the residu	ual tops or who	le tr	ee chipping/	/grinding	will not be
Birch		3.8	10.9		5	urchased as a s			5 5	
Balsam Fir		4.3	12.0			e option to pu				sed or to
Spruce-Black		4.3	11.3			s Sold On Appr		-		to the sale area
Spruce-White	e	5.3	16.2			ocked to the sa				to the sale area
Balm Of Gilea	ad	3.8	10.8							
Block		Operation	al Periods							
1, 2, 3		Frozen gro	und							
SOAV	Product			No Bid	т	otal Volume	A	ppraised Va	alue	Total Value
Total Fo	or All Bloc	:ks								
	Aspen p	ulpwood				822 Cords	@	\$17.67	=	\$14,524.74
	Balm Of	Gilead pulpwo	bod			23 Cords	@	\$16.98	=	\$390.54
	Balsam F	ir pulpwood				77 Cords	@	\$10.32	=	\$794.64
SOAV	Birch pu	lpwood				89 Cords	@	\$5.04	=	\$448.56
SOAV	Red Map	le pulpwood				10 Cords	@	\$2.97	=	\$29.70
	Black Sp	ruce pulpwoo	d			33 Cords	@	\$17.41	=	\$574.53
	White Sp	oruce pulp & b	olts			30 Cords	@	\$14.45	=	\$433.50
						Т	otal	Appraised	Value:	\$17,196.21
Volu	ume Per	Block	Block 1	Block 2	Block 3					

Volume Per Block	Block 1	Block 2	Block 3
Aspen pulpwood	241	461	120
Balm Of Gilead pulpwood	17		6
Balsam Fir pulpwood	30	21	26
Birch pulpwood	61	18	10
Red Maple pulpwood		5	5
Black Spruce pulpwood		6	27
White Spruce pulp & bolts	23		7

St. Louis County K22-541509





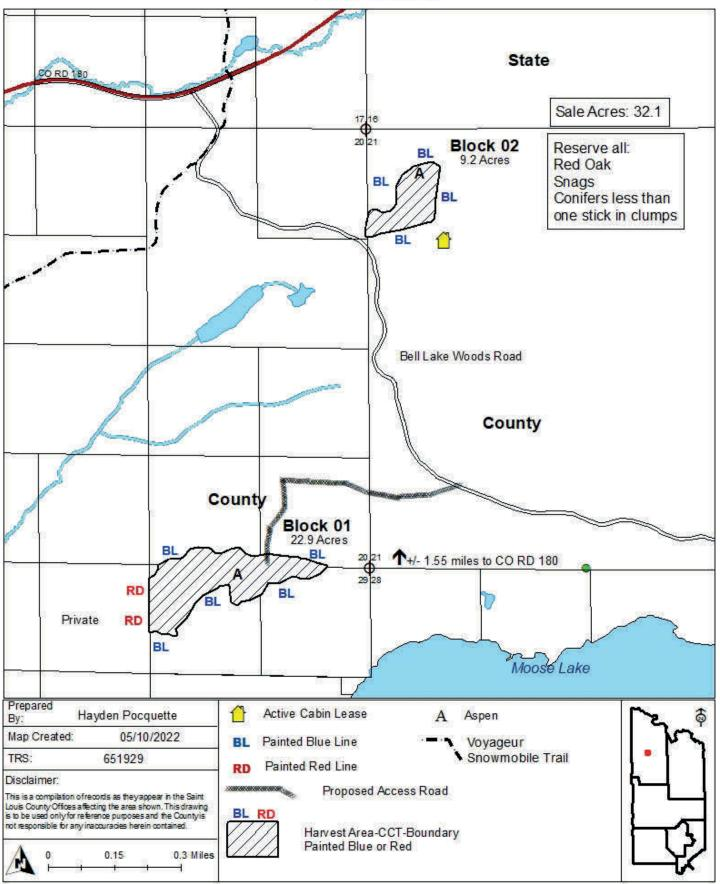
St. Louis County August 18, 2022 Timber Auction



Tract #: 8		C22-651929				Sale Adminis	trator: Ha	yden Pocquette
Virginia A		Total Appraised:		\$8,713.27		Twp. 65N	Rge. 19W	Sec. 20, 21, 29
C1922006		Down Paym	ent Required:	\$1,306.99			0° E 004' N	0.000 40 0.701 14
Total Acre	S: 32.1		Expires:	4/15/2025		40	5.804 N	l 92° 48.276' W
Blocks: 2								
Species		Sticks	Dia.	Comments	5:			
Aspen		4.8	10.6	Harvesting	the residual tops or whole	tree chipping	grinding w	vill not be
Maple-Red		2.5	7.4	allowed.				
Balsam Fir		1.8	6.5	All species	will be scaled.			
Ash		3.5	9.7					
Spruce-Bla	ck	3.8	10.6					
Block		Operation	al Periods					
1 and 2		Frozen gro	ound or Dry soil	after July 1st				
SOAV	Product			No Bid	Total Volume	Appraised	Value	Total Value
Total	For All Bloc	cks						
	Ash pulp	wood			104 Cords	@ \$3.00	=	\$312.00
	Aspen p	ulpwood			342 Cords	@ \$17.67	=	\$6,043.14
	Balsam F	ir pulpwood			109 Cords	@ \$10.32	=	\$1,124.88
	Red Map	ole pulpwood			128 Cords	@ \$2.97	=	\$380.16
	Black Sp	ruce pulpwoo	d		49 Cords	@ \$17.41	=	\$853.09
					T	otal Appraised	d Value:	\$8,713.27
Vo	olume Per	Block	Block 1	Block 2				
Ash pulpv			104					
			101					

Ash pulpwood	104	
Aspen pulpwood	165	177
Balsam Fir pulpwood	77	32
Red Maple pulpwood	113	15
Black Spruce pulpwood		49

St. Louis County C22-651929





St. Louis County August 18, 2022 Timber Auction

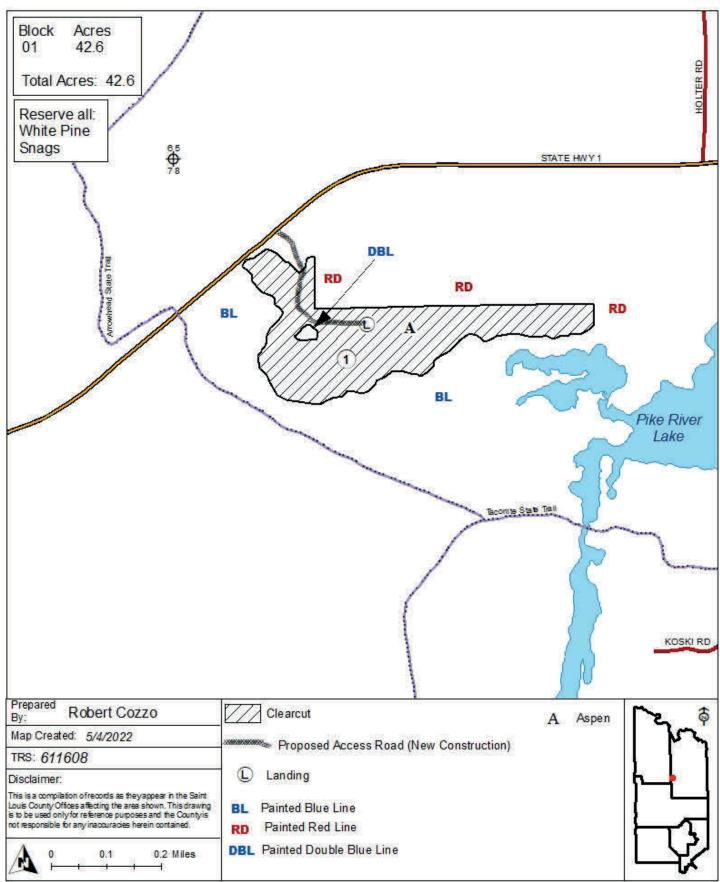


Sales Package

				国際教育学会会の				
Tract #: 9	E22-611608			Sale Administrator: Robert Cozzo				
Virginia Area	Tota	al Appraised:	\$10,362.96	Twp. 61N Rge. 16W Sec. 8				
C19220066	Down Payme	ent Required:	\$1,554.44					
Total Acres: 42.6	2.6 Expires:		4/15/2025	47° 46.939' N 92° 24.470' W				
Blocks: 1								
Species	Sticks	Dia.	Comments:					
Aspen	3.8	8.0	- The purchaser has the opt	tion to purchase this sale as advertised or to				
Balsam Fir	2.3	6.3		l On Appraised Volume (SOAV).				
Ash	3.5	8.0	3	ps or whole tree chipping/grinding will not be				
Spruce-White	5.0	10.0	allowed if the sale is purchased as a scaled option. - A minimum of \$1,000 of the down payment will be retained and					
Spruce-Black	3.0	6.0	held until the satisfactory completion of the contract.					
Maple-Red	2.7	6.7	- This sale does not meet our cruising error standards. Please talk to the Sale					
			Administrator for more info	ormation.				

Block Operational Periods									
1		Frozen ground or Dry soil after July 1st							
SOAV	Product	I	No Bid	Total Volume	A	Appraised V	alue	Total Value	
Total	For All Block	(S							
	Ash pulpv	vood		3 Cords	@	\$3.00	=	\$9.00	
	Aspen pul	lpwood		533 Cords	@	\$17.67	=	\$9,418.11	
	Balsam Fi	r pulpwood		72 Cords	@	\$10.32	=	\$743.04	
	Birch pulp	boowd		4 Cords	@	\$5.04	=	\$20.16	
	Red Maple	e pulpwood		5 Cords	@	\$2.97	=	\$14.85	
	Black Spru	uce pulpwood		6 Cords	@	\$17.41	=	\$104.46	
	White Spr	uce pulpwood		3 Cords	@	\$14.45	=	\$43.35	
	Tamarack	pulpwood		3 Cords	@	\$3.33	=	\$9.99	
				T	otal	Appraised	Value:	\$10,362.96	

St. Louis County E22-611608



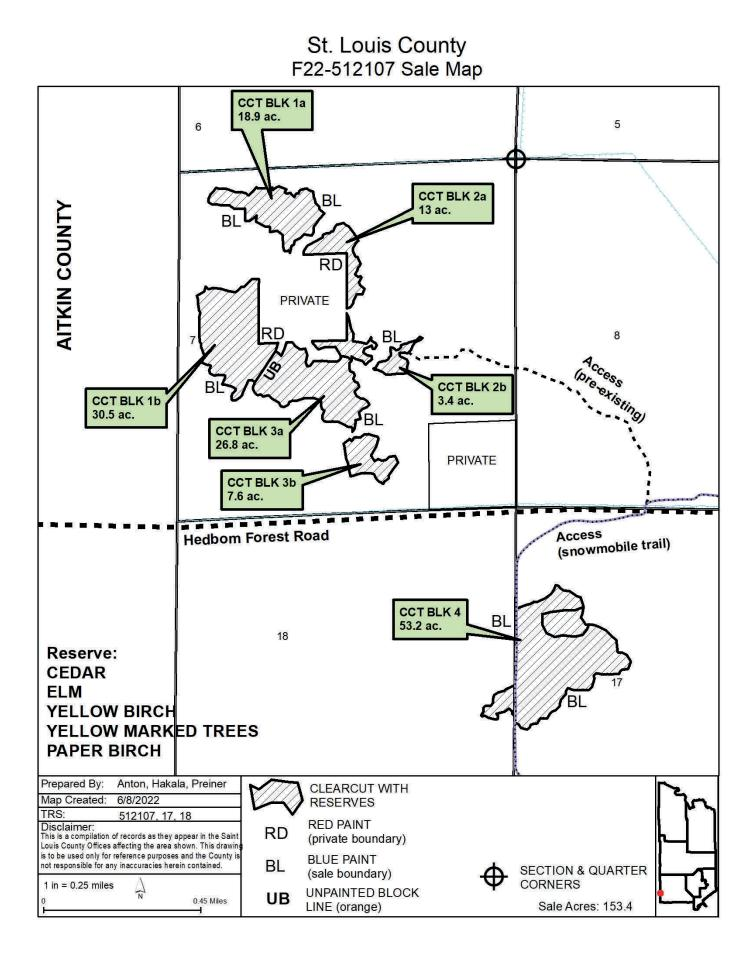


St. Louis County August 18, 2022 Timber Auction



Tract #: 10		F22-512107					Sale Admi	inistrato	r: Daniel Preine
Pike Lake AreaTotal AppraisedC19220078Down Payment Required						Twp. 51N	Rge. 21	W Sec. 7, 17, 18	
Total Acres Blocks: 4	: 153.4		Expires:	es: 4/15/2025		46° 54.834' N 93° 2.77			N 93° 2.774' W
Species		Sticks	Dia.	Comments:					
Tamarack		4.7	9.2	-Dead Tamarac	k will be charged for a	at the	e sold price a	and it wil	l not be charged
Spruce-Blac	k	3.9	8.1	for if not utilize					
Aspen		5.1	10.3	-No extensions	will be allowed.				
Ash		4.2	11.3						
Maple-Suga	ar	3.6	11.7						
Balsam Fir		4.0	8.9						
Block		Operationa	l Periods						
All		Frozen grou	nd						
SOAV	Product			No Bid	Total Volume	A	ppraised V	alue	Total Value
Total F	or All Blo	cks							
	Ash pul	pwood			85 Cords	@	\$3.00	=	\$255.00
	Aspen p	ulpwood			190 Cords	@	\$17.67	=	\$3,357.30
	Balsam	Fir pulpwood			28 Cords	@	\$10.32	=	\$288.9
	Basswoo	od pulpwood			4 Cords	@	\$4.34	=	\$17.3
	Red Ma	ple pulpwood			15 Cords	@	\$2.97	=	\$44.5
	Sugar N	laple pulpwood			42 Cords	@	\$3.41	=	\$143.2
	Black Sp	oruce pulpwood			290 Cords	@	\$12.00	=	\$3,480.0
	Tamara	ck pulpwood			2339 Cords	@	\$0.50	=	\$1,169.5
					т	otal	Appraised	Value:	\$8,755.89

Volume Per Block	Block 1	Block 2	Block 3	Block 4
Ash pulpwood	2	81	2	
Aspen pulpwood		190		
Balsam Fir pulpwood		28		
Basswood pulpwood		4		
Red Maple pulpwood		15		
Sugar Maple pulpwood		42		
Black Spruce pulpwood	87		32	171
Tamarack pulpwood	1080		694	565



This page intentionally left blank.

Round B Tracts 11-21

*contracts purchased in this round are deemed non-transferable and cannot be reassigned.



St. Louis County August 18, 2022 Timber Auction



Sales Package

Species	Sticke	Comments:	
Blocks: 4			
Total Acres: 143	Expires:	4/15/2025	47° 31.750' N 91° 54.790' W
C19220070	Down Payment Required:	\$3,237.00	Twp. 501 Kge. 12W Sec. 0, 7
Virginia Area	Total Appraised:	\$21,580.01	Twp. 58N Rge. 12W Sec. 6, 7
Tract #: 11	V22-581207		Sale Administrator: John Muhich

Species	Sticks	Dia.
Birch	3.8	11.5
Balsam Fir	3.0	8.6
Aspen	5.0	13.9
Spruce-Black	4.3	8.8
Maple-Red	2.8	9.3
Spruce-White	4.7	12.7

Comments:

- Harvesting the tops or whole tree chipping/grinding will not be allowed if the sale is purchased as a scaled option.

- The purchaser has the option to purchase this sale as advertised or to purchase all species as Sold on Appraised Volume (SOAV).

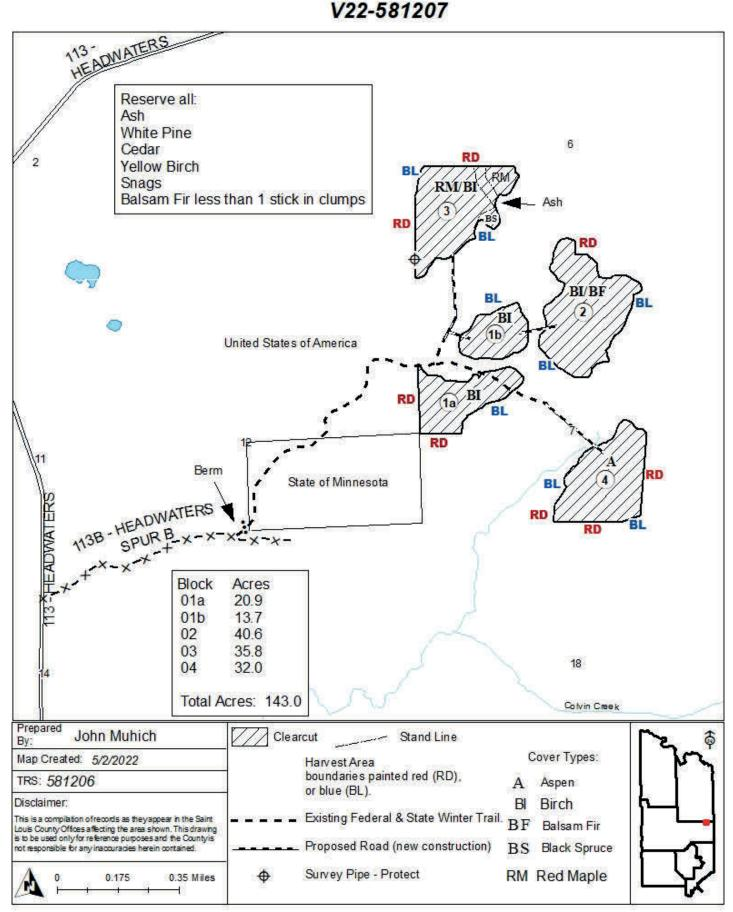
Access:

The purchaser will be required to secure a Road Use Permit from the USFS Laurentian Ranger District in Aurora, MN. The Road Use Permit will involve road toll fees or a maintenance agreement. Fed Special Use Permit LAC1601, which expires 12/31/2026, requires blocking the road with a berm after harvesting is completed (see Harvest Provisions). State Access Permit 14-18-2406 expires 4/15/2026.

Block		Operational Periods						
All		Frozen ground						
SOAV	Product		No Bid	Total Volume	Α	ppraised V	alue	Total Value
Total	For All Block	s						
	Aspen pul	pwood		332 Cords	@	\$14.14	=	\$4,694.48
	Balsam Fir	[,] pulpwood		488 Cords	@	\$8.26	=	\$4,030.88
	Birch pulp	wood		702 Cords	@	\$4.03	=	\$2,829.06
	Red Maple	e pulpwood		362 Cords	@	\$2.37	=	\$857.94
	Jack Pine	pulpwood		121 Cords	@	\$13.19	=	\$1,595.99
	Black Spru	ice pulpwood		282 Cords	@	\$13.93	=	\$3,928.26
	White Spr	uce pulpwood		293 Cords	@	\$11.56	=	\$3,387.08
	Tamarack	pulpwood		96 Cords	@	\$2.67	=	\$256.32
				т	otal	Appraised	Value:	\$21,580.01

Volume Per Block	Block 1	Block 2	Block 3	Block 4
Aspen pulpwood	77	78	50	127
Balsam Fir pulpwood	207	165	20	96
Birch pulpwood	301	110	190	101
Red Maple pulpwood	45	19	292	6
Jack Pine pulpwood				121
Black Spruce pulpwood	40	80	49	113
White Spruce pulpwood	95	62	22	114
Tamarack pulpwood		31	3	62

St. Louis County V22-581207





St. Louis County August 18, 2022 Timber Auction



Sales Package

				■ 6673702 2 -439	
Tract #: 12	V22-551506			Sale Administrator: Kyle Andrews	
Virginia Area			\$38,361.57	Two FEN Day 4FM/ Con C	
C19220067			\$5,754.24	Twp. 55N Rge. 15W Sec. 6	
Total Acres: 99.4	Expires:		4/15/2025	47° 16.679' N 92° 17.599' W	
Blocks: 2					
			7		
Species	Sticks	Dia.	Comments:		
Aspen 5.4 11.9		- The purchaser has the op	The purchaser has the option to purchase this sale as advertised or to		

Birch		3.4	8.1	purcha
	Balsam Fir	3.8	9.2	- Harve allowe
	Spruce-Black	3.7	7.1	anowe
	Spruce-White	4.9	12.1	

3.3

The purchaser has the option to purchase this sale as advertised or to purchase all species as Sold On Appraised Volume (SOAV).
Harvesting the residual tops or whole tree chipping/grinding will not be allowed if the sale is purchased as a scaled option.

Access:

Pine-Jack

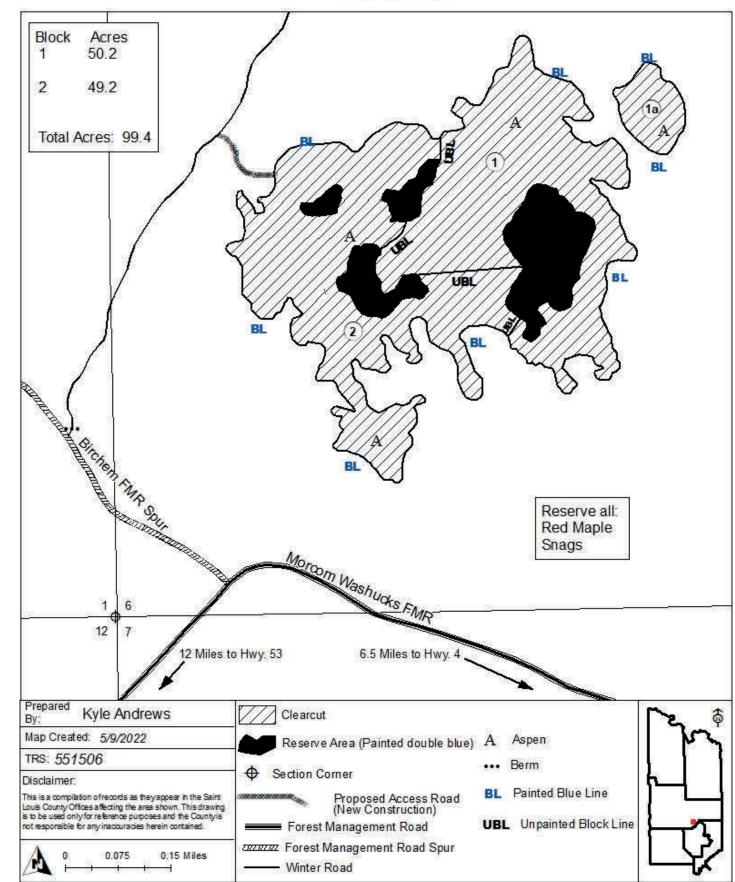
Purchaser will need to replace the berm on the access road after sale completion.

11.0

Block		Operational Periods						
1, 2		Frozen ground						
SOAV	Product		No Bid	Total Volume	F	Appraised V	alue	Total Value
Total	For All Blocks	S						
	Aspen pul	pwood		1987 Cords	@	\$17.67	=	\$35,110.29
	Balsam Fir	pulpwood		62 Cords	@	\$10.32	=	\$639.84
	Birch pulp	wood		172 Cords	@	\$5.04	=	\$866.88
	Jack Pine p	pulpwood		19 Cords	@	\$16.48	=	\$313.12
	Black Spru	ice pulpwood		54 Cords	@	\$17.41	=	\$940.14
	White Spru	uce pulpwood		34 Cords	@	\$14.45	=	\$491.30
				T	otal	Appraised	Value:	\$38,361.57

Volume Per Block	Block 1	Block 2
Aspen pulpwood	1039	948
Balsam Fir pulpwood	39	23
Birch pulpwood	90	82
Jack Pine pulpwood	19	
Black Spruce pulpwood	50	4
White Spruce pulpwood	22	12

St. Louis County V22-551506





St. Louis County August 18, 2022 Timber Auction



Sales Package

Tract #: 13	F22-511827			Sale Administrator: Mark Baker	
Pike Lake Area C19220077 Total Acres: 105.7 Blocks: 2		al Appraised: ent Required: Expires:		Twp. 51N Rge. 18W Sec. 27, 28 46° 52.714' N 92° 37.016' W	
Species	Sticks	Dia.	Comments:		
Aspen 4.9 10.7 Maple-Red 3.6 9.4		- The purchaser has the option to purchase this sale as advertised or to purchase all species as Sold On Appraised Volume (SOAV).			

- Harvesting the residual tops or whole tree chipping/grinding will not be allowed if the sale is purchased as a scaled option.

Balm Of Gilead Access:

Spruce-Black

Spruce-White

Guaranteed access is via an old woods trail off Eklund Road, then down the powerline and near a snowmobile trail.

Block		Operational Periods						
All		Frozen ground						
SOAV	Product		No Bid	Total Volume	F	Appraised V	alue	Total Value
Total	For All Block	S						
	Aspen pul	pwood		1317 Cords	@	\$17.67	=	\$23,271.39
	Balm Of G	ilead pulpwood		64 Cords	@	\$16.98	=	\$1,086.72
SOAV	Red Maple	e pulpwood		771 Cords	@	\$2.97	=	\$2,289.87
	Black Spru	ice pulpwood		65 Cords	@	\$17.41	=	\$1,131.65
	White Spre	uce pulp & bolts		60 Cords	@	\$14.45	=	\$867.00
				Т	otal	Appraised	Value:	\$28,646.63

Volume Per Block	Block 1	Block 2
Aspen pulpwood	534	783
Balm Of Gilead pulpwood	32	32
Red Maple pulpwood	534	237
Black Spruce pulpwood	16	49
White Spruce pulp & bolts	6	54

4.3

5.6

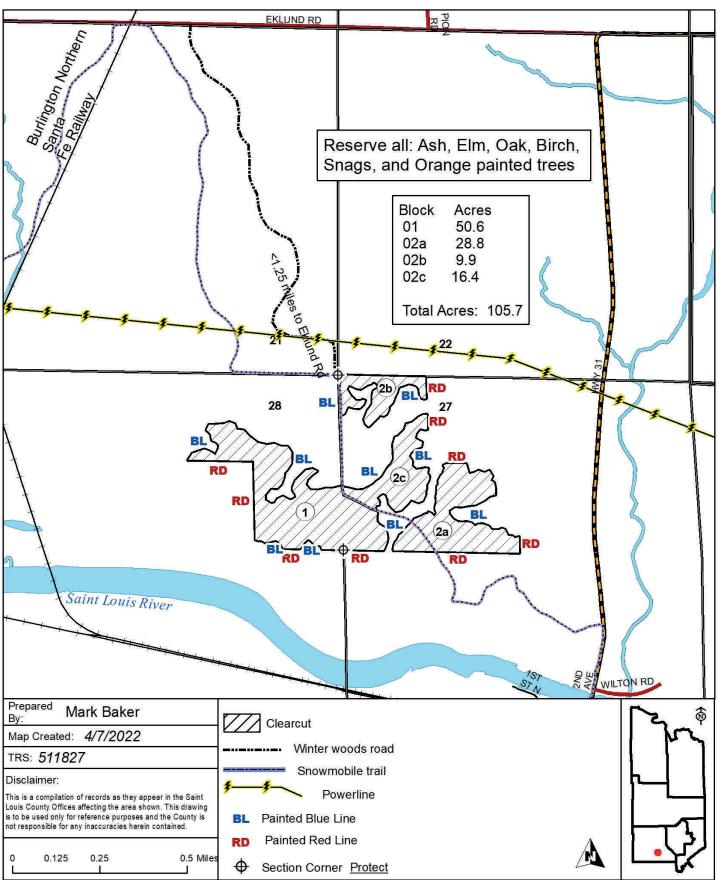
3.9

9.3

16.1

7.0

St. Louis County F22-511827





St. Louis County August 18, 2022 Timber Auction



Sales Package

LEI VOIN DESERVATIV						
Tract #: 14	E22-611523			Sale Administrator: James Simons		
Virginia Area C19220065 Total Acres: 67.9		al Appraised: ent Required: Expires:		Twp. 61N Rge. 15W Sec. 23, 26, 27 47° 44.438' N 92° 13.045' W		
Blocks: 2						
Species	Sticks	Dia.	Comments:			
Aspen	4.0	7.8	- The purchaser has the option to purchase this sale as advertised			
Birch	3.8	8.5	purchase all species as Sold On Appraised Volume (SOAV).			

- Harvesting the residual tops or whole tree chipping/grinding will not be allowed if the sale is purchased as a scaled option.

Access:

Balsam Fir

Kugler Forest Management Road

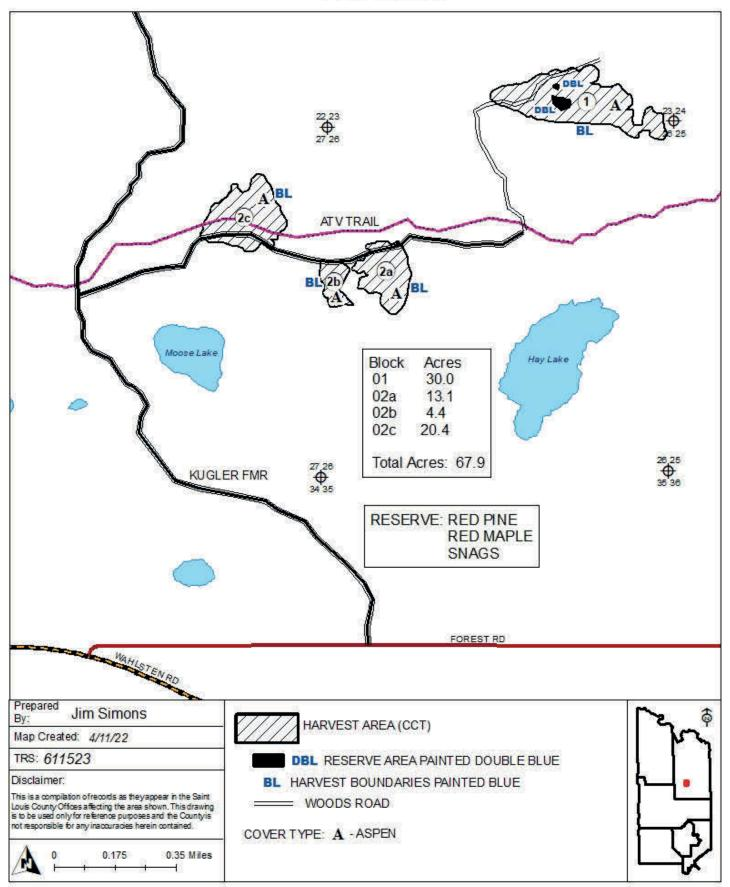
3.2

Block		Operational Periods						
All		Frozen ground or Dry soil after July 1	st					
SOAV	Product	No I	Bid	Total Volume	A	ppraised V	/alue	Total Value
Total	For All Block	S						
	Aspen pul	pwood		1406 Cords	@	\$17.67	=	\$24,844.02
	Balsam Fir	pulpwood		20 Cords	@	\$10.32	=	\$206.40
	Birch pulp	wood		36 Cords	@	\$5.04	=	\$181.44
				Т	otal	Appraised	Value:	\$25,231.86

Volume Per Block	Block 1	Block 2
Aspen pulpwood	617	789
Balsam Fir pulpwood	6	14
Birch pulpwood	5	31

7.7

St. Louis County E22-611523





St. Louis County August 18, 2022 Timber Auction



Sales Package

Tract #: 15	B22-541314			
Pike Lake Area C19220074				
Total Acres: 46.5			4/15/2025	
Blocks: 1			- -	
Species	Sticks	Dia.		
Aspen	5.9	12.9		
Birch	3.6	10.8		
Spruce-Black	3.5	6.9		
			-	

Spruce-White Access:

Balsam Fir

2.8

6.0

7.1

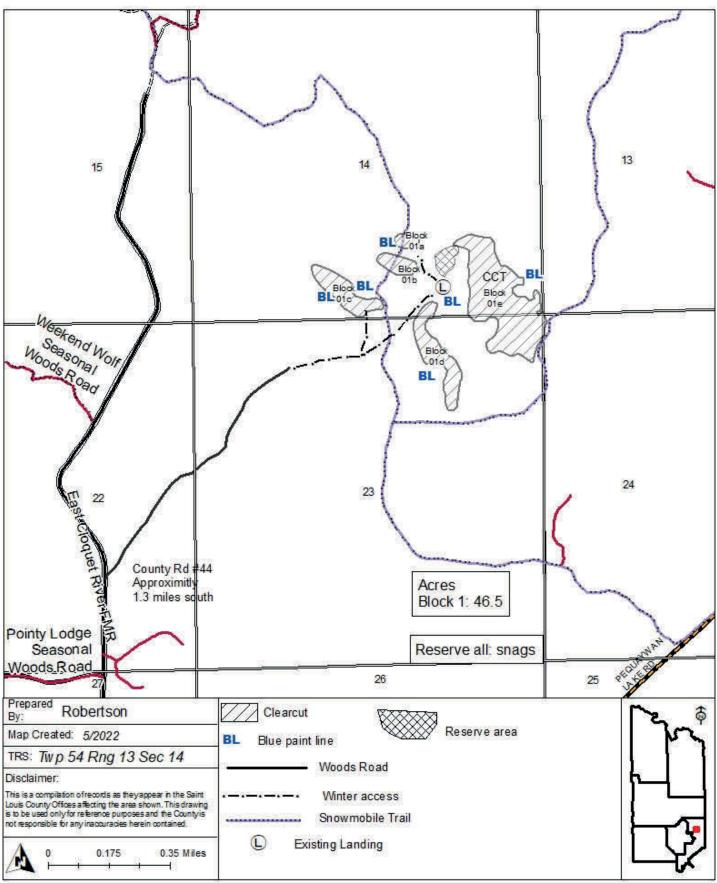
14.5

From the intersection of County Road #44 and East Cloquet Forest Management Road drive north on the forest management road 1.3 miles. There will be a woods road going northeast. Follow this woods road approximately 1,320 feet. After this point successful bidder will need to establish new winter road into the sale area.

Block		Operational Periods						
1		Frozen ground						
SOAV	Product		No Bid	Total Volume	Α	ppraised V	alue	Total Value
Total	For All Block	S						
	Aspen pul	p & bolts		1121 Cords	@	\$19.44	=	\$21,792.24
	Balsam Fi	r pulp & bolts		33 Cords	@	\$11.35	=	\$374.55
	Birch pulp	e & bolts		99 Cords	@	\$5.54	=	\$548.46
	Black Spru	uce pulp & bolts		104 Cords	@	\$19.15	=	\$1,991.60
	White Spr	uce pulp & bolts		7 Cords	@	\$15.90	=	\$111.30
				Т	otal	Appraised	Value:	\$24,818.15

St. Louis County

B22-541314





St. Louis County August 18, 2022 Timber Auction



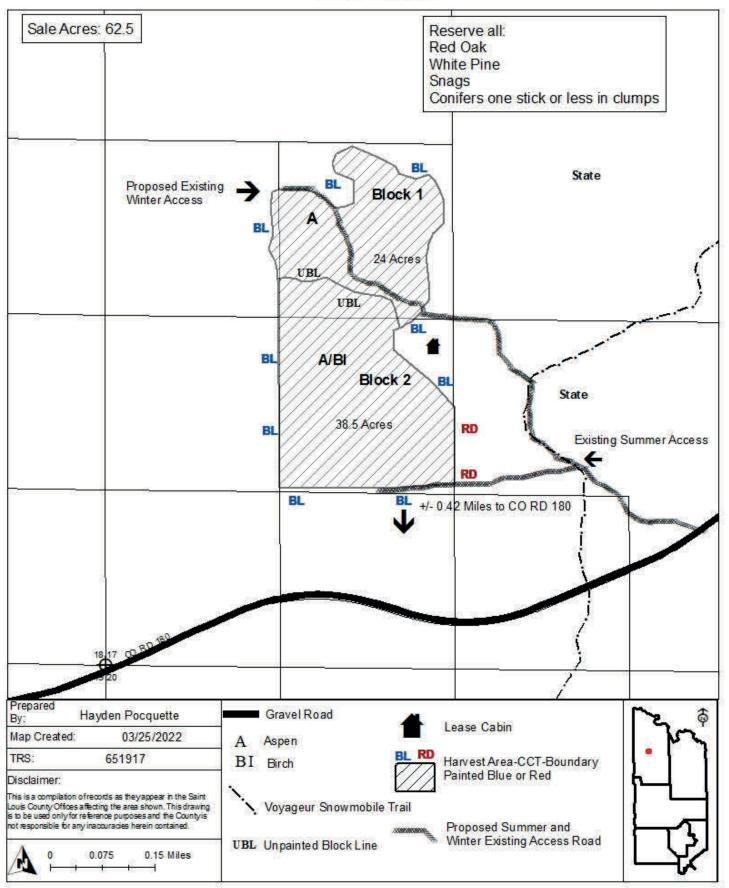
Sales Package

Tract #: 16	C22-651917				Sale Administrator: H	layden Pocquett	
Virginia Area C19220062 Total Acres: 62.5 Blocks: 2		al Appraised: ent Required: Expires:	\$20,019.23 \$3,002.88 4/15/2025			Rge. 19W Sec. 1 N 92° 48.814' \	
Species	Sticks	Dia.	Comments:				
Aspen	4.2	9.1	- Harvesting the	e residual tops or who	le tree chipping/grindin	g will not be	
Balsam Fir	2.0	6.7	allowed. - All species will be scaled.				
Birch	2.8	7.4					
Maple-Red	2.3	6.8					
Pine-Norway	3.7	12.7					
Ash	3.6	7.3					
Block	Operationa	al Periods					
1	Frozen grou	und					
2	Frozen grou	und or Dry soil	after July 1st				
SOAV Product			No Bid	Total Volume	Appraised Value	Total Value	

Total For All Blocks			
Ash pulpwood	28 Cords @	\$3.00 =	\$84.00
Aspen pulpwood	903 Cords @	\$17.67 =	\$15,956.01
Balsam Fir pulpwood	116 Cords @	\$10.32 =	\$1,197.12
Birch pulpwood	104 Cords @	\$5.04 =	\$524.16
Red Maple pulpwood	79 Cords @	\$2.97 =	\$234.63
Jack Pine pulpwood	3 Cords @	\$16.48 =	\$49.44
Norway Pine pulpwood	51 Cords @	\$29.92 =	\$1,525.92
White Spruce pulpwood	31 Cords @	\$14.45 =	\$447.95
	Tota	: \$20,019.23	

Volume Per Block	Block 1	Block 2
Ash pulpwood	28	
Aspen pulpwood	532	371
Balsam Fir pulpwood	12	104
Birch pulpwood	19	85
Red Maple pulpwood	13	66
Jack Pine pulpwood		3
Norway Pine pulpwood		51
White Spruce pulpwood		31

St. Louis County C22-651917





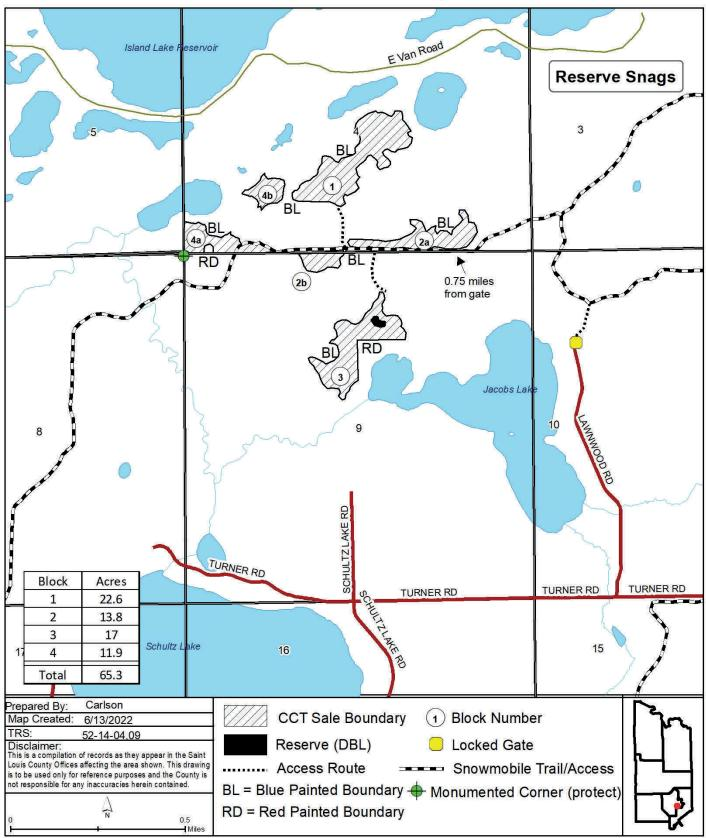


Sales Package

	ŝ/								
Tract #: 17		K22-521404					Sale Adr	ministrat	or: Josh Carlson
Pike Lake <i>A</i> C19220080		Tota Down Payme	l Appraised: nt Required:	\$7,539.85 \$1,130.98			Twp. 52N Rge. 14W		
Fotal Acres Blocks: 4	s: 65.3		Expires:	4/15/2025			47	7° 0.670'	N 92° 7.376' V
Species		Sticks	Dia.]					
• Spruce-Blac	ck	3.5	6.6	-					
Maple-Red		3.0	8.5	-					
Birch		3.8	9.7						
Balsam Fir		3.3	9.2						
Tamarack		5.0	10.0						
Maple-Suga	ar	4.0	17.0						
Sale is acc Block	cessed utili	izing the snowmo							
1, 2, 3, 4		Frozen grou	nd						
SOAV	Product			No Bid	Total Volume	Α	Appraised Va	alue	Total Value
Total F	or All Blo	cks							
	Aspen p	ulp & bolts			4 Cords	@	\$17.67	=	\$70.68
	Balm Of	Gilead pulpwo	od		3 Cords	@	\$16.98	=	\$50.94
	Balsam	Fir pulpwood			13 Cords	@	\$8.26	=	\$107.38
SOAV	Birch pu	Ipwood			145 Cords	@	\$5.04	=	\$730.80
SOAV	Red Ma	ple pulpwood			134 Cords	@	\$2.97	=	\$397.98
SOAV	Sugar M	laple pulpwood			2 Cords	@	\$3.41	=	\$6.82
	Black Sp	oruce pulp & bo	lts		686 Cords	@	\$9.00	=	\$6,174.00
	Tamarao	ck pulpwood			5 Cords	@	\$0.25	=	\$1.25

Volume Per Block	Block 1	Block 2	Block 3	Block 4
Aspen pulp & bolts			4	
Balm Of Gilead pulpwood				3
Balsam Fir pulpwood			4	9
Birch pulpwood			86	59
Red Maple pulpwood			81	53
Sugar Maple pulpwood				2
Black Spruce pulp & bolts	441	245		
Tamarack pulpwood	5			

St. Louis County K22-521404 Sale Map





St. Louis County August 18, 2022 Timber Auction



Sales Package

B22-531314			Sale Administrator: Drake Schroeder			
			Twp. 53N Rge. 13W Sec. 13, 14, 23			
	Expires:	4/15/2025	47° 4.476' N 91° 56.905' W			
Sticks	Dia.	Comments:				
3.4	11.1	- Access to the harvest area must use the Brush-K-Bob Road as depicted o				
Birch 4.9 12.5		sale map.				
6.0	13.2	 No operations will be allo Memorial Day and Labor Day 	wed on Block 1 before 7 am or after 7 pm between			
	Tot. Down Payme Sticks 3.4	Total Appraised:Down Payment Required:Expires:Sticks3.411.1	Total Appraised: \$4,730.00Down Payment Required:\$709.50Expires:4/15/2025SticksDia.3.411.1- Access to the harvest area			

- No skidding permitted. All timber must be removed with a forwarder.

Operational Periods:

Aspen

Balsam Fir

5.1

1.7

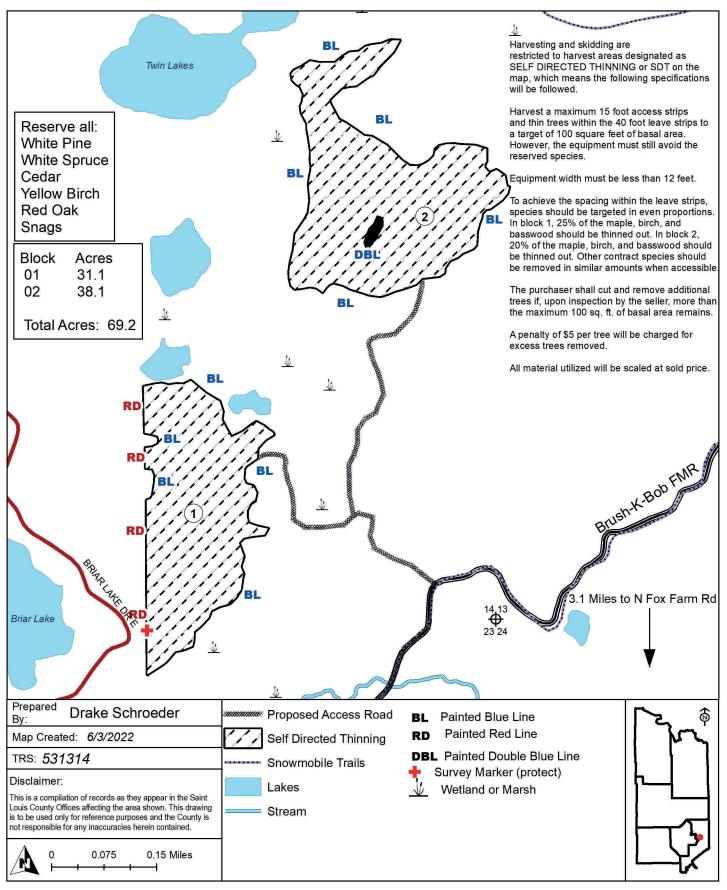
13.7

5.7

Block		Operational Periods						
1, 2		Frozen ground or Dry soil af	ter July 1st					
SOAV	Product		No Bid	Total Volume	Α	ppraised V	alue	Total Value
Total	For All Blocks							
	Ash pulpwo	bod		30 Cords	@	\$5.00	=	\$150.00
	Aspen pulp	wood		20 Cords	@	\$5.00	=	\$100.00
	Balsam Fir	pulpwood		3 Cords	@	\$5.00	=	\$15.00
	Basswood	pulpwood		162 Cords	@	\$5.00	=	\$810.00
	Birch pulpv	vood		205 Cords	@	\$5.00	=	\$1,025.00
	Red Maple	pulpwood		2 Cords	@	\$5.00	=	\$10.00
	Sugar Map	le pulpwood		524 Cords	@	\$5.00	=	\$2,620.00
				Т	otal	Appraised	Value:	\$4,730.00

Volume Per Block	Block 1	Block 2
Ash pulpwood		30
Aspen pulpwood	12	8
Balsam Fir pulpwood		3
Basswood pulpwood	24	138
Birch pulpwood	120	85
Red Maple pulpwood		2
Sugar Maple pulpwood	321	203

St. Louis County B22-531314





St. Louis County August 18, 2022 Timber Auction



Sales Package

Entranove-vev				ELCANA SEASO
Tract #: 19	C22-631932			Sale Administrator: Casey Anderson
Virginia Area C19220061	Total Appraised: S Down Payment Required: S			Twp. 63N Rge. 19W Sec. 32
Total Acres: 26.6			4/15/2025	47° 53.901' N 92° 47.828' W
Blocks: 1				
Species	Sticks	Dia.	Comments:	
Pine-Norway	3.9	9.5	- Harvesting the residual to	ps or whole tree chipping/grinding will not be

- Harvesting the residual tops or whole tree chipping/grinding will not b
allowed.
- No skidding permitted. All timber must be removed with a forwarder.

- This sale includes a self-directed thinning. 15-foot-wide skid trails will be cut with 40-foot-wide leave strips. Harvesting and skidding equipment width must not exceed 12 feet.

Spruce-White Access:

Aspen

Birch

Balsam Fir

Pine-Jack

Access to the sale is during frozen ground conditions only.

2.9

2.0

1.8

2.0

1.0

8.1

6.3

6.5

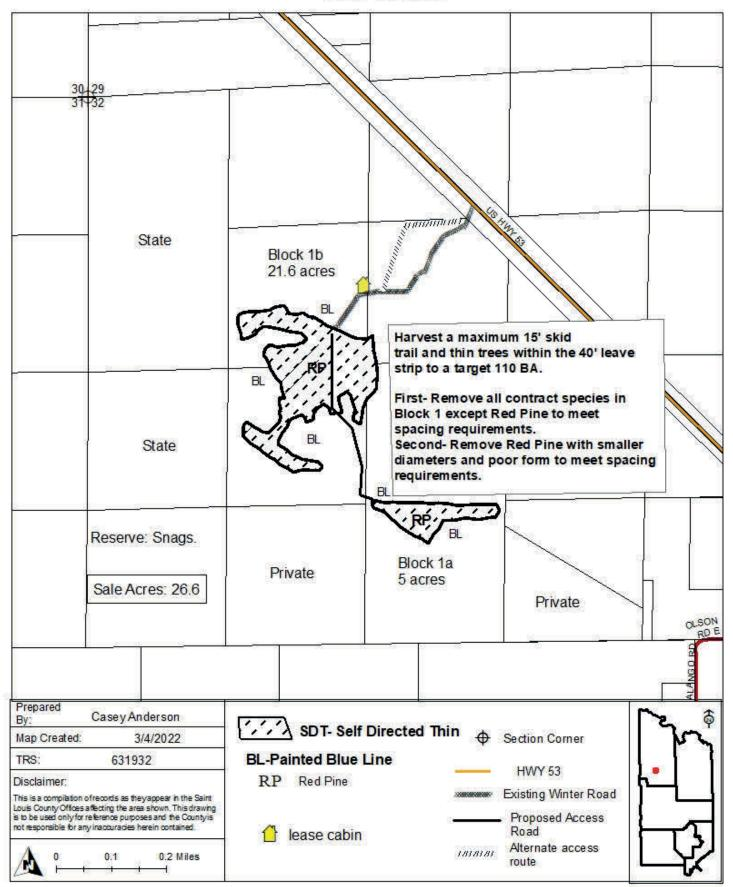
6.0

5.0

Existing winter road can change at the discretion of the Land and Minerals Department to an alternate route as depicted on the map (speak to the Sale Administrator for details).

Block	0	perational Periods						
1	F	rozen ground						
SOAV	Product		No Bid	Total Volume	Α	ppraised V	alue	Total Value
Total	For All Blocks							
	Aspen pulpwo	bod		77 Cords	@	\$5.00	=	\$385.00
	Balsam Fir pu	lpwood		5 Cords	@	\$5.00	=	\$25.00
	Birch pulpwo	od		6 Cords	@	\$5.00	=	\$30.00
	Red Maple pu	ılpwood		1 Cords	@	\$5.00	=	\$5.00
	Jack Pine pul	pwood		1 Cords	@	\$5.00	=	\$5.00
	Norway Pine	pulpwood		448 Cords	@	\$5.00	=	\$2,240.00
	White Spruce	pulpwood		2 Cords	@	\$5.00	=	\$10.00
				Т	otal	Appraised	Value:	\$2,700.00

St. Louis County C22-631932





Balsam Fir

Pine-Jack

Spruce-Black

Pine-White

St. Louis County August 18, 2022 Timber Auction



Sales Package

ED: KALINGAT	2100							
Tract #: 2	20	B22-551230			Sale Administrator: Josh Carlson			
Pike Lake C192200 Total Acr Blocks: 2	75 res: 25.2	Total Appraised: Down Payment Required: Expires:		\$262.50	Twp. 55N Rge. 12W Sec. 29, 30 47° 13.501' N 91° 53.947' W			
Species		Sticks	Dia.	Comments:				
Pine-Norv	way	3.1	8.5	- This sale includes a self-d	irected thinning. 15-foot-wide skid trails will be cut			
Spruce-White 3.3 7.7			7.7	with 40-foot-wide leave strips. Harvesting and skidding equipment width must				

not exceed 12 feet.

- No skidding permitted. All timber must be removed with a forwarder.

Operational Periods:

- Wood Turtle: After September 15 for Blocks 1, 2

3.6

3.3

2.3

2.3

7.9

7.9

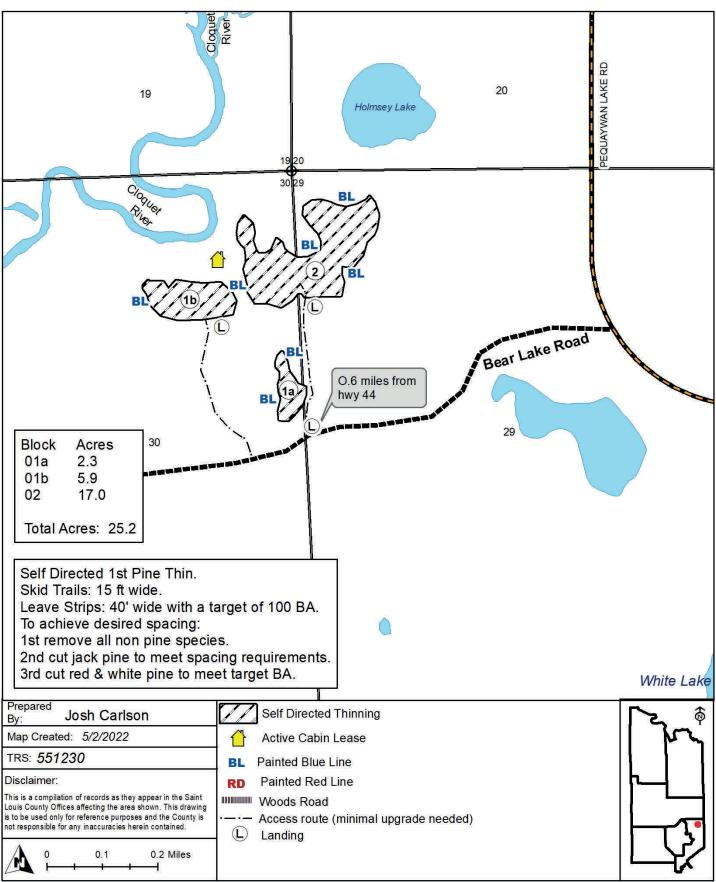
6.0

8.3

Block		Operational Periods						
1, 2		Frozen ground						
SOAV	Product		No Bid	Total Volume	Α	ppraised V	alue	Total Value
Total	For All Block	(S						
	Aspen pu	lpwood		3 Cords	@	\$5.00	=	\$15.00
	Balsam Fi	r pulpwood		14 Cords	@	\$5.00	=	\$70.00
	Jack Pine	pulpwood		7 Cords	@	\$5.00	=	\$35.00
	Norway P	ine pulp & bolts		306 Cords	@	\$5.00	=	\$1,530.00
	White Pin	e pulpwood		5 Cords	@	\$5.00	=	\$25.00
	Black Spr	uce pulpwood		6 Cords	@	\$5.00	=	\$30.00
	White Spi	ruce pulp & bolts		9 Cords	@	\$5.00	=	\$45.00
				Т	otal	Appraised	Value:	\$1,750.00

Volume Per Block	Block 1	Block 2
Aspen pulpwood		3
Balsam Fir pulpwood	9	5
Jack Pine pulpwood	5	2
Norway Pine pulp & bolts	126	180
White Pine pulpwood		5
Black Spruce pulpwood		6
White Spruce pulp & bolts	2	7

St. Louis County B22-551230





St. Louis County August 18, 2022 Timber Auction



Sales Package

Encidence (1997)				EL/S TOURSES - A
Tract #: 21	F22-531831			Sale Administrator: Daniel Preiner
Pike Lake Area C19220079 Total Acres: 126.3	Tota Down Payme	Il Appraised: nt Required: Expires:		Twp. 53N Rge. 19W Sec. 30, 31, 32 47° 2.543' N 92° 40.057' W
Blocks: 1				
Species	Sticks	Dia.	Comments:	
species	SUCKS		comments.	
Tamarack	3.8	6.9	- No extensions will be allowed.	

- Volumes were determined using standard cruise methods. Timber condition may affect accuracy of the estimate.

- Tamarack has been heavily impacted by Larch Beetle with 90%+ mortality. It should be harvested ASAP to capture volume.

-Dead tamarack is included in the sale volume.

Access:

Spruce-Black

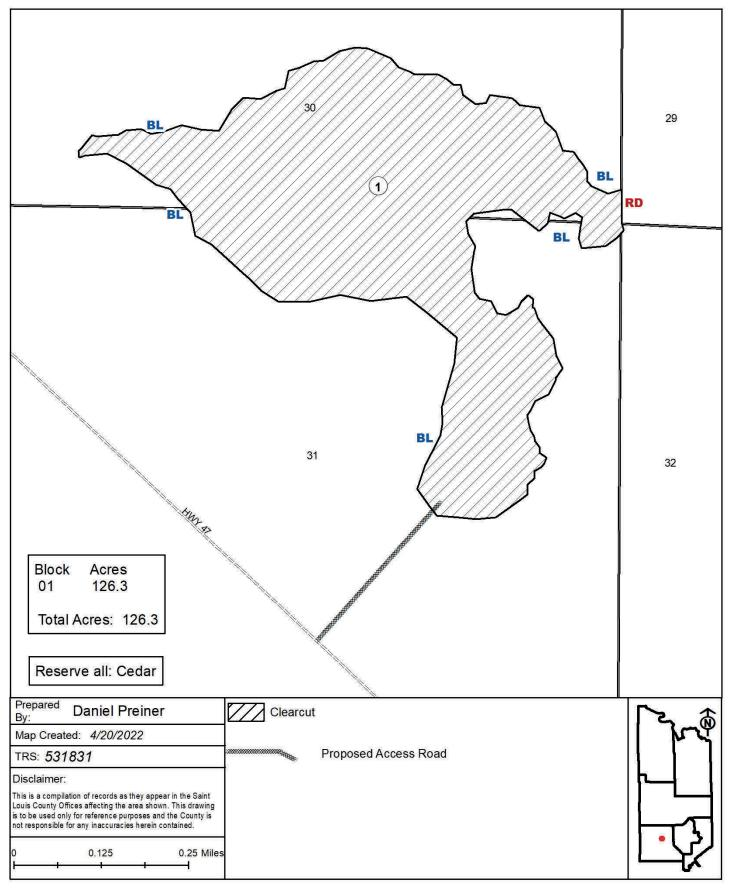
3.7

6.9

-The St. Louis County Public Works Access Driveway Permit and its requirements become part of this contract. This includes traffic control requirements for culvert installations.

Block		Operational Periods					
1		Frozen ground					
SOAV	Product		No Bid	Total Volume	Appraised Va	lue	Total Value
Total	For All Blocks	5					
SOAV	Black Spru	ce pulpwood		262 Cords	@ \$17.41	=	\$4,561.42
SOAV	Tamarack	pulpwood		2941 Cords	@ \$3.33	=	\$9,793.53
				Τα	otal Appraised \	/alue:	\$14,354.95

St. Louis County F22-531831



This page intentionally left blank.

Round C Tracts 22-23



St. Louis County August 18, 2022 Timber Auction



Sales Package

E192337728-4397				E1662377978-4399
Tract #: 22	C22-661929			Sale Administrator: Shontel Adam
Virginia Area	Tota	al Appraised:	\$51,186.34	T
C19220064	Down Payme	nt Required:	\$7,677.95	Twp. 66N Rge. 19W Sec. 29
Total Acres: 175.1		Expires:	4/15/2025	48° 10.424' N 92° 48.374' W
Blocks: 2				
Species	Sticks	Dia.	Comments:	
Aspen	6.1	13.4	Purchaser has the option t	o purchase this sale as advertised or to purchase all
Maple-Red	2.8	8.1	species as Sold On Apprai	sed Volume (SOAV).

Harvesting the residual tops or whole tree chipping/grinding will not be allowed if the sale is purchased as a scaled option.

Access:

Pine-Jack

Spruce-White

Balsam Fir

Birch

3.4

3.3

5.4

5.9

8.0

7.8

11.8

12.8

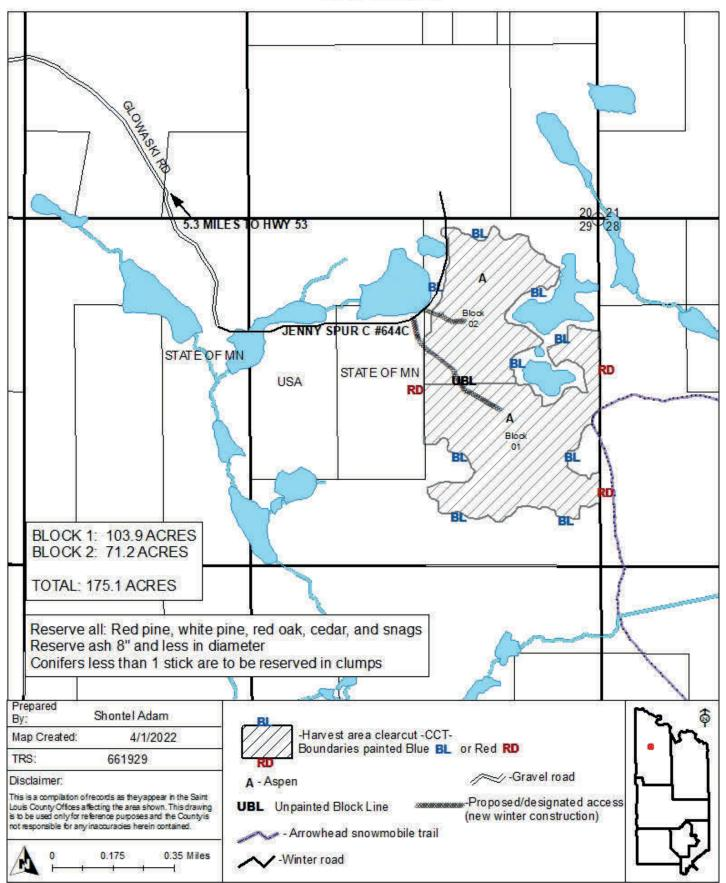
The purchaser will be required to secure a Road Use Permit from the USFS LaCroix Ranger District in Cook, MN. Using this USFS winter road will require crossing a beaver pond flowage.

The Arrowhead Snowmobile Trail may not be used for access to the contract area unless approved by the Seller and MN DNR Parks and Trails.

Block		Operational Periods						
1 & 2		Frozen ground						
SOAV	Product		No Bid	Total Volume	A	ppraised V	alue	Total Value
Total	For All Blocks							
	Ash pulpwo	bod		19 Cords	@	\$3.30	=	\$62.70
	Aspen pulp	wood		2119 Cords	@	\$19.44	=	\$41,193.36
	Balsam Fir	pulpwood		351 Cords	@	\$11.35	=	\$3,983.85
	Birch pulpv	vood		202 Cords	@	\$5.54	=	\$1,119.08
	Red Maple	pulpwood		717 Cords	@	\$3.26	=	\$2,337.42
	Jack Pine p	ulpwood		61 Cords	@	\$18.13	=	\$1,105.93
	Black Sprue	ce pulpwood		10 Cords	@	\$19.15	=	\$191.50
	White Spru	ce pulpwood		75 Cords	@	\$15.90	=	\$1,192.50
				T	otal	Appraised	Value:	\$51,186.34

Volume Per Block	Block 1	Block 2
Ash pulpwood	7	12
Aspen pulpwood	1020	1099
Balsam Fir pulpwood	202	149
Birch pulpwood	98	104
Red Maple pulpwood	378	339
Jack Pine pulpwood	57	4
Black Spruce pulpwood	10	
White Spruce pulpwood	39	36

St. Louis County C22-661929





St. Louis County August 18, 2022 Timber Auction



Sales Package

EDWX.044.9ET4480				
Tract #: 23	K22-541627			Sale Administrator: Erik Anton
Pike Lake Area C19220083 Total Acres: 64.4 Blocks: 3		al Appraised: ent Required: Expires:	\$4,274.61	Twp. 54N Rge. 16W Sec. 27 47° 8.074' N 92° 20.905' W
Species	Sticks	Dia.	Comments:	
Aspen	5.4	11.5	- The purchaser has the opti	on to purchase this sale as advertised or to
Spruce-Black	3.6	8.1		On Appraised Volume (SOAV).

- Harvesting the residual tops or whole tree chipping/grinding will not be allowed if the sale is purchased as a scaled option.

Spruce-White Access:

Tamarack

Balsam Fir

Birch

5.1

3.1

2.0

6.0

12.0

8.6

6.6

13.0

Sale will be accessed of the Munger Shaw Road, a driveway will need to be constructed across the ditch into the sale area. A winter road will be constructed for approximately 0.35 miles to access all sale blocks.

Block	Operational Periods
1, 3	Frozen ground
2	Frozen ground

SOAV	Product	No Bid	Total Volume	Α	ppraised V	alue	Total Value
Total	For All Blocks						
	Aspen pulpwood		1385 Cords	@	\$17.67	=	\$24,472.95
	Balm Of Gilead pulpwood		2 Cords	@	\$16.98	=	\$33.96
	Balsam Fir pulpwood		107 Cords	@	\$10.32	=	\$1,104.24
SOAV	Birch pulpwood		15 Cords	@	\$5.04	=	\$75.60
	Black Spruce pulpwood		136 Cords	@	\$17.41	=	\$2,367.76
	Tamarack pulpwood		133 Cords	@	\$3.33	=	\$442.89
			Т	otal	Appraised	Value:	\$28,497.40

Volume Per Block	Block 1	Block 2	Block 3
Aspen pulpwood	718	667	
Balm Of Gilead pulpwood	1	1	
Balsam Fir pulpwood	56	51	
Birch pulpwood	6	7	2
Black Spruce pulpwood	34	40	62
Tamarack pulpwood	2	2	129

St. Louis County *K22-541627*

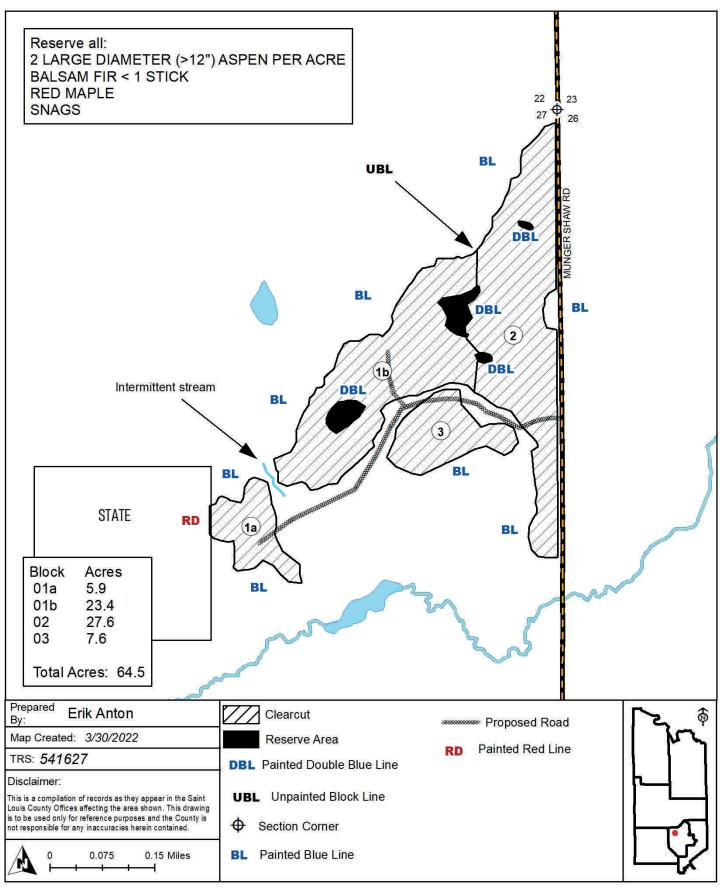


Exhibit B1. Harvesting Provisions Standard Contract Provisions

1. Access, Landings and Skid Trails

1.1. Location

- 1.1.1 Std The location and construction of roads, skid trails, and landings must be approved by the Seller.
- 1.1.2 Std Place fueling and maintenance areas outside of filter strips, riparian management zones and wetlands, where possible. Locations must be approved by the Seller.

1.2. Specifications

- 1.2.1 Std No leaning, hanging or bent trees will be left, nor will stumps or debris be pushed against standing timber.
- 1.2.2 Std Placement of earthen material or corduroy may be required to prevent excessive rutting on roads or skid trails, as determined by the Seller.
- 1.2.3 Std All borrow pits, ditches and other exposed soil areas must be sloped to 2:1 or flatter unless approved by the Seller.
- 1.2.4 Std All logging roads and skid trails must be shaped so as to allow for proper drainage and erosion control at all times.
- 1.2.5 Std Water control structures, such as water bars, slash mats, diversion channels, hay bales or other appropriate measures must be constructed and maintained as needed or as determined by the seller.

1.3. Maintenance

1.3.1 Std - Purchaser must maintain or immediately repair any access that is located on an established road or trail. If damage occurs to a public road, purchaser will immediately contact the Seller and the road authority for direction and repair requirements.

1.4. Gating and Signing

1.4.1 Std - A sign, provided by the Seller, with the Timber Harvesting Contract number will be posted and maintained by Purchaser on the access to the sale area.

2. Slash

2.0.1 Std - No slash may be left within 50 feet of any road, trail, stream, red painted harvest boundary or structure unless otherwise agreed upon.

3. Harvest Practices

- 3.0.1 Std Cutting must proceed in a manner which will protect site productivity and ensure regeneration.
- 3.0.2 Std Painted boundary trees must not be cut.
- 3.0.3 Std Exposure of mineral soil must be minimized in filter strips. Equipment movement in the filter strip should generally be perpendicular to the wetland and not parallel to it.

Exhibit B1. Harvesting Provisions Standard Contract Provisions

- 3.0.4 Std Skidding of timber within the right-of-way or across any road must be approved by the Seller.
- 3.0.5 Std Stump heights must be no more than the stem diameter or 10" whichever is less.

4. Reserves

4.0.1 Std - Reserve and limit damage to pre-existing coarse woody debris.

5. Operational Periods

5.1. Harvest and Skidding

- 5.1.1 Std Purchaser is responsible for monitoring conditions and postponing, shutting down or modifying operations to prevent site damage.
- 5.1.16 Std -If this contract was purchased under restricted bidding conditions, the contract is deemed non-transferable and cannot be reassigned.

7. Other

7.0.1 Std - If an unsafe condition is identified, the purchaser is required to take immediate steps to mitigate the hazard and notify the Seller.

8. Scaling of Timber

8.0.1 Std - Products to be ground scaled must be piled so that an accurate scale can be made.

- 8.0.2 Std Consumer Scaling
 - (1) The instructions in the load ticket booklet are part of this agreement.
 - (2) A scale ticket must accompany each load of scaled species delivered.
 - (3) Any penalties assessed against the Purchaser will be charged to the contract and subtracted from any block credit, downpayment balance or will be billed for each penalty assessed.

(4) Consumer Scaling is not allowed after the contract completion date unless a Consumer Scaling extension has been authorized by the Seller. Therefore, with the exception of SOAV wood and wood under a Consumer Scaling extension, all cut products that remain on the landings must be scaled by the seller.

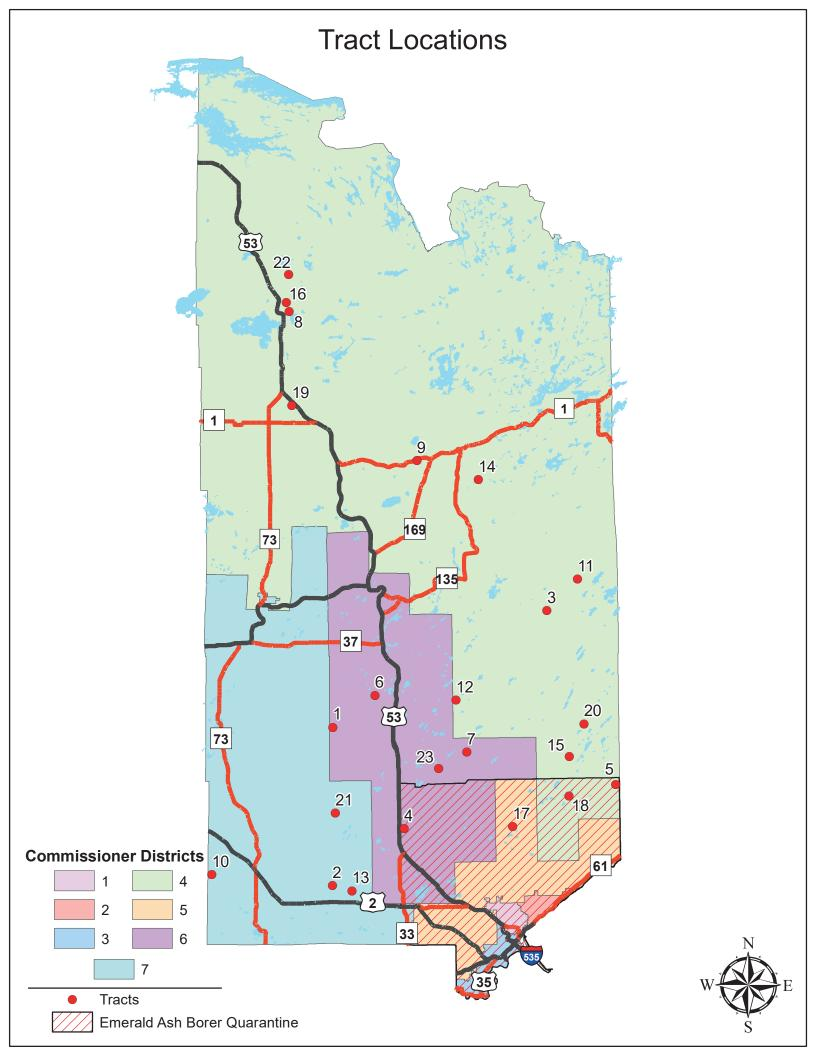
8.0.3 Std - Purchaser must give the Seller three days notice before on-site scales will be made. The Seller's costs may be billed to the Purchaser for all scaling involving less than 30 cords per scaling trip.

9. Timber Utilization

9.0.1 Std - No snags or coarse woody debris may be utilized.

Exhibit B1. Harvesting Provisions Standard Contract Provisions

- 9.0.2 Std All bole material in the main stem of trees of the species listed in the Contract as harvest trees which contain one 100-inch cordwood sticks with a top diameter of at least 3 inches for spruce and tamarack and 4 inches for all other species are included in the sale volume. All other material will be defined as residual (tops, limbs and undersized).
- 9.0.3 Std Purchaser will be billed for any timber that is sold and not utilized.
- 9.0.4 Std Some or all of the down payment may be held to ensure removal of bio-fuels piles.
- 9.0.5 Std Piles left on site beyond one year from completion of a Block may be disposed of by the Seller at the Purchaser's expense.
- 9.0.6 Std The Purchaser will notify the Seller of their intention to store cut products, including residues to be chipped, prior to placing any piles. The location of piles and their size will be at the Seller's discretion.
- 9.0.7 Std No less than 20% of the harvested tops on the sale must be reserved and evenly distributed on the site. The Seller and Purchaser will determine which species or combination of species will have tops reserved. No refunds will be made for residuals that are reserved.
- 9.0.8 Std SOAV species are intended to include the entire above ground portion of the tree, including residuals and may be removed at the discretion of the contractor, unless otherwise specified. Roundwood measure is shown for bidding purposes only, and does not include any estimate of residuals.
- 9.0.9 Std The residuals of the Scaled species will be available for purchase on this sale. A contract amendment for the additional volume must be completed and additional payment made before any residuals may be removed.





Land and Minerals Department

Intermediate Oral Timber Auction

11:00 A.M. August 18, 2022 Cotton Town Hall Cotton, MN

PLEASE NOTE:

Pre-Registration (enclosed) for Rounds A and B Required!

Decisions for sales offering the SOAV option must be made the day of sale when making down payment.

For this auction, a maximum of 2 contracts can be purchased in Rounds A and B.

Barrier Free:

Photo Credit: Carrie Bristol, IS II GSC Dulut

All St. Louis County Timber Auctions are accessible to the handicapped. Attempts will be made to accommodate any other individual needs for special services. Contact the St. Louis County Land and Minerals Department (218-726-2606) prior to the auction, so necessary arrangements can be made.