

St. Louis County, Minnesota

ONLINE TAX-FORFEITED PROPERTY AUCTION

Land and Minerals Department

Structures

Recreational Land

Investment Property

Lakeshore



This sale is governed by Minnesota Statute 282.005.
All sales must be paid in full.



WELCOME

Land and Minerals Department St. Louis County, Minnesota

THANK YOU FOR YOUR INTEREST IN PURCHASING TAX-FORFEITED LAND IN ST. LOUIS COUNTY

Greetings from St. Louis County Land and Minerals,

We are excited to offer the properties shown in this catalog. Each of these properties represent opportunities for development, recreation, and building new memories.

Our goal is to encourage economic development and to expand the county's property tax base. Thank you for helping us achieve our goals by purchasing property in our auction.

The processes we follow are set by state statute and county board resolutions. Please review this catalog closely to ensure you understand the process and the potential fees involved in purchasing any of these properties. We want this to be a positive experience for you. If you have any questions, feel free to call or email us. Our contact information is listed at the bottom of this page.

Good luck with your bidding!

SIGN UP TO RECEIVE LAND SALE EMAIL UPDATES



Receive free email updates about the St. Louis County Tax-Forfeited Land Sales program. Learn when new properties are offered and receive reminders when auctions begin or are coming to a close. You can unsubscribe at any time.

Sign up online at stlouiscountymn.gov/landsales. Click on the Subscribe button.

WE'RE HERE TO HELP!

If you have questions or need assistance with any of the following, give us a call or email.

- General land sale questions
- Questions about a specific tract
- Online auction information
- Former shoreland lease lot sales
- Over-the-counter sales



DULUTH OFFICE

Government Services Center 320 West 2nd Street, Suite 302 Duluth, MN 55802 218-726-2606 landdept@stlouiscountymn.gov

VIRGINIA OFFICE

7820 Highway 135 Virginia, MN 55792 218-742-9898 landdept@stlouiscountymn.gov

PIKE LAKE OFFICE

5713 Old Miller Trunk Highway Duluth, MN 55811 218-625-3700 landdept@stlouiscountymn.gov



LAND SALE INFORMATION

Land and Minerals Department St. Louis County, Minnesota

NEW FORFEITURE SALES

Minnesota statute 282.005 requires that all new forfeitures be offered at public auction unless they are repurchased or withheld by the Department of Natural Resources (DNR).

Properties are first offered at the initial price, which is the estimated market value (EMV). Properties that are not sold at auction will be available over the counter, first come, first served, for the initial price for 30 days. Properties must not be sold for less than the initial price during this period.

If no buyer is willing to pay the initial price, the price for the property will be reduced to the minimum bid and reoffered at auction. This minimum bid auction will be on publicsurplus.com. It will open on June 12 and close on June 26 at 11:00 a.m. CDT.

PROHIBITED BUYERS OR BIDDERS (DELINQUENT TAXES)

Anyone with delinquent real or personal property taxes in St. Louis County is prohibited from purchasing state tax-forfeited land. If you are interested in purchasing tax-forfeited property, you must pay all your delinquent taxes prior to purchasing or bidding.

AVAILABLE PROPERTIES LISTS

Properties that do not sell at auction may be available over the counter on a first come, first served basis for the price listed on each tract. Offers to puchase for less than what is listed cannot be accepted pursuant to state statute. Financing may be available. Some properties must be paid in full at the time of sale (settlement sales and new forfeiture sales).

Available properties are posted at stlouiscountymn.gov/landsales. You may also contact any of our offices to learn more, or find these properties referenced in the Tax-Forfeited Land Sale layer on the County Land Explorer at: gis.stlouiscountymn.gov/landexplorer.

REAL ESTATE TAXES AND VALUATION

TAX-FORFEITED PROPERTY IS TAX EXEMPT UNTIL SOLD

When a tax-forfeited property is sold, it is returned to the tax rolls. Purchasers of tax-forfeited land will be responsible for paying property taxes the year after their purchase.

ASSESSOR'S OFFICE

Assessors estimate property market values, classify properties according to their use, and review valuations on a regular basis. Contact 218-726-2304 for valuation questions.

AUDITOR'S OFFICE

The Auditor's Office determines tax rates, calculates taxes, and collects taxes. St. Louis County provides the option to pay your property taxes in two installments according to the property's classification. There are a variety of options for submitting your property tax payments. For property tax questions or for an estimate, contact 218-726-2383.



SALES AND PAYMENTS

Land and Minerals Department St. Louis County, Minnesota

AMOUNT DUE UPON SALE

When purchasing tax-forfeited property, the following fees apply:

| 46 | State Assurance Fee | 3% of total sale value. This percentage is state mandated and goes into the State's General Fund to cover losses in the event that the state has to defend its right to forfeit land. |
|-----|---------------------------|---|
| | Recording Fee | \$46.00 or as set by the County Recorder. |
| 4 | Well Fee | If there is a well on the property, it is an additional \$50.00 for well disclosure. |
| A | Deed Fee | \$25.00 |
| 100 | Deed Tax | \$1.65 for sales up to \$3,000, or .0033 times the Total Sale Value plus buyer premium for sales over \$3,000. |
| | Buyer Premium | For online auctions, there is a buyer premium of 3.5% of the total sale price (final bid). |

^{*}For purchases in 2025, taxes will be payable in 2026.

MUST BE PAID IN FULL

PAYMENT REQUIREMENTS: Payment must be paid in full and made by personal check, cashier's check, certified check, or money order. Checks should be made payable to the "St. Louis County Auditor".

EXAMPLE

| | Sale Price | Bid Up |
|---------------------|-------------|-------------|
| Sale Price | \$10,000.00 | \$15,000.00 |
| Buyer Premium | \$350.00 | \$525.00 |
| State Assurance Fee | \$300.00 | \$450.00 |
| Recording Fee | \$46.00 | \$46.00 |
| Deed Fee | \$25.00 | \$25.00 |
| Deed Tax | \$34.16 | \$51.23 |
| Total Pay in Full | \$10,755.16 | \$16,097.23 |

Contact any of our offices with questions or to get a cost estimate for any tracts or bid amounts. The final cost will be calculated after the close of the auction.

ADDITIONAL REQUIREMENTS

PREVIOUS DEFAULT: Payment must be made by certified funds if buyer has ever made payment that has been returned non-sufficient funds (NSF).

REGISTRATION must be received within ten (10) business days of the closing of the online auction.

PAYMENT IN FULL and completed **PAPERWORK** must be received within ten (10) business days of receiving figures and initial paperwork.

QUESTIONS

WHAT HAPPENS IF A PROPERTY HAS AN UNSATISFIED MORTGAGE OR LIEN HELD AGAINST IT?

It is advised that all buyers consult a real estate attorney prior to purchasing tax-forfeited properties with unsatisfied mortgages or liens held against them.

WHAT IF A BID FALLS THROUGH?
We reserve the right to block/ban bidders who refuse to pay for land purchased. A winning bid constitutes a legally binding contract. Failure to make payment and submit paperwork within the allotted time frame may result in the sale going to the next highest bidder.

ONCE A PROPERTY IS ACQUIRED, IS THERE A REDEMPTION PERIOD BEFORE I CANTAKE POSSESSION?

There is no redemption period once a property is acquired. Once your check has been received, the property is yours.

WHAT TYPE OF DOCUMENT IS ISSUED UPON SALE?
Once the financial obligations, paperwork, and property conditions are satisfied, a state deed is issued by the Minnesota Department of Revenue.

WHAT ABOUT ASSESSMENTS?
Assessments may be reinstated upon sale. Check with the applicable City, Township, and/or St. Louis County for any certified, pending, or future assessments that may be reinstated.



WINNING BIDDER INFORMATION

Land and Minerals Department St. Louis County, Minnesota

CONGRATULATIONS ON YOUR WINNING BID!

Here are the next steps to complete your transaction after the auction, and other responsibilities you assume as buyer. Each property is unique and some may have additional requirements or special circumstances.

PUBLIC SURPLUS

• You will receive an email from Public Surplus after the auction closes. This will confirm your winning bid. **DO NOT** pay the amount generated by Public Surplus. (It may not include required fees.) St. Louis County Land and Minerals will provide the correct amount due when we calculate your **FIGURES** (see below).

ST. LOUIS COUNTY

- If not already completed, you will receive an email from the Land and Minerals Department asking you to complete a **REGISTRATION FORM**. This can be done online at stlouiscountymn.gov/landsales, or on the pdf attached to the email. Registration must be received within ten (10) business days of the closing of the auction.
- Upon registration, we will generate your **PAPERWORK**, calculate your **FIGURES** (the total amount of the sale, including all fees). Please see the **SALES AND PAYMENTS** page for details. Once you receive the paperwork and figures, you must sign the paperwork and return it to us with payment in full within ten (10) business days.
- Once you PAY IN FULL and COMPLETE THE PAPERWORK, the state deed will be requested from the Minnesota
 Department of Revenue. It takes approximately 6 to 8 weeks to receive the deed from the state, record it and send it
 to the buyer.

BUYER'S RESPONSIBILITIES

BELOW IS A GENERAL LIST OF ITEMS THAT BECOME THE BUYER'S RESPONSIBILITY UPON SALE.

- Buyer must pay **PROPERTY TAXES** beginning the year after purchase.
- Buyer is responsible for:
 - any **ASSESSMENTS** reinstated after sale.
 - all **MAINTENANCE** of structure(s) and grounds.
 - locating or determining PROPERTY BOUNDARIES.
 - determining **PERMITTED USES** and following **ZONING ORDINANCES**.
 - obtaining proper **PERMITS** for constructing, moving, or altering structures, or for any change in land use.
 - locating or obtaining **ACCESS** and obtaining the proper approvals to develop the access.
 - any TITLE work.
 - complying with all federal, state, and local **LAWS AND REGULATIONS**.
 - PROPERTY INSURANCE on insurable structures.
- Buyer understands that all sales are **SUBJECT TO** existing liens, leases, easements, deed restrictions, dedications, and rights-of-way.

PUBLIC SURPLUS AUCTIONS

publicsurplus.com

HOW TO BID ON ST. LOUIS COUNTY – LAND SALES AUCTIONS

How do I bid on auctions?

Register with Public Surplus at: https://www.publicsurplus.com/sms/register/user

For assistance or if you have questions regarding how to make an account, please contact Public Surplus via the chat function on the upper left side of their webpage or email support@publicsurplus.com. After you enter your first bid, Public Surplus may ask for a bid deposit. You will need a credit card and you may be charged a fee if you are the winning bidder and do not follow through with the

purchase.

Note: the Registration Form on the St. Louis County Tax-Forfeited Land Sale page is for contract/deed purposes, NOT for Public Surplus registration.



To view/bid on St. Louis County – Land Sales Auctions: On the Public Surplus Home Page, on the right side under Browse Auctions Within Area, click on the Select Region drop down box and select Minnesota. Then click on the drop down box Select Agency, scroll down and click on St. Louis County. On the left side of the screen, select Real Estate from the menu options.

Click on View All Auctions for St. Louis County. Clicking on the auction title will take you to the bid page.

How do I make a bid?



Enter the amount you want to bid and click the "Submit" button.

Before you bid, please read <u>all</u> of the terms, such as payment methods, description and Terms and Conditions. St. Louis County has specific Terms and Conditions for their auctions. **Please make sure you read them carefully.**

Note: There are additional fees that are NOT included in your bid. Additional fees that will be added to the final price ON TOP OF the final bid amount include, but are not limited to: 3.5% Buyer Premium, 3% State Assurance Fee, Certified Assessments, Deed Fee, Deed Tax, Recording Fee, and Well Fee (if applicable).

FAQ'S

How do I know if I am outbid?

As soon as a bid is placed higher than yours, you will be notified by email that you have been outbid. If you have placed a proxy bid, you are only notified once someone has beat your maximum amount.

How do I know if I have won?

After an auction ends, the winning bidder will receive an email from Public Surplus telling them they have won. Do not pay from the Public Surplus notification – St. Louis County does not charge sales tax on tax-forfeited land sales. The St. Louis County Land and Minerals Department will send you an email asking for a completed Registration Form in order to prepare your sale paperwork correctly and calculate the correct amount owed. It is your responsibility to promptly respond in order to complete the transaction in a timely manner.

How does proxy bidding work?

Proxy bidding means you set the maximum amount that you are willing to pay for a tract and Public Surplus automatically increases your initial bid for you in set increments. For example: an item that you would like to bid on is currently listed at \$60 with an increment level of \$5; you don't want to pay more than \$100. The proxy bid will set your first bid at \$65 so that you are the winning bidder. If another bid is made for \$75, the proxy bid will automatically increase your bid amount to \$80. It will continue until it reaches your maximum bid amount of \$100. If you have been outbid, you will receive notification through email.

Keep in mind:

St. Louis County reserves the right to block/ban bidders who refuse to pay for land purchased. Failure to complete registration or make payment and submit paperwork within ten (10) business days may result in the item going to the next highest bidder.

The failure or omission of any bidder to inspect the site or examine any form, instrument, or document shall in no way relieve any bidder from any obligation in respect to their bid.

Remember: Your bid is the same as a contract - Please only bid on land you are serious about buying. **Bogus bidders will be blocked!** A winning bid constitutes a legally binding contract.



| Tract #1 | B22250003 | 010-0310-01060 | City of Duluth |
|-------------------|--------------------------------|---------------------------------|------------------------------|
| Legal Description | Lots 6 and 7 | 7, Block 9, BRISTOL BEACH 2N | - |
| Initial Price | \$12,600.00 | Minimum Bid | \$1,500.54 |
| Tract #2 | 322250004 | 010-0500-03700 | City of Duluth |
| Large Description | Westerly 37 1/2 feet of Lot 16 | EXCEPT the Northerly 50 fee | t thereof, Block 13, CHESTER |
| Legal Description | | PARK DIVISION OF DULUTH | |
| Initial Price | \$12,200.00 | Minimum Bid | \$9,759.54 |
| Tract #3 | B22250005 | 010-0920-00180 | City of Duluth |
| Logal Description | All of Lot 17 A | ND Lot 19 EXCEPT Southwest | erly 1.33 feet, |
| Legal Description | DULUTH PRO | PER 1ST DIVISION WEST SUPI | ERIOR STREET |
| Initial Price | \$632,500.00 | Minimum Bid | \$159,674.44 |
| Tract #4 | B22250006 | 010-1140-03950 | City of Duluth |
| Logal Description | Southerly 35 f | eet of Northerly 70 feet of Lot | 431, Block 85, |
| Legal Description | DUI | LUTH PROPER SECOND DIVIS | ION |
| Initial Price | \$8,000.00 | Minimum Bid | \$539.77 |
| Tract #5 | B22250007 | 010-1630-00110 | City of Duluth |
| Legal Description | Lots 21 and | 23, FOND DU LAC FIFTH STRI | EET DULUTH |
| Initial Price | \$18,800.00 | Minimum Bid | \$1,960.66 |
| Tract #6 | B22250008 | 010-1790-06020 | City of Duluth |
| Legal Description | Lot 26, Blo | ck 74, GARY CENTRAL DIVISIO | ON DULUTH |
| Initial Price | \$12,700.00 | Minimum Bid | \$2,040.67 |
| Tract #7 | B22250009 | 010-1800-04460 | City of Duluth |
| Legal Description | Lot 2 | 24, Block 20, GARY FIRST DIVI | SION |
| Initial Price | \$4,579.36 | Minimum Bid | \$4,579.36 |
| Tract #8 | B22250010 | 010-2000-00200 | City of Duluth |
| Legal Description | All of Bloc | k 4, GREYSOLON DIVISION O | F DULUTH |
| Initial Price | \$143.04 | Minimum Bid | \$143.04 |
| Tract #9 P | B22250011 | 010-2110-06730 | City of Duluth |
| Legal Description | Lots 7 and 8, Block 5 | 7, HARRISONS BROOKDALE [| DIVISION OF DULUTH |
| Initial Price | \$103,300.00 | Minimum Bid | \$11,816.52 |
| Tract #10 | B22250017 | 010-3410-02940 | City of Duluth |
| Legal Description | Lots 9 thru 13 INCI | LUDING part of vacated alley a | adjacent, Block 18, |
| Legal Description | MYERS A | AND WHIPPLES ADDITION TO | DULUTH |
| Initial Price | \$24,300.00 | Minimum Bid | \$3,393.23 |
| Tract #11 | B22250019 | 010-3530-02120 | City of Duluth |
| Logal Description | Lot 18, Bloo | ck 10 **Subject to Highway Ea | asement**, |
| Legal Description | NORTO NORTO | ONS LAKEWOOD GARDENS D | ULUTH |
| Initial Price | \$41,400.00 | Minimum Bid | \$5,486.92 |
| Tract #12 | B22250020 | 010-3530-02620 | City of Duluth |
| Legal Description | Lot 14, Block 12 | 2, NORTONS LAKEWOOD GAF | RDENS DULUTH |
| Legat Description | | | |

| Tract #13 | B22250021 | 010-3830-13821 | City of Duluth |
|----------------------------------|--|--|--|
| Legal Description | Description Undivided 1/4 interest in Lot 14, Block 89, PORTLAN | | DIVISION OF DULUTH |
| Initial Price | \$3,200.00 | Minimum Bid | \$572.37 |
| Tract #14 | B22250022 | 010-4030-01360 | City of Duluth |
| Legal Description | Lot 2, Bl | ock 9, SHARPS ADDITION TO | DULUTH |
| Initial Price | \$4,700.00 | Minimum Bid | \$545.53 |
| Tract #15 | B22250023 | 010-4030-01380 | City of Duluth |
| Legal Description | Lots 3 and 4 | , Block 9, SHARPS ADDITION | TO DULUTH |
| Initial Price | \$38,900.00 | Minimum Bid | \$13,344.31 |
| Tract #16 | B22250024 | B22250024 010-4480-04150 0 | |
| Legal Description | Lot 9, Blo | ock 104, WEST DULUTH 2ND I | DIVISION |
| Initial Price | \$83,200.00 | Minimum Bid | \$17,041.46 |
| Tract #17 | B22250025 | 010-4520-08740 | City of Duluth |
| Legal Description | Lots 5, 6 and | I 7, Block 62, WEST DULUTH 6 | TH DIVISION |
| Initial Price | \$11,000.00 | Minimum Bid | \$4,931.32 |
| Tract #18 | B22250026 | 010-4520-13980 | City of Duluth |
| Legal Description | All that part of Block 101, West Duluth Sixth Division, according to the recorded plat thereof, lying westerly of the easterly line of Lot 5 in Block 2 Grand Avenue Division of West Duluth, extended until its intersection with the southerly line of Grand Avenue, WEST DULUTH 6TH DIVISION | | |
| Initial Price | \$400.00 | Minimum Bid | \$306.13 |
| Tract #19 | B22250027 | 010-4520-17160 | City of Duluth |
| Legal Description | Lot 3 AND Lot 4 excelt the Westerly 1 foot 8 inches, Block 120, WEST DULUTH 6TH DIVISION | | |
| Initial Price | \$141,000.00 | Minimum Bid | \$9,129.15 |
| Tract #20 | B22250028 | 010-4650-00275 | City of Duluth |
| Legal Description | South 1/2 of Lot 2, E | Block 4, WOODLAND AVENUE | GARDENS DULUTH |
| Initial Price | \$36,700.00 | Minimum Bid | \$4,652.77 |
| Tract #21 | B22250030 | 015-0010-00470 | City of Biwabik |
| Legal Description | | Lot 4, Block 10, BIWABIK | |
| Initial Price | \$3,100.00 | Minimum Bid | \$985.82 |
| Tract #22 | B22250031 | 015-0066-00655 | City of Biwabik |
| Legal Description | An undivided 1/13 interest in Lot 7 Block 1 designating this undivided 1/13 interest as | | |
| Initial Price | | | |
| | \$89,300.00 | Minimum Bid | \$18,613.84 |
| Tract #23 | \$89,300.00 B22250032 | Minimum Bid 015-0066-00657 | \$18,613.84 City of Biwabik |
| Tract #23 Legal Description | B22250032 An undivided 1/13 interest in Lo | | City of Biwabik rided 1/13 interest as Fractional |
| | B22250032 An undivided 1/13 interest in Lo Interest #8, VO | 015-0066-00657 t 7 Block 1 designating this undiv | City of Biwabik rided 1/13 interest as Fractional |
| Legal Description | B22250032 An undivided 1/13 interest in Lo Interest #8, VO | 015-0066-00657 t 7 Block 1 designating this undiv DYAGEURS RETREAT AT GIANTS R | City of Biwabik rided 1/13 interest as Fractional IDGE 4TH ADD |
| Legal Description Initial Price | B22250032 An undivided 1/13 interest in Lo Interest #8, VO \$89,300.00 B22250033 An undivided 1/13 interest in Lo | 015-0066-00657 t 7 Block 1 designating this undiv YAGEURS RETREAT AT GIANTS R Minimum Bid | City of Biwabik rided 1/13 interest as Fractional IDGE 4TH ADD \$18,613.84 City of Biwabik rided 1/13 interest as Fractional |

| Tract #25 | B22250034 | 015-0066-00661 | City of Biwabik | |
|-------------------|--|------------------------------|---------------------------------------|--|
| Hact #25 | An undivided 1/13 interest in Lot 7 Block 1 designating this undiv | | | |
| Legal Description | | DYAGEURS RETREAT AT GIANTS F | | |
| Initial Price | · · · · · · · · · · · · · · · · · · · | | \$18,651.21 | |
| | \$89,400.00 | | City of Biwabik | |
| Tract #26 | B22250035 | 015-0066-00662 | | |
| Legal Description | An undivided 1/13 interest in Lot 7 Block 1 designating this undivided 1/13 interest as Fractional Interest #13, VOYAGEURS RETREAT AT GIANTS RIDGE 4TH ADD | | | |
| Initial Price | \$89,400.00 | Minimum Bid | \$18,651.21 | |
| Tract #27 | B22250036 | 020-0010-05560 | City of Chisholm | |
| Legal Description | D22230030 | Lot 27, Block 19, CHISHOLM | City of Chishothi | |
| Initial Price | ¢2 600 00 | Minimum Bid | \$405.64 | |
| | \$2,600.00 | | · · · · · · · · · · · · · · · · · · · | |
| Tract #28 | B22250037 | 020-0027-00160 | City of Chisholm | |
| Legal Description | | Block 1, BETHLEHEM PARK GA | | |
| Initial Price | \$5,300.00 | Minimum Bid | \$871.13 | |
| Tract #29 | B22250038 | 020-0027-00170 | City of Chisholm | |
| Legal Description | | Block 1, BETHLEHEM PARK GA | | |
| Initial Price | \$2,200.00 | Minimum Bid | \$412.02 | |
| Tract #30 | B22250039 | 020-0040-02110 | City of Chisholm | |
| Legal Description | S 35 FT OF LOTS 6 7 AND 8 | BLK 9 AND S 30 FT OF N 90 FT | FOF LOTS 67 AND 8 BLK 9, | |
| Logue Description | | CHISHOLM 2ND ADDITION | | |
| Initial Price | \$64,200.00 | Minimum Bid | \$4,503.73 | |
| Tract #31 | B22250040 | 020-0106-00180 | City of Chisholm | |
| Legal Description | Lots 3 and 4, Block 3, GENTILINI SECOND ADDITI | | ION TO CHISHOLM | |
| Initial Price | l Price \$14,900.00 Minimum Bid | | \$5,682.86 | |
| Tract #32 | B22250042 020-0170-00300 | | City of Chisholm | |
| Logal Description | Lot 13, Block 20 INCLU | DING Lot 6, Block 17 2ND AD | DITION TO CHISHOLM, | |
| Legal Description | PEARCE ADDITION TO CHISHOLM | | | |
| Initial Price | \$4,300.00 | Minimum Bid | \$2,978.05 | |
| Tract #33 | B22250043 | 040-0030-00770 | City of Eveleth | |
| Legal Description | Lot 24 | , Block 35, EVELETH 2ND ADD | DITION | |
| Initial Price | \$47,900.00 | Minimum Bid | \$6,712.27 | |
| Tract #34 | B22250044 | 040-0170-00280 | City of Eveleth | |
| Legal Description | Lot 3, B | lock 2, STATE ADDITION TO E | | |
| Initial Price | \$22,500.00 | Minimum Bid | \$3,849.81 | |
| Tract #35 | B22250045 | 040-0170-00300 | City of Eveleth | |
| Legal Description | | lock 2, STATE ADDITION TO E | · · | |
| Initial Price | \$22,400.00 | Minimum Bid | \$3,847.60 | |
| Tract #36 | B22250046 | 090-0010-13040 | City of Virginia | |
| Legal Description | - | Lot 13, Block 49, VIRGINIA | 1 7 . 0 | |
| Initial Price | \$60,500.00 | Minimum Bid | \$10,239.32 | |
| Tract #37 | B22250047 | 090-0030-05660 | City of Virginia | |
| Legal Description | | , Block 94, VIRGINIA 2ND ADI | <u> </u> | |
| Initial Price | \$41,700.00 | Minimum Bid | \$3,914.05 | |
| Initiat Price | \$41,7UU.UU | runnun Bla | ФЗ,914.05 | |

| Tract #38 | B22250048 | 090-0030-07810 | City of Virginia |
|-------------------|-------------------------------|--|------------------------------|
| Legal Description | | Block 101, VIRGINIA 2ND AD | |
| Initial Price | | Minimum Bid | \$4,004.77 |
| | \$4,004.77 | I . | |
| Tract #39 | B22250049 | 090-0050-00800 | City of Virginia |
| Legal Description | | 9, ANDERSONS 2ND ADDITIO | I |
| Initial Price | \$2,800.00 | Minimum Bid | \$489.57 |
| Tract #40 | B22250050 | 090-0050-01670 | City of Virginia |
| PULLED | | terly 29.5 feet INCLUDING part o | , , , |
| Legal Description | INCLUDING part of former Rail | road Right of Way front on 10th S | Street 85.15 feet, ANDERSONS |
| | | 2ND ADDITION TO VIRGINIA | T |
| Initial Price | \$56,900.00 | Minimum Bid | \$7,309.99 |
| Tract #41 | B22250051 | 090-0060-01380 | City of Virginia |
| Legal Description | | ot 18, Block 7, ANDERSONS 3 | BRD ADDITION TO VIRGINIA |
| Initial Price | \$17,818.89 | Minimum Bid | \$17,818.89 |
| Tract #42 | B22250052 | 090-0060-02540 | City of Virginia |
| Legal Description | Lot 21 AND W1/2 of Lot 2 | 22, Block 10, ANDERSONS 3RI | D ADDITION TO VIRGINIA |
| Initial Price | \$83,500.00 | Minimum Bid | \$11,252.98 |
| Tract #43 | B22250057 | 115-0020-03490 | City of Buhl |
| Legal Description | Lot | 6, Block 13, BUHL 1ST ADDITION | |
| Initial Price | \$14,900.00 | Minimum Bid | \$6,985.30 |
| Tract #44 | B22250058 | 140-0030-01110 | City of Hibbing |
| Legal Description | Lot 8, Block | Lot 8, Block 5, AVIATORS FIELD ADDITION TO HIBBING | |
| Initial Price | \$2,400.00 | Minimum Bid | \$449.60 |
| Tract #45 | B22250059 | 140-0050-00720 | City of Hibbing |
| Legal Description | | Lot 3, Block 8, BROOKLYN | |
| Initial Price | \$5,601.00 | Minimum Bid | \$5,601.00 |
| Tract #46 | B22250060 | 140-0080-02140 | City of Hibbing |
| Legal Description | Lot 10, Blo | ock 15, EASTERN ADDITION TO | O HIBBING |
| Initial Price | \$30,300.00 | Minimum Bid | \$5,522.84 |
| Tract #47 | B22250061 | 140-0090-00935 | City of Hibbing |
| Legal Description | Northerly 22 feet of Lot | t 2 AND Southerly 18 feet of Lo | ot 3, Block 4, FAIRVIEW |
| Initial Price | \$48,200.00 | Minimum Bid | \$7,587.22 |
| Tract #48 | B22250062 | 140-0200-01290 | City of Hibbing |
| Legal Description | Lot 1, Bloc | ck 6, ROOSEVELT ADDITION TO | O HIBBING |
| Initial Price | \$7,100.00 | Minimum Bid | \$1,881.03 |
| Tract #49 | B22250063 | 140-0200-02670 | City of Hibbing |
| Legal Description | | | O HIBBING |
| Initial Price | \$89,500.00 | Minimum Bid | \$12,071.86 |
| Tract #50 | B22250064 | 140-0200-02680 | City of Hibbing |
| Legal Description | | Block 11, ROOSEVELT ADDITI | |
| Initial Price | \$351,200.00 | Minimum Bid | \$46,780.54 |
| Tract #51 | B22250065 | 140-0200-02710 | City of Hibbing |
| Legal Description | | Easterly 60 feet, ROOSEVELT | |
| Initial Price | \$2,300.00 | Minimum Bid | \$401.59 |
| I IIIIIai Piice | ⊅∠, ა∪∪.∪∪ | r IIIIIIIIIII BIU | Ф401.59 |

| Tract #52 | B22250066 | 140-0200-02715 | City of Hibbing |
|-------------------|-------------------------------|---|-------------------------|
| Legal Description | Easterly 60 feet of Lots 9, 1 | l0 and 11, Block 11, ROOSEV | ELT ADDITION TO HIBBING |
| Initial Price | \$9,000.00 | Minimum Bid | \$1,397.90 |
| Tract #53 | B22250067 | 140-0200-02740 | City of Hibbing |
| Legal Description | Westerly 65 feet of Lots 1 | 0 and 11, Block 11, ROOSEVE | LT ADDITION TO HIBBING |
| Initial Price | \$16,400.00 | Minimum Bid | \$2,173.31 |
| Tract #54 | B22250068 | 140-0200-02850 | City of Hibbing |
| Legal Description | Lots 21 and 22, | Block 11, ROOSEVELT ADDIT | ON TO HIBBING |
| Initial Price | \$5,700.00 | Minimum Bid | \$942.70 |
| Tract #55 | B22250069 | 140-0240-00320 | City of Hibbing |
| Legal Description | Lot 31 and So | outherly 1/2 of Lot 32, Block 1 | , SUNNYSIDE |
| Initial Price | \$32,200.00 | Minimum Bid | \$6,910.20 |
| Tract #56 | B22250071 | 140-0260-01200 | City of Hibbing |
| Legal Description | Lots 8 and 9, | Block 6, WESTERN ADDITION | TO HIBBING |
| Initial Price | \$57,400.00 | Minimum Bid | \$5,383.16 |
| Tract #57 | B22250072 | 140-0260-02150 | City of Hibbing |
| Legal Description | Lots 10 and 11 | l, Block 9, WESTERN ADDITIO | N TO HIBBING |
| Initial Price | \$41,700.00 | Minimum Bid | \$8,172.59 |
| Tract #58 | B22250073 | 141-0010-02356 | City of Hibbing |
| Legal Description | N1/2 OF N1/2 OF | 2 OF NW1/4 OF SW1/4, Sec 13, Twp 56N, Rge 20W | |
| Initial Price | \$12,700.00 | Minimum Bid | \$1,344.26 |
| Tract #59 | B22250074 | 141-0020-01120 | City of Hibbing |
| Legal Description | NW1/4 of SW1 | /4 EX STOCKPILES, Sec 9, Twp | 57N, Rge 20W |
| Initial Price | \$30,000.00 | Minimum Bid | \$9,233.54 |
| Tract #60 | B22250076 | 142-0026-00250 | City of Hoyt Lakes |
| Legal Description | Lot 4, Blo | ock 3, HOYT LAKES SUBDIVIS | ION NO 5 |
| Initial Price | \$7,900.00 | Minimum Bid | \$1,097.48 |
| Tract #61 | B22250077 | 142-0026-00260 | City of Hoyt Lakes |
| Legal Description | Lot 5, Blo | ock 3, HOYT LAKES SUBDIVIS | ON NO 5 |
| Initial Price | \$4,100.00 | Minimum Bid | \$777.07 |
| Tract #62 | B22250078 | 150-0010-00111 | City of Kinney |
| Legal Description | | Lot 11, Block 1, KINNEY | |
| Initial Price | \$1,400.00 | Minimum Bid | \$376.57 |
| Tract #63 | B22250079 | 150-0025-00900 | City of Kinney |
| Legal Description | Lots 1 | thru 3 AND 5 thru 18, Block 6 | , SPINA |
| Initial Price | \$15,200.00 | Minimum Bid | \$3,255.20 |
| Tract #64 | B22250080 | 150-0025-00930 | City of Kinney |
| Legal Description | | Lot 4, Block 6, SPINA | |
| Initial Price | \$1,700.00 | Minimum Bid | \$684.25 |
| Tract #65 | B22250081 | 150-0025-01350 | City of Kinney |
| Legal Description | | Lots 4 thru 7, Block 8, SPINA | |
| Initial Price | \$5,400.00 | Minimum Bid | \$1,411.80 |

| Tract #66 | B22250082 175-0120-00180 City of Mt Iron | | | |
|---------------------------|---|---|--------------------------------|--|
| Legal Description | N1/2 of N1/2 of Lot 2, Sec 2, Twp 59N, Rge 18W | | | |
| Initial Price | \$15,600.00 | Minimum Bid | \$1,406.36 | |
| Tract #67 | B22250083 | 185-0102-00040 | City of Proctor | |
| Legal Description | OUTLO | T A, LINDQUIST DIVISION PRO | OCTOR | |
| Initial Price | \$4,700.00 | Minimum Bid | \$2,728.07 | |
| Tract #68 | B22250084 | 235-0030-05521 | Town of Balkan | |
| Legal Description | North 1 rod of | NW1/4 of SW1/4, Sec 34, Twp | 59N, Rge 20W | |
| Initial Price | \$135.56 | Minimum Bid | \$135.56 | |
| Tract #69 | B22250085 | 240-0015-01840 | Town of Bassett | |
| | Part of SE1/4 of SW1/4 begin | nning 930 feet West of the Sou | theast corner; thence North | |
| Legal Description | 210 feet; thence West 210 fe | et; thence South 210 feet; the | nce East 210 feet to the Point | |
| | of Be | ginning, Sec 29, Twp 57N, Rge | e 12W | |
| Initial Price | \$61,100.00 | Minimum Bid | \$2,852.99 | |
| Tract #70 | B22250086 | 260-0016-00244 | Town of Biwabik | |
| | West 30 feet of East 792 fee | et of North 165 feet of NE1/4 c | of NW1/4, Sec 35, Twp 58N, | |
| Legal Description | | Rge 16W | , , , , | |
| Initial Price | \$300.00 | Minimum Bid | \$135.56 | |
| Tract #71 | B22250087 | 270-0110-02890 Town of Breitung | | |
| PULLED Legal Description | Outlot C EXCEPT that part commencing at the Northwest corner of NW1/4 of NE1/4 of Section 34, Township 62, Range 15; thence South along West line of forty 520 feet to the Point of Beginning; thence S41DEG35'52"E 104.50 feet; thence S54DEG07'45E 160.10 feet; thence S08DEG19'33"W 8.52 feet; thence N81DEG40'27"W 225.916 feet; thence North 160 feet to the Point of Beginning, SOUDAN | | | |
| Initial Price | \$17,900.00 | Minimum Bid | \$1,762.40 | |
| Tract #72 | B22250088 | 275-0019-00606 | Town of Brevator | |
| Legal Description | That part of NE1/4 of NE1/4, described as follows: Commencing at a point on the east line of NE1/4 of NE1/4, 264 feet South of the Northeast corner; thence West, parallel to the north line of said forty, 165 feet; thence South, parallel to the east line of said forty, 264 feet; thence East, parallel to the north line of said forty, 165 feet to the east boundary line of said forty; thence North along said east boundary line to the point of beginning, EXCEPT the North 246 feet thereof. Sec 24, Twp 50N, Rge 17W | | | |
| Initial Price | \$200.00 | Minimum Bid | \$135.42 | |
| Tract #73 | B22250089 | 305-0010-00543 | Town of Cotton | |
| PULLED | Westerly 200 feet of Easterly 600 feet of Northerly 1100 feet of Govt Lot 2, subject to | | | |
| Legal Description | railway right of way .55 acres, Sec 4, Twp 54N, Rge 16W | | | |
| Initial Price | \$5,700.00 | \$5,700.00 Minimum Bid | | |
| Tract #74 | B22250090 | 330-0010-00300 | Town of Embarrass | |
| Legal Description | LOT 2 & NV | V1/4 OF SE1/4, Sec 3, Twp 60I | N, Rge 15W | |
| Initial Price | \$81,600.00 | Minimum Bid | \$5,368.50 | |
| Tract #75 | B22250092 | 335-0010-05705 | Town of Fairbanks | |
| Legal Description | | North 416 feet of East 208 feet of SE1/4 of NW1/4, Sec 34, Twp 56N, Rge 12W | | |
| Initial Price | | Minimum Bid | \$3,601.31 | |
| | ψου,ουσ.σσ | i iiiiiii Bid | 40,001.01 | |

| Tract #76 | B22250093 | 375-0010-04970 | Town of Gnesen | |
|--|---|--|---|--|
| Legal Description | West 1/2 of NW1/4 EXCEPT that part lying west of county road, | | | |
| Legal Description | Sec 26, Twp 52N, Rge 14W | | | |
| Initial Price | \$138,100.00 | \$138,100.00 <i>Minimum Bid</i> | | |
| Tract #77 | B22250094 | 380-0087-00045 | Town of Grand Lake | |
| Logal Description | Undiv | vided 1/11 interest of Lot 4, Blo | ock 1, | |
| Legal Description | FISH LAI | KE BEACH 4TH ADD T OF GRAI | ND LAKE | |
| Initial Price | \$1,400.00 | Minimum Bid | \$221.86 | |
| Tract #78 | B22250095 | 387-0430-46900 | Town of Greenwood | |
| Legal Description | Lots 33 a | and 34, Block 99, VERMILLION | IGROVE | |
| Initial Price | \$400.00 | Minimum Bid | \$139.71 | |
| Tract #79 | B22250098 | 395-0114-00020 | City of Hermantown | |
| Legal Description | | Tract B, RLS NO. 73 | | |
| Initial Price | \$101,900.00 | Minimum Bid | \$12,495.30 | |
| Tract #80 | B22250099 | 415-0070-02780 | Town of Lakewood | |
| Legal Description | Lot 16, Block 12, EX | ETER FARMS 1ST DIVISION TO | WN OF LAKEWOOD | |
| Initial Price | \$13,000.00 | Minimum Bid | \$858.94 | |
| Tract #81 | B22250100 | 420-0030-02122 | Town of Lavell | |
| PUegal Description | West 312 feet of E | ast 512 feet of South 350 feet | of SW1/4 of SE1/4, | |
| Legal Description | Sec 13, Twp 55N, Rge 20W | | | |
| Initial Price | \$13,300.00 | Minimum Bid | \$1,246.69 | |
| Tract #82 | B22250101 | 440-0020-01285 | Town of Meadowlands | |
| PULLED Legal Description | That part of the NE1/4 of NE1/4 Beginning at the Northeast corner of said Section 10; thence S7DEG33'15"E along East line of Section 10 678.20 feet to the Point of Beginning; thence West 48.32 feet to a point on the East Right of Way line of State Aid Road #7; thence S along said Right of Way 75 feet; thence East 58.27 feet to a point on the East line of Section 10; thence N07DEG33'15"W along East line of Section 10 75.66 feet to the Point of Beginning, Sec 10, Twp | | | |
| | 53N, Rge 18W | | | |
| Initial Price | \$134.99 | Minimum Bid | \$134.99 | |
| Tract #83 | B22250102 | 440-0020-01516 | Town of Meadowlands | |
| That part of the NW1/4 of NW1/4 commencing at the Northwest co the Westerly line of said NW1/4 of NW1/4 840.61 feet to the Point of 190 feet; thence due North 180 feet; thence due West to the We thence Southerly along the Westerly line 181 feet to the Point of B Rge 18W | | t of Beginning; thence due East Westerly line of said quarter; | | |
| Initial Price | i e | | | |
| Tract #84 | \$2,600.00 | Minimum Bid | \$370.59 | |
| | \$2,600.00 B22250104 | Minimum Bid 465-0030-00062 | \$370.59 Town of Morse | |
| Legal Description | B22250104 | | Town of Morse | |
| Legal Description Initial Price | B22250104 | 465-0030-00062 | Town of Morse | |
| - | B22250104 West 200 feet of Govt Lot 4 | 465-0030-00062 , lying North of Highway #169 | Town of Morse , Sec 1, Twp 62N, Rge 13W | |
| Initial Price | B22250104 West 200 feet of Govt Lot 4 \$21,000.00 B22250105 | 465-0030-00062 I, lying North of Highway #169 Minimum Bid | Town of Morse , Sec 1, Twp 62N, Rge 13W \$1,216.58 Town of Pike | |
| Initial Price Tract #85 | B22250104 West 200 feet of Govt Lot 4 \$21,000.00 B22250105 | 465-0030-00062 , lying North of Highway #169 <i>Minimum Bid</i> 505-0015-04520 | Town of Morse , Sec 1, Twp 62N, Rge 13W \$1,216.58 Town of Pike | |
| Initial Price Tract #85 Legal Description | B22250104 West 200 feet of Govt Lot 4 \$21,000.00 B22250105 North 208.7 feet of West 2 | 465-0030-00062 I, lying North of Highway #169 Minimum Bid 505-0015-04520 08.7 feet of NW1/4 of SW1/4, | Town of Morse , Sec 1, Twp 62N, Rge 13W \$1,216.58 Town of Pike Sec 29, Twp 60N, Rge 16W | |
| Initial Price Tract #85 Legal Description Initial Price | B22250104 West 200 feet of Govt Lot 4 \$21,000.00 B22250105 North 208.7 feet of West 2 \$1,900.00 B22250106 | 465-0030-00062 I, lying North of Highway #169 Minimum Bid 505-0015-04520 08.7 feet of NW1/4 of SW1/4, Minimum Bid | Town of Morse , Sec 1, Twp 62N, Rge 13W \$1,216.58 Town of Pike Sec 29, Twp 60N, Rge 16W \$233.96 Town of Sandy | |
| Initial Price Tract #85 Legal Description Initial Price Tract #86 | B22250104 West 200 feet of Govt Lot 4 \$21,000.00 B22250105 North 208.7 feet of West 2 \$1,900.00 B22250106 | 465-0030-00062 I, lying North of Highway #169 Minimum Bid 505-0015-04520 08.7 feet of NW1/4 of SW1/4, Minimum Bid 525-0010-03150 | Town of Morse , Sec 1, Twp 62N, Rge 13W \$1,216.58 Town of Pike Sec 29, Twp 60N, Rge 16W \$233.96 Town of Sandy | |

| Tract #87 | B22250110 | 570-0021-00082 | Town of White | |
|-------------------|---|-------------------------------|---------------------|--|
| Lavel December | Undivided 1/32 interest of Govt Lot 1 Excluding Stockpiles **Embarrass Mine**, Sec 6, | | | |
| Legal Description | | Twp 58N, Rge 15W | | |
| Initial Price | \$800.00 | Minimum Bid | \$185.84 | |
| Tract #88 | B22250111 | 610-0010-02032 | Unorganized 6112 | |
| Legal Description | Undivided 1/4 intere | est of SW1/4 of NW1/4, Sec 14 | l, Twp 61N, Rge 12W | |
| Initial Price | \$13,900.00 | Minimum Bid | \$892.07 | |
| Tract #89 | B22250112 | 610-0010-02052 | Unorganized 6112 | |
| Legal Description | Undivided 1/4 intere | est of NE1/4 of SW1/4, Sec 14 | , Twp 61N, Rge 12W | |
| Initial Price | \$15,700.00 | Minimum Bid | \$999.52 | |
| Tract #90 | B22250113 | 610-0010-02062 | Unorganized 6112 | |
| Legal Description | Undivided 1/4 interst of NW1/4 of SW1/4, Sec 14, Twp 61N, Rge 12W | | | |
| Initial Price | \$17,400.00 | 00 Minimum Bid \$1,18 | | |
| Tract #91 | B22250114 | 610-0010-02102 | Unorganized 6112 | |
| Legal Description | Undivided 1/4 interest of NW1/4 of SE1/4, Sec 14, Twp 61N, Rge 12W | | | |
| Initial Price | \$14,500.00 | Minimum Bid | \$933.30 | |
| Tract #92 | B22250115 | 625-0100-00020 | Unorganized 6113 | |
| Legal Description | Lot 2, WEST BIRCH LAKE ACREAGE 61-13 | | 61-13 | |
| Initial Price | \$7,700.00 | Minimum Bid | \$514.38 | |
| Tract #93 | B22250116 | 625-0100-00030 | Unorganized 6113 | |
| Legal Description | Lot 3, WEST BIRCH LAKE ACREAGE 61-13 | | | |
| Initial Price | \$34,700.00 | Minimum Bid | \$2,769.34 | |



PHONE LIST

Land and Minerals Department St. Louis County, Minnesota

The following is a listing of commonly used phone numbers to check on assessments, zoning, and other regulations. All phone numbers listed below are 218 area code unless noted. A list of all city and township officers and contact information can be found at:

stlouis countymn. gov/departments-a-z/auditor/elections-voting/city-and-township-officers.

| ST. LOUIS COUNTY | |
|---------------------------------------|--------------|
| Area Code | (218) |
| Assessors | 726-2304 |
| Auditor | 726-2380 |
| Economic and Community Development | 733-2755 |
| Environmental Services | 749-9703 |
| Land and Minerals | 726-2606 |
| Planning and Zoning | 471-7103 |
| Recorder's Office | 726-2677 |
| CITIES | |
| Aurora | 229-2614 |
| Babbitt | 827-3464 |
| Biwabik | 865-4183 |
| Brookston | 507-202-8708 |
| Buhl | 258-3226 |
| Chisholm | 254-7902 |
| Cook | 741-4220 |
| Duluth | |
| Planning and Development | 730-5580 |
| Life Safety | 730-4380 |
| Finance | 730-5350 |
| Ely | 365-3224 |
| Eveleth | 744-7444 |
| Floodwood | 476-2751 |
| Gilbert | 748-2232 |
| Hermantown | 729-3600 |
| Hibbing | 262-3486 |
| Hoyt Lakes | 225-2344 |
| Iron Junction | 744-1412 |
| Kinney | 248-7487 |
| Leonidas | 744-1574 |
| McKinley | 749-5313 |
| Meadowlands | 427-2565 |
| Mt. Iron | 748-7570 |
| Orr | 757-3288 |
| Proctor | 624-3641 |
| Rice Lake | 721-3778 |
| Clerk-Treasurer | 721-3778 |
| Zoning Administrator | 721-5001 |
| Tower | 753-4070 |
| Virginia | 748-7500 |
| Winton | 365-5941 |

| TOWNS | |
|----------------|--------------|
| Alango | 780-1182 |
| Alborn | 591-7169 |
| Alden | 591-3918 |
| Angora | 750-7415 |
| Arrowhead | 260-5452 |
| Ault | 848-2400 |
| Balkan | 254-3967 |
| Bassett | 349-8166 |
| Beatty | 750-3364 |
| Biwabik (Town) | 865-4238 |
| Breitung | 559-433-7754 |
| Brevator | 391-3634 |
| Camp 5 | 750-2535 |
| Canosia | 260-5600 |
| Cedar Valley | 320-237-2234 |
| Cherry | 753-6111 |
| Clinton | 744-5591 |
| Colvin | 969-0242 |
| Cotton | 348-5959 |
| Crane Lake | 993-1303 |
| Culver | 453-1128 |
| Duluth (Town) | 525-5705 |
| Eagles Nest | 365-4573 |
| Ellsburg | 729-9185 |
| Elmer | 343-1726 |
| Embarrass | 984-2084 |
| Fairbanks | 616-402-5228 |
| Fayal | 744-2878 |
| Field | 780-7012 |
| Fine Lakes | 390-9249 |
| Floodwood | 485-1508 |
| Fredenberg | 409-1999 |
| French | 969-7936 |
| Gnesen | 721-3158 |
| Grand Lake | 729-8978 |
| Great Scott | 969-2121 |
| Greenwood | 753-2231 |
| Halden | 343-8035 |
| Industrial | 729-5268 |
| Kabetogama | 875-2082 |
| Kelsey | 427-2323 |
| Kugler | 248-0606 |

| nip-officers. | |
|---|----------------|
| Lakewood | 343-9368 |
| Lavell | 290-1266 |
| Leiding | 355-0163 |
| Linden Grove | 909-800-0520 |
| McDavitt | 750-4788 |
| Meadowlands (Town) | 427-2657 |
| Midway | 628-7135 |
| Morcom | 969-5812 |
| Morse | 365-2613 |
| Ness | 343-0541 |
| New Independence | 343-5666 |
| Normanna | 409-1999 |
| North Star | 525-1004 |
| Northland | 345-8225 |
| Owens | 966-1135 |
| Pequaywan | 349-0177 |
| Pike | 248-0336 |
| Portage | 993-2475 |
| Prairie Lake | 393-4132 |
| Sandy | 750-4487 |
| Solway | 729-5134 |
| Stoney Brook | 453-5551 |
| Sturgeon | 969-6381 |
| Toivola | 215-285-8222 |
| Van Buren | 391-0017 |
| Vermilion Lake | 750-4752 |
| Waasa | 290-9290 |
| White | 229-2813 |
| Willow Valley | 750-1699 |
| Wuori | 741-0997 |
| STATE | |
| DNR Waters (Shoreland Permits) | 834-1441 |
| MN Department of Health | 1-800-383-9808 |
| MN Pollution Control Agency | 1-800-657-3864 |
| OTHER | |
| Pike Lake Area Wastewater Collection System (PLAWCS) | 729-9007 |
| Duluth North Shore Sanitary District (DNSSD) | 1-877-824-4871 |



DISCLAIMERS & TERMS

Land and Minerals Department St. Louis County, Minnesota

1. WITHDRAWAL: The right to withdraw or add any properties to this list is hereby reserved by the County Auditor.

2. BIDDING AND SALES:

- **A. PROCESS:** All properties will be sold to the highest responsible bidder at auction. Bidding will begin at the minimum bid specified on the list. If a property is not sold at auction, it may be for sale over-the-counter, on a first come, first served basis, or go to an online auction. The county reserves the right to reject any bidder who has defaulted on a land sale contract or is a prohibited buyer or bidder as defined below.
- **B. SALES:** All sales are final, and no refunds or exchanges are permitted.
- **C. ERRORS**: Buyer agrees to fully cooperate in adjusting for clerical or scrivener's errors on any documentation that is a part of this transaction, including, but not limited to, errors related to the amount of the purchase price or installment payments, the term of the contract, or number of installment payments.
- D. PROHIBITED BUYERS OR BIDDERS: Pursuant to Minnesota Statutes § 282.016, the following persons or entities shall not be allowed to register or participate in the auction, either personally, or as an agent or attorney for a prohibited person or entity: 1) district court administrators, county auditors, treasurer, assessors or supervisors of assessments, land commissioners or assistant land commissioners for tax-forfeited lands, or any deputies or employees of any of the above individuals, 2) a person or entity that owns another property within St. Louis County for which there are delinquent taxes owing, 3) a person or entity that has held a rental license in St. Louis County and the license has been revoked within five years of the date of the auction, or 4) a person or entity that has been a vendee of a contract for purchase of a property offered for sale under Chapter 282, which contract has been canceled within 5 years of the date of the auction. A person prohibited from purchasing property must not directly, or indirectly, have another person purchase a property on behalf of the prohibited buyer for the prohibited buyer's benefit or gain. If a person or entity pre-registers for the auction, the county will perform a search upon receipt of the registration forms to determine if the applicant is a prohibited buyer or bidder. If found to be a prohibited bidder or buyer, notification and explanation will be sent prior to the day of the auction. Those who are prohibited will not be permitted to register or bid on properties at auction. For a person or entity that registers on the day of the auction, the county will perform a search to determine if the applicant is a prohibited buyer or bidder. In the event that it is found the applicant is prohibited, they will not be allowed to register or bid on properties at auction. In the event a winning bid has been awarded to a prohibited bidder or buyer, the person or entity will forfeit their earnest money, and the sale will be nullified as invalid. The property may be re-bid or re-offered at a future auction, at the sole discretion of St. Louis County.
- **E. CONFLICT OF INTEREST:** Minnesota Statute 282.016 prohibits the direct or indirect purchase of tax-forfeited land by a county auditor, county treasurer, county attorney, court administrator of the district court, county assessor, supervisor of assessments, deputy or clerk or an employee of such office, a commissioner for tax-forfeited lands, or an assistant to such commissioner.
- **F. FORMER OWNERS:** If you are a former owner of a property being auctioned, you must pay the minimum bid price or the amount of delinquency, whichever is more, pursuant to Minnesota Statutes § 282.01, Subd. 7.

- **G. FEES**: The County Auditor shall charge and collect in full at the time of sale for the State of Minnesota an assurance fee of 3% of the total sale price. Additional fees such as recording fees, deed fees, and deed taxes will be due and explained at the time of closing.
- I. NON-SUFFICIENT FUNDS CHECK CHARGE: A \$30.00 service charge will be imposed on any dishonored or non-sufficient funds (NSF) check.
- **3. ASSESSMENTS:** Properties offered for sale may be subject to unpaid assessments. Before purchasing, prospective buyers should consult the Finance Department for properties in the City of Duluth, or the City or Township Clerk for all other locations, and/or St. Louis County in respect to any certified, pending or future assessments that may exist. Any municipality or other public authority is authorized to make a reassessment or a new assessment to a property in an amount equal to the remaining unpaid original assessment at the time of forfeiture (Minnesota Statutes §§ 429.071, Subd. 4 and 435.23).
- **4. REAL ESTATE TAXES:** Forfeited property that is repurchased, or sold at a public or private sale, on or before December 31 of an assessment year shall be placed on the assessment rolls for that year's assessment, pursuant to Minnesota Statutes §§ 272.02, Subd. 38(c). If a purchase is made before December 31, taxes will be payable for the following year.
- **5. ZONING**: Properties sold through this auction are subject to local zoning ordinances. Contact your local zoning administrator to obtain copies of these ordinances. No structure or part thereof shall be erected, constructed, moved, or structurally altered, and no land shall change in use until the local zoning authority has approved and issued a permit, if applicable. St. Louis County makes no warranty that the properties are "buildable". It is the sole responsibility of prospective buyers to be fully informed prior to purchasing, and the county encourages prospective buyers to contact the local land use and zoning authorities where the properties are located for information about building codes, zoning laws, or other information that affect the properties.
- **6. SUBJECT TO**: All sales are subject to existing liens, leases, easements, deed restrictions, dedications, and rights-of-way.
- **7. PROPERTY BOUNDARIES:** Property boundaries shown on any web or paper maps provided by the county are for reference only and are subject to change. Prospective buyers should consult licensed surveyors to determine legal boundaries. St. Louis County is not responsible for locating or determining property lines or boundaries.
- **8. WETLANDS AND FLOODPLAINS**: St. Louis County has not performed any wetland delineation on properties offered for sale, unless otherwise noted. No refunds will be made due to presence of wetlands, floodplains, or any other environmental condition that may be present. It is the buyer's sole responsibility to research, inspect, and review a property prior to purchasing.
- **9. RESTRICTIVE COVENANTS**: Some non-platted properties listed for sale may contain non-forested marginal land or wetlands as defined in Minnesota Statutes. The deeds for these properties will contain a restrictive covenant, which will prohibit enrollment of the properties in a state funded program providing compensation for conservation of marginal land or wetlands. Notice of the existence of non-forested marginal land or wetlands will be available to prospective buyers upon request.
- **10. MINERAL RIGHTS:** Minerals in tax-forfeited land and tax-forfeited stockpiled metallic minerals or materials are subject to mining (mineral rights). Mineral rights are retained by the State of Minnesota.



DISCLAIMERS & TERMS

Land and Minerals Department St. Louis County, Minnesota

11. PROPERTY CONDITION:

- **A. SOLD "AS IS":** All properties are sold "as is" and may not conform to local building and zoning ordinances. St. Louis County makes no warranty that the land is "buildable". It is the sole responsibility of prospective buyers to be fully informed prior to purchasing. Buyers are encouraged to contact the local land use and zoning authority where the properties are located for information about building codes, zoning laws, or other municipal information that may affect the properties. Buyers will be required to sign the "Buyer's 'As Is' Addendum" as part of the Terms of Sale, which will be available for review prior to the auction.
- **B. LEAD**: Some properties may present exposure to lead from lead-based paint that may place young children at risk of developing lead poisoning. If you are interested in purchasing a single-family dwelling built prior to 1978, you have the right to conduct a risk assessment or inspection for lead-based paint hazards at your expense at least ten (10) days before the sale date. Please contact the Land and Minerals Department, Government Services Center, 320 West 2nd Street, Suite 302, Duluth, MN 55802, Phone No. 218-726-2606, to arrange a time to conduct such assessment or inspection.
- C. RADON WARNING STATEMENT: The Minnesota Department of Health strongly recommends that ALL homebuyers have an indoor radon test performed prior to purchase or taking occupancy, and recommends having the radon levels mitigated if elevated concentrations are found. Every buyer of an interest in residential real property is notified that the property may present exposure to dangerous levels of indoor radon gas that may place the occupants at risk of developing radon-induced lung cancer. Radon, a Class A human carcinogen, is the leading cause of lung cancer in nonsmokers and the second leading cause overall. The seller of any interest in residential real property is required to provide the buyer with any information on radon test results of the dwelling. St. Louis County has not performed and is not aware of any radon testing on properties offered for sale, unless otherwise noted. The county will provide a copy of the Minnesota Department of Health's "Radon in Real Estate Transactions" publication to any buyer of residential tax-forfeited property.

- **D. TESTING:** Buyers are able to obtain authorization from St. Louis County to perform soil testing, at their own expense, before purchasing a property. The sale will not be rescinded if soil problems of any type are discovered after the sale.
- **E. TITLE**: Neither the county nor the State of Minnesota warrants the condition of title. Buyer will receive documentation regarding purchase at the time of sale and/or the Commissioner of Revenue will issue a deed from the State of Minnesota after full payment is made. Tax forfeiture will create a break in the chain of title. SELLER CONVEYS TAX TITLE, and the services of an attorney may be necessary to make the title marketable.
- **F. HAZARD MATERIALS INDEMNIFICATION:** The buyer shall indemnify St. Louis County and/or the State of Minnesota for environmental contamination arising or resulting from the buyer's use and occupancy of the purchased property.
- **G. HISTORY**: St. Louis County makes no representations regarding the history or condition of the properties offered for sale. It is the buyer's sole responsibility to research the history and condition of any property that buyer wishes to purchase.
- **12. MORTGAGES AND OTHER LIENS**: It is advised that all buyers consult a real estate attorney prior to purchasing tax-forfeited properties with unsatisfied mortgages and/or other liens held against them.
- **13. LEGAL COUNSEL**: In order to protect your legal interests, we recommend that you consult with a real estate attorney regarding installment contracts, title issues, boundary issues, assessments, mortgages, and other legal matters.
- **14. ACCESS:** ST. LOUIS COUNTY MAKES NO REPRESENTATIONS, WARRANTIES, OR GUARANTEES WITH RESPECT TO ACCESS TO TAXFORFEITED PROPERTIES OFFERED FOR SALE. ALL PROPERTIES ARE SOLD AS IS, WITHOUT WARRANTIES OR REPRESENTATION OF ANY KIND.

Q&A

1. WHAT IS THE DATE, TIME AND LOCATION OF YOUR TAX SALE?

Our next state tax-forfeited land sale will be online at: publicsurplus.com. This minimum bid new forfeiture auction will open on June 12 and close on June 26. The list and additional information can be found on our website at: stlouiscountymn. gov/landsales. Additional listings will be available approximately one month before the sales begins.

2. WHEN AND WHERE ARE YOUR TAX SALES ADVERTISED?

The land sales are advertised in the official newspapers of the county (currently the Duluth News Tribune duluthnews.com and the Cook News Herald which also publishes notices online to mnpublicnotice.com) and on our website: stlouiscountymn. gov/landsales. Flyers with a QR code link to our website can be picked up at St. Louis County offices or from one of our multiple area-wide distribution sites.

3. HOW AND WHEN DO I REGISTER FOR YOUR TAX SALES?

You can pre-register by filling out our online Registration Form found on our website: stlouiscountymn.gov/landsales. Registration with St. Louis County is not necessary to participate in the Public Surplus auction, but it is required if you are the successful bidder. Note: you will need to register with Public Surplus to bid on online auctions at: publicsurplus.com. Contact Public Surplus via email or their chat function if you have questions about using their website.

4. WHAT HAPPENS TO PROPERTIES THAT DO NOT SELL AT NEW FORFEITURE AUCTION? ARE THEY STILL AVAILABLE FOR PURCHASE?

Properties that do not sell at the initial auction may be purchased over-the-counter, first come, first served, until they go to minimum bid online auction. Properties that do do sell at the minimum bid auction will no longer be available for purchase



BEST PRACTICES

Land and Minerals Department St. Louis County, Minnesota

BEST PRACTICES OF MN STATE TAX-FORFEITED LANDS USE

An overview of activities you can and cannot partake in on State of Minnesota Tax-Forfeited lands managed by the St. Louis County Land and Minerals Department.

YOU CAN:

- Hunt on MN State Tax-Forfeited land. (All federal, state, and local laws and regulations apply.)
- Gather on MN State Tax-Forfeited land. (All federal, state, and local laws and regulations apply.)
- Enjoy authorized trails and recreate on MN State Tax-Forfeited land. (All federal, state, and local laws and regulations apply.)


YOU CANNOT:

- Dispose of garbage, refuse, or electronics on MN State Tax-Forfeited land.
- Build a structure or fixture (this includes but is not limited to a shed, lean-to, garage, fence, barricade, or gate) on MN State Tax-Forfeited land.
- Park your vehicle frequently on MN State Tax-Forfeited land (for example, if you have a tax-forfeited lot near your house or work, you are not allowed to park without a permit or lease).
- Construct permanent deer stands on MN State Tax-Forfeited land.
- Cut trees or any other vegetation without a permit or lease on MN State Tax-Forfeited land. This includes harvesting of dead and down trees.

- Access MN State Tax-Forfeited land through private property without permission.
- Place fill on MN State Tax-Forfeited land without a permit.
- Place any type of sign, including "No Trespassing" or "Private Property," on MN State Tax-Forfeited land.
- Construct or create parking areas or access routes of any material including sand, gravel, asphalt or concrete on MN State Tax-Forfeited land.
- Construct or create garden areas, including raised beds and fences, on MN State Tax-Forfeited land without the proper lease issued by the Land and Minerals Department.







UNORGANIZED 61-13
TOIN-R-13W

AR
LAKE
PARK

Bas Island Lake

PARK

Bas Island Lake

PARK

Bas Island Lake

PARK

Bas Island Lake

Bas Island L

Mobile App: The St. Louis County Land Atlas & Plat Book is available from a mobile app. No cellular connection needed! GPS-enabled plat book content for iOS and Android devices (phone / tablet) for quick access to land information in the field. Use your device to locate your position on the map, draw & measure, record GPS tracks, and more. Purchase maps for the entire county or half county (north or south). Maps for the app will be updated annually between print editions at no additional cost.



More Info at www.stlouiscountymn.gov/platbooks

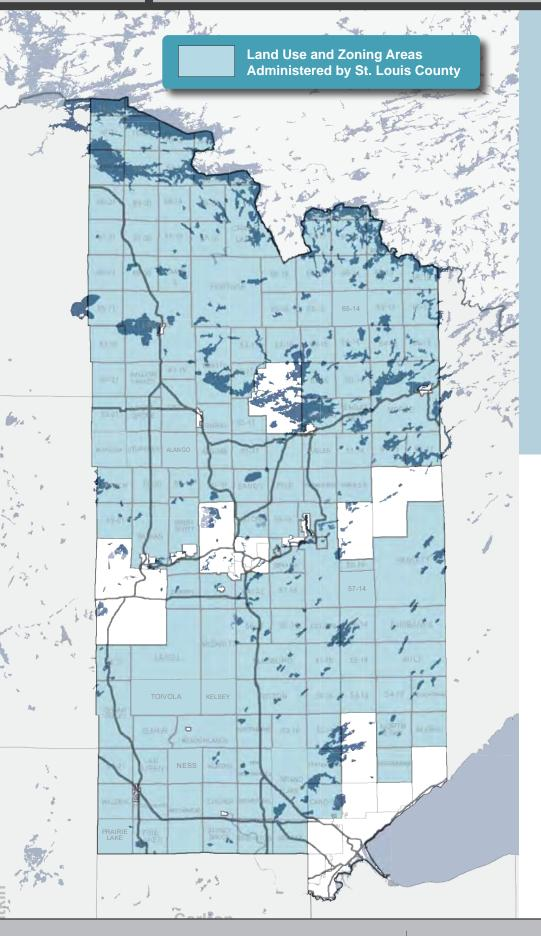


E 80 70



ZONING AND DEVELOPMENT

Land and Minerals Department St. Louis County, Minnesota



COUNTY ZONING AREAS

If you plan to purchase and develop tax-forfeited property in the blue areas on the adjacent map, please contact the St. Louis County Planning and Zoning Department at:

Duluth and Virginia Offices: **218-471-7103**

DEVELOPMENT SERVICES

- Residential
- Accessory
- Commercial
- Industrial
- Subdivision Platting

REVIEW SERVICES

- Zoning
- Wetlands
- Parcel

LOCAL ZONING AREAS

If you plan to purchase and develop

tax-forfeited property in the white areas on the adjacent map, please contact your local units of government at the phone number listed in the directory available in this booklet.

Cities: Aurora, Babbitt, Biwabik, Brookston, Buhl, Chisholm, Cook, Duluth, Ely, Eveleth, Floodwood, Gilbert, Hermantown, Hibbing, Hoyt Lakes, Iron Junction, Kinney, Leonidas, McKinley, Meadowlands, Mountain Iron, Orr, Proctor, Rice Lake, Tower, Virginia, Winton

Townships: Duluth, Gnesen, Lakewood, Midway

Local Zoning

If you live in one of the communities below, contact them with your development and Zoning questions.



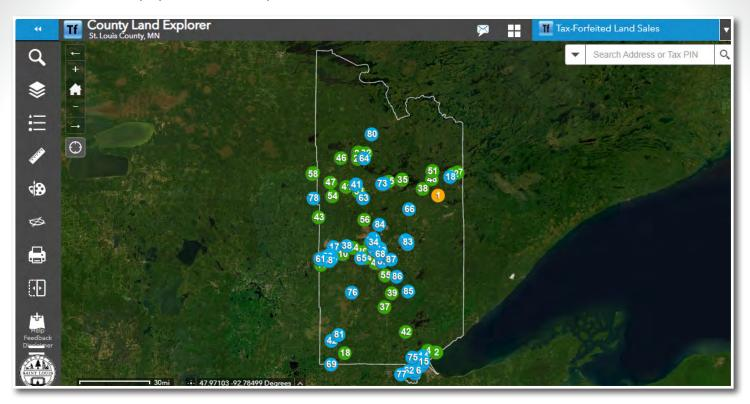
MAPPING- AUCTION AND AVAILABLE LIST

Land and Minerals Department St. Louis County, Minnesota

County Land Explorer

Mapping of St. Louis County Tax-Forfeited Land Sales

The St. Louis County Land Explorer is an interactive web mapping application providing the ability to find and map St. Louis County land record data. This map application allows users to view tax-forfeited property available at the upcoming public auction, tax-forfeited properties available to purchase over the counter, and former shoreland lease lot sales.



Web Link: http://www.stlouiscountymn.gov/explorer

About App: stlouiscountymn.gov/LANDPROPERTY/Maps/MappingApplications/CountyLandExplorer.aspx

To View

Step 1: Open County Land Explorer



Step 2: Select "Tax-Forfeited Land Sales"



Step 3: Search by address or parcel number





St. Louis County, Minnesota

ONLINE TAX-FORFEITED PROPERTY AUCTION

Land and Minerals Department

Structures

Recreational Land

Investment Property

Lakeshore



This sale is governed by Minnesota Statute 282.005. All sales must be paid in full.

Barrier Free: All St. Louis County auctions are accessible to people with disabilities. Attempts will be made to accommodate any other individual needs for special services. Please contact the St. Louis County Land and Minerals Department at 218-726-2606 prior to the auction so necessary arrangements can be made.

Notice: Tracts shown in this booklet will be auctioned beginning at the initial price that is listed on each tract. Purchase offers for less than the initial sale price will not be accepted. Contact any of our Land and Minerals Department offices for further questions.