


# Land and Minerals Department

Sealed Bid Timber Auction February 16, 2023 9:30 a.m.



Government Services Center 320 West 2nd Street, Suite 302 Duluth, MN 55802 218-726-2606 Pike Lake Area Office 5713 Old Miller Trunk Hwy Duluth, MN 55803 218-625-3700 Virginia Area Office 7820 Highway 135 Virginia, MN 55792 218-742-9898

#### NOTICE OF ST. LOUIS COUNTY SEALED BID PUBLIC TIMBER AUCTION

Notice is hereby given that the St. Louis County Auditor shall sell to the highest bidder the designated timber located on the following described parcels of land forfeited to the state for the nonpayment of taxes, which have been classified and appraised as provided by Minnesota Statutes 282.04, Subd. 1(1982); and that this auction may include other lands which the St. Louis County Land and Minerals Department is authorized to manage, subject, in part, to the following conditions:

- To be eligible to bid at a St. Louis County Timber auction, a Responsible Operator Application Form must be on file at the St. Louis County Land and Minerals Department, 320 West 2nd Street, Suite 302, Duluth, MN 55802, at least 2 (two) working days prior to the auction. An application can be obtained at any Land and Minerals Department Office.
- 2. The timber will be sold to the highest bidder but for not less than the total appraised **Tract Value**. A <u>bid value per unit</u> must be indicated for each species listed. This bid value will be applied to each specie. Bid value per unit must meet or exceed the appraised bid value per unit. St. Louis County reserves the right to accept or reject any or all bids.
- 3. All bid forms must be received in the Land and Minerals Department by **4:30 P.M.** on February 15th. All bids must be on the official bid form.
- 4. A \$300 bid bond, i.e. personal check, payable to the **St. Louis County Auditor** is required and must be included with the bid form. One bid bond will cover all tract bids and will be returned if the bids are not the successful bidder. For a successful bidder, the bid bond will be applied to the down payment on the first tract awarded.
- 5. Successful bidders will have **10 business days** to submit a check, payable to the County Auditor, for **15%** of the appraised tract value for each tract awarded. Failure to make any or all of these down payments on time will result in the forfeiture of the bid bond. Successful bidders will be notified by mail.
- 6. Should the successful bidder not submit the down payment on time, the sale may be awarded to the next highest bidder. In the case of tie bids, the successful bidder will be decided by the toss of a coin by the Auditor.
- 7. St. Louis County has developed an Environmental Management System to assist it in meeting the Sustainable Forestry Initiative (SFI) standard and is certified to this standard.
- Many of the tracts have special requirements. The St. Louis County Land and Minerals Department offers sales of various sizes, species and products to meet the needs of a wide variety of purchasers. There are some sales offered on this auction that allow the purchaser to decide if they want to purchase the sale as offered, either all species scaled or a mix of scaled and SOAV species, or choose to have all the species sold as SOAV. These are identified with the following sentence in the comments of each tract: "The purchaser has the option to purchase this sale as advertised or to purchase all species as Sold On Appraised Volume (SOAV)". If there is any conflict between the Timber Sale Package and this advertisement, the Timber Sale Package is the controlling document. The Timber Sale Package contains maps, volume and values, contract information and harvest provisions, and is available at the applicable AREA OFFICE listed below or on the county website: STLOUISCOUNTYMN.GOV.

Pike Lake Area Mark Pannkuk, Area Land Manager 5713 Old Miller Trunk Highway Duluth, MN 55811

218-625-3700

Virginia Area
Dave Skurla, Area Land Manager
7820 Highway 135
Virginia, MN 55792

218-742-9898

Sale will be held at:

St. Louis County Land and Minerals Department Government Services Center 320 West 2nd Street, Suite 302 Duluth, MN 55802

9:30 A.M.—February 16, 2023

St. Louis County Land and Minerals Department does not accept cash payments.

Payment must be made by Check or Money Order.

#### Please Note:

Successful bidders of sales with the option of choosing Sold On Appraised Volume (SOAV) will have ten (10) business days to choose the option for the sale(s). A \$300 bid bond, i.e. personal check, payable to the St. Louis County Auditor is required and must be paid the day of the auction. One bid bond will cover all purchased tracts that have an SOAV option.

Successful bidders using a Letter of Credit to secure the purchase of a sale will have ten (10) business days to provide the Letter of Credit to the Land and Minerals Department. A \$300 bid bond, i.e. personal check, payable to the St. Louis County Auditor is required and must be paid the day of the auction. One bid bond will cover all purchased tracts that will be secured by Letter of Credit.

Timber Sale Operators must have the following minimum training for at least the owner of the firm and the foreman who will supervise the logging on St. Louis County Lands:

- Master Logging Certification; or
- Minnesota Logger Education (MLEP) Member in Good Standing; or SFI Training FISTA member; or
- Training equivalent to the Minnesota SFI Implementation Committee Training Standard for a trained Professional Logger.

All field employees must have training in best management practices.

Published as follows is the list of timber to be offered at sealed bid public auction sale as announced and advertised in the official newspaper within this county.







Tract #: 1 Virginia Area C19230001

Total Appraised: \$23,887.45

Down Payment Required: \$3,583.12

Twp. 64N Rge. 17W Sec. 3

Sale Administrator: Hayden Pocquette

Total Acres: 58.1

**Expires: 4/15/2026** 

48° 3.630' N 92° 29.324' W

Blocks: 3

Species	Sticks	Dia.
Aspen	3.9	12.1
Balsam Fir	2.7	7.9
Birch	3.0	8.0
Maple-Red	2.3	7.3
Pine-Jack	4.6	12.5
Spruce-White	5.3	13.7

C23-641703

#### **Comments:**

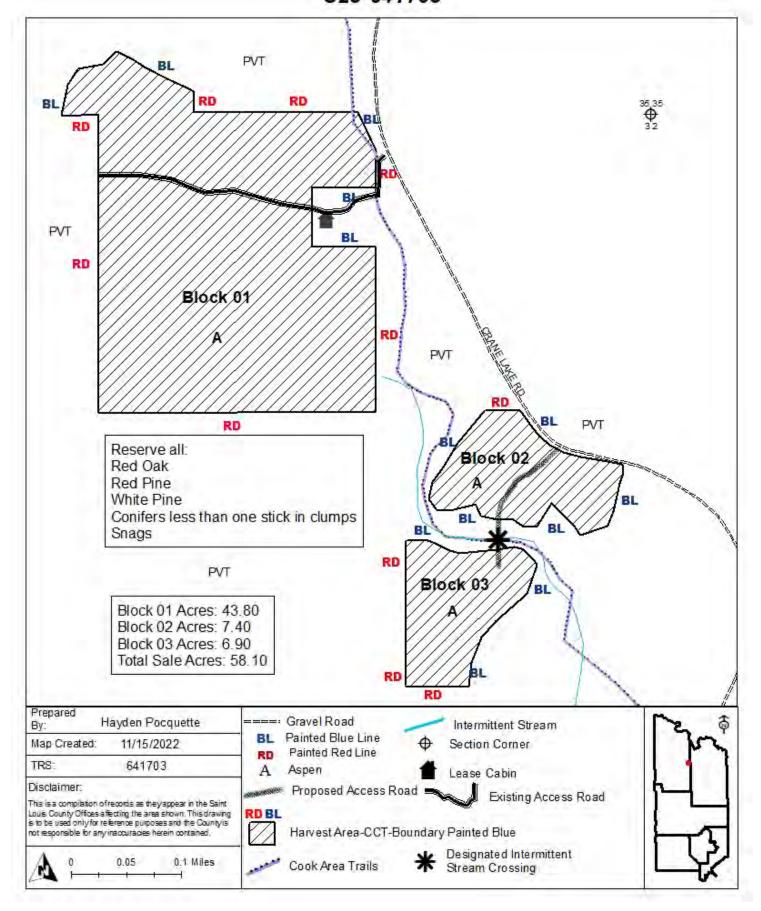
- Whole tree chipping/grinding will not be allowed.
- All species will be scaled.

Block	Operational Periods
1. 2. 3	Frozen ground or Dry soil after July 1st

SOAV	Product	No Bid	<b>Total Volume</b>	Α	ppraised V	alue	<b>Total Value</b>
Total	For All Blocks						
	Aspen pulpwood		786 Cords	@	\$23.83	=	\$18,730.38
	Balsam Fir pulpwood		220 Cords	@	\$9.58	=	\$2,107.60
	Birch pulpwood		149 Cords	@	\$6.31	=	\$940.19
	Red Maple pulpwood		90 Cords	@	\$5.00	=	\$450.00
	Jack Pine pulpwood		64 Cords	@	\$16.26	=	\$1,040.64
	White Spruce pulpwood		37 Cords	@	\$16.72	=	\$618.64
			7	otal	Appraised	Value:	\$23,887.45

Volume Per Block	Block 1	Block 2	Block 3
Aspen pulpwood	640	71	75
Balsam Fir pulpwood	169	15	36
Birch pulpwood	106	13	30
Red Maple pulpwood	89		1
Jack Pine pulpwood	28	33	3
White Spruce pulpwood	25	10	2

# St. Louis County C23-641703









Tract #: 2 Virginia Area C19230002

Total Appraised: \$557.00

Down Payment Required: \$83.55

**Expires: 4/15/2026** 

Twp. 64N Rge. 18W Sec. 14

Sale Administrator: Shontel Adam

48° 1.736' N 92° 35.955' W

Total Acres: 21 Blocks: 1

Species	Sticks	Dia.
Aspen	4.3	10.8
Maple-Red	2.2	6.9
Pine-Jack	5.1	11.8
Spruce-White	4.9	9.7
Spruce-Black	4.0	7.4
Birch	2.7	10.5

C23-641814

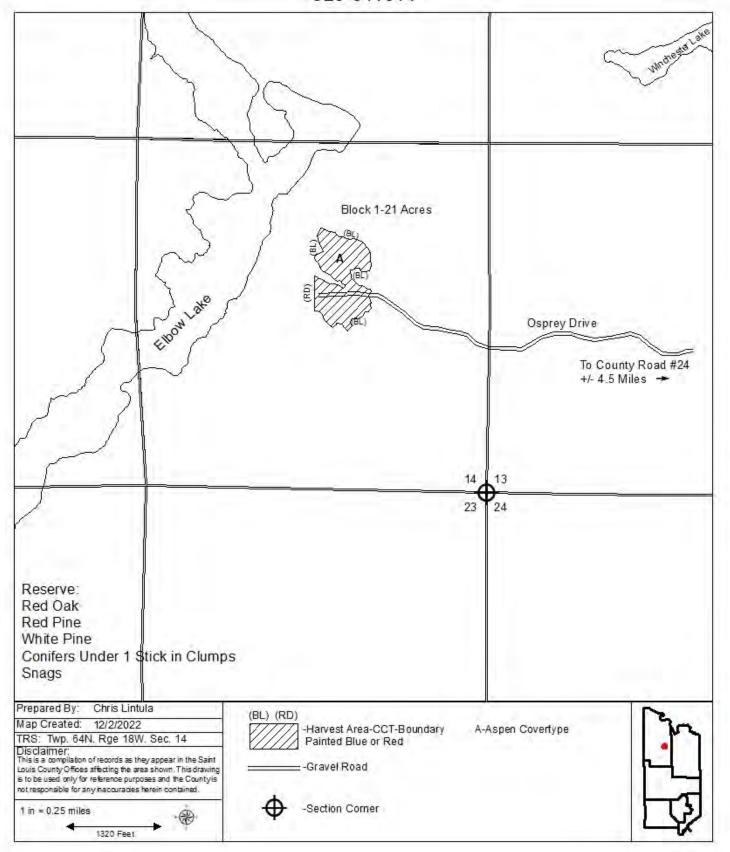
## Comments:

- This sale is being reoffered with reduced prices.
- All timber must be scaled.

#### **Operational Periods:**

Block		Operational Periods						
1		Frozen ground or Dry so	il after July 1st					
SOAV	Product		No Bid	<b>Total Volume</b>	Α	ppraised V	alue	<b>Total Value</b>
Total	For All Block	S						
	Aspen pul	pwood		224 Cords	@	\$2.00	=	\$448.00
	Birch pulp	wood		10 Cords	@	\$1.00	=	\$10.00
	Red Maple	e pulpwood		36 Cords	@	\$1.00	=	\$36.00
	<b>Jack Pine</b>	pulpwood		28 Cords	@	\$1.00	=	\$28.00
	Black Spru	ice pulpwood		14 Cords	@	\$1.00	=	\$14.00
	White Spr	uce pulp & bolts		21 Cords	@	\$1.00	=	\$21.00
				7	otal	Appraised	Value:	\$557.00

# St. Louis County C23-641814





Tract #: 3 Virginia Area C19230003 **Total Acres: 41.8** 

Total Appraised: \$18,865.72 **Down Payment Required:** \$2,829.86

**Expires: 4/15/2026** 

48° 6.281' N 92° 32.828' W

Twp. 65N Rge. 17W Sec. 20

**Sale Administrator: Hayden Pocquette** 

Blocks: 2

Species	Sticks	Dia.
Aspen	4.5	10.5
Balsam Fir	3.6	7.9
Maple-Red	2.3	7.4
Birch	3.2	8.6
Spruce-Black	5.2	11.7
Pine-Jack	5.4	14.9

C23-651720

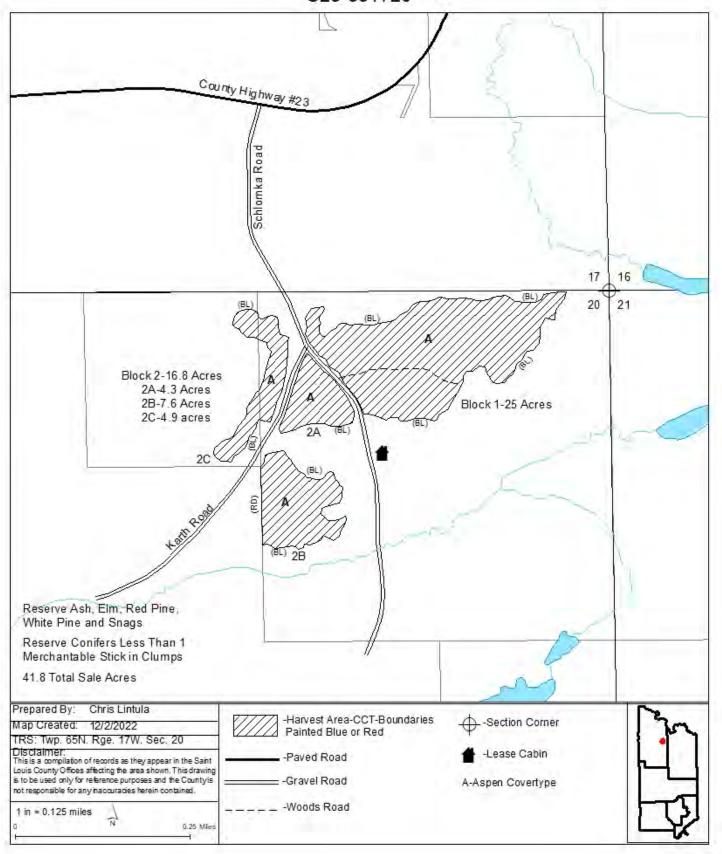
## **Comments:**

- All species must be scaled.

SOAV	Product	No Bid	<b>Total Volume</b>	A	ppraised V	alue	Total Value
Total	For All Blocks						
	Aspen pulpwood		617 Cords	@	\$23.83	=	\$14,703.11
	Balsam Fir pulpwood		251 Cords	@	\$9.58	=	\$2,404.58
	Birch pulpwood		36 Cords	@	\$6.31	=	\$227.16
	Red Maple pulpwood		74 Cords	@	\$5.00	=	\$370.00
	Jack Pine pulpwood		25 Cords	@	\$16.26	=	\$406.50
	Black Spruce pulpwood		27 Cords	@	\$19.27	=	\$520.29
	White Spruce pulpwood		14 Cords	@	\$16.72	=	\$234.08
			1	otal	Appraised	Value:	\$18,865.72

Volume Per Block	Block 1	Block 2
Aspen pulpwood	370	247
Balsam Fir pulpwood	145	106
Birch pulpwood	28	8
Red Maple pulpwood	51	23
Jack Pine pulpwood	21	4
Black Spruce pulpwood	16	11
White Spruce pulpwood	14	

# St. Louis County C23-651720







Tract #: 4 Virginia Area C19230004 Total Acres: 72.4

Total Appraised: \$33,261.39

Down Payment Required: \$4,989.21

Expires: 4/15/2026

Twp. 65N Rge. 17W Sec. 28, 29

**Sale Administrator: Casey Anderson** 

48° 5.168' N 92° 32.285' W

Blocks: 1

Species	Sticks	Dia.
Aspen	4.4	10.5
Balsam Fir	3.0	7.9
Maple-Red	2.2	8.0
Birch	3.1	8.9
Pine-Jack	4.1	10.8
Spruce-Black	3.5	7.9

C23-651728

#### **Comments:**

- All species will be scaled.

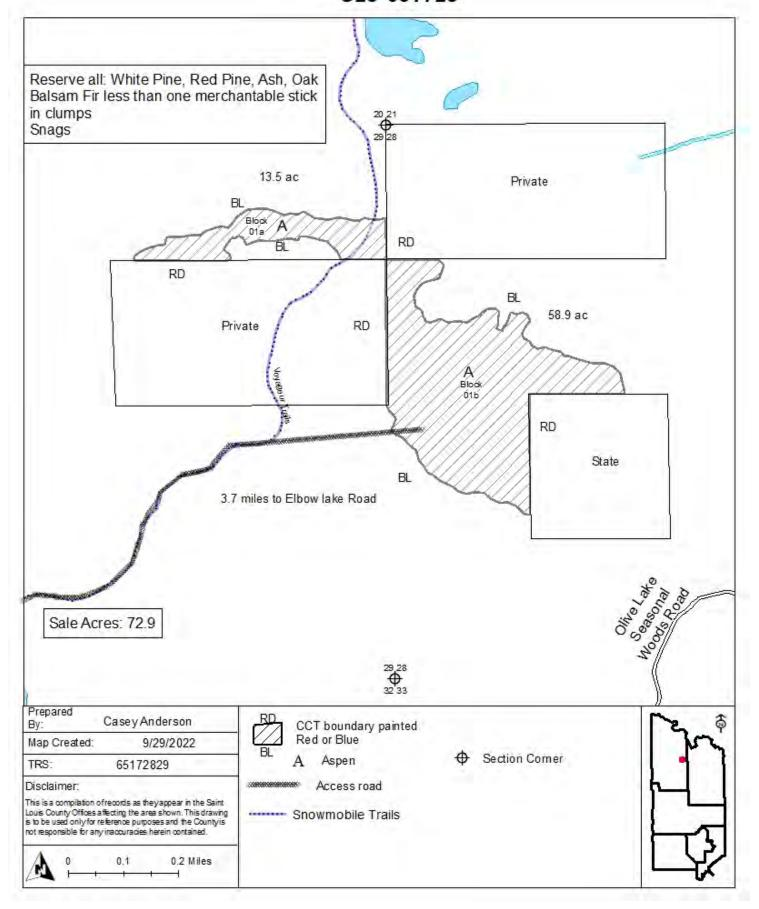
#### Access:

Access will use part of the Voyaguer Trail snowmobile trail system.

Block	Operational Periods
1	Frozen ground

SOAV	Product	No Bid	<b>Total Volume</b>	A	ppraised V	alue	<b>Total Value</b>
Total	For All Blocks						
	Aspen pulpwood		1067 Cords	@	\$23.83	=	\$25,426.61
	Balsam Fir pulpwood		279 Cords	@	\$9.58	=	\$2,672.82
	Birch pulpwood		116 Cords	@	\$6.31	=	\$731.96
	Red Maple pulpwood		239 Cords	@	\$5.00	=	\$1,195.00
	Jack Pine pulpwood		97 Cords	@	\$16.26	=	\$1,577.22
	Black Spruce pulpwood		69 Cords	@	\$19.27	=	\$1,329.63
	White Spruce pulpwood		19 Cords	@	\$16.72	=	\$317.68
	Tamarack pulpwood		3 Cords	@	\$3.49	=	\$10.47
				otal	Appraised	Value:	\$33,261.39

# St. Louis County C23-651728









Sale Administrator: Shontel Adam

Twp. 65N Rge. 19W Sec. 12

Tract #: 5 Virginia Area C19230005 Total Acres: 30.9 C23-651912

Total Appraised: \$30,183.03

Down Payment Required: \$4,527.45

Expires: 4/15/2026 48° 7.452' N 92° 43.919' W

Blocks: 1

Species	Sticks	Dia.
Aspen	5.6	9.4
Balsam Fir	3.3	7.4
Birch	3.2	7.8
Maple-Red	2.1	17.6
Spruce-White	7.0	11.0
Pine-Jack	3.5	8.0

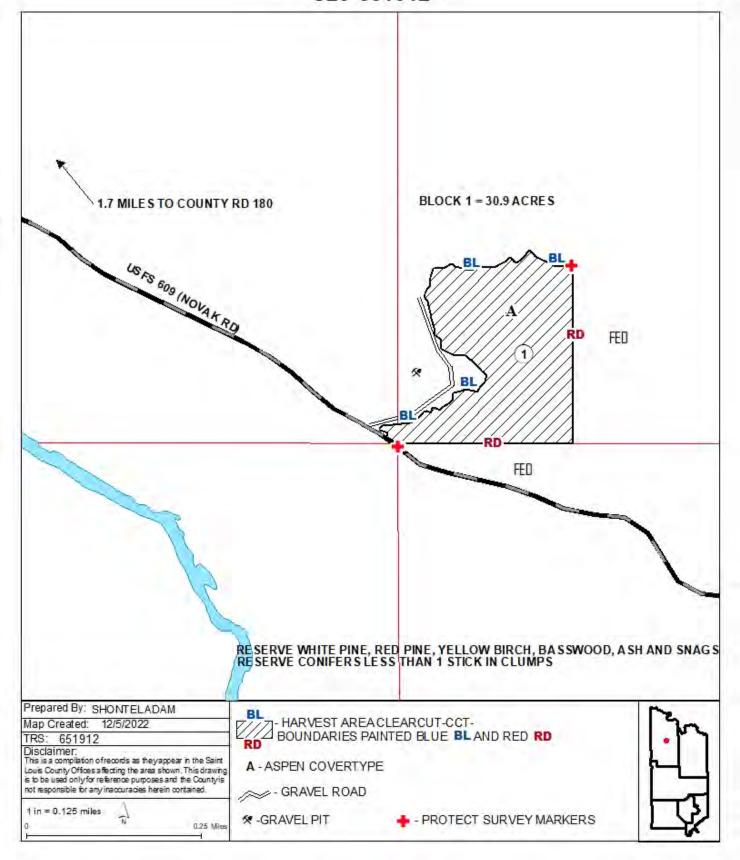
#### Comments:

- The purchaser will be required to secure a Road Use Permit from the USFS LaCroix Ranger District in Cook, MN. The Road Use Permit will involve road toll fees or a maintenance agreement.
- All species must be scaled.

Block	Operational Periods
1	Frozen ground or Dry soil after July 1st

SOAV	Product	No Bid	<b>Total Volume</b>	Apprais	ed Value	<b>Total Value</b>
Total	For All Blocks					
	Aspen pulpwood		985 Cords	@ \$28.	59 =	\$28,161.15
	Balsam Fir pulpwood		102 Cords	@ \$11.4	<b>19</b> =	\$1,171.98
	Birch pulpwood		66 Cords	@ \$7.5	7 =	\$499.62
	Red Maple pulpwood		32 Cords	@ \$6.0	0 =	\$192.00
	Jack Pine pulpwood		4 Cords	@ \$19.	51 =	\$78.04
	White Spruce pulpwood		4 Cords	@ \$20.	)6 =	\$80.24
			Т	otal Appra	ised Value:	\$30,183.03

## St. Louis County C23-651912









Tract #: 6 Virginia Area C19230006 Total Acres: 27.1 Blocks: 1 C23-652014

Total Appraised: \$4,610.88

Down Payment Required: \$691.63

Expires: 4/15/2026

Twp. 65N Rge. 20W Sec. 11, 14

Sale Administrator: Hayden Pocquette

48° 7.242' N 92° 52.003' W

Species	Sticks	Dia.
Pine-Norway	5.7	17.4
Aspen	5.3	14.4
Birch	3.2	8.4
Balsam Fir	1.9	5.9
Maple-Red	2.1	7.1
Spruce-White	3.0	8.7

#### Comments:

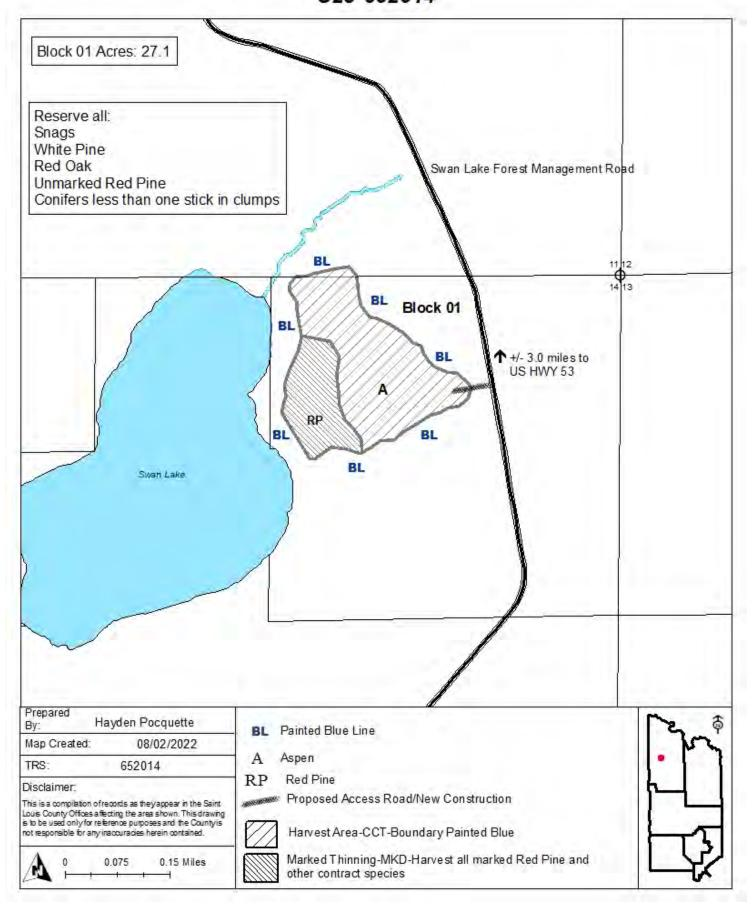
- Harvesting the residual tops or whole tree chipping/grinding will not be allowed.
- This sale does not meet our cruising error standards. Please talk to the Sale Administrator for more information.
- All species will be scaled.
- This sale is being reoffered with reduced prices.

## **Operational Periods:**

- Clearcut Area: July 1 to frozen ground for Block 1  $\,$
- Thinning Area: August 1 to March 15 for Block 1

Block		<b>Operational Periods</b>						
1		Frozen ground or Dry soil a	fter July 1st					
SOAV	Product		No Bid	<b>Total Volume</b>	A	ppraised V	alue	<b>Total Value</b>
Total	For All Block	(S	_					
	Aspen pu	lpwood		182 Cords	@	\$12.37	=	\$2,251.34
	Balsam Fi	r pulpwood		52 Cords	@	\$7.22	=	\$375.44
	Birch pul	owood		56 Cords	@	\$3.53	=	\$197.68
	Red Mapl	e pulpwood		41 Cords	@	\$2.08	=	\$85.28
	Jack Pine	pulpwood		7 Cords	@	\$11.54	=	\$80.78
	Norway P	ine pulp & bolts		60 Cords	@	\$20.94	=	\$1,256.40
	White Sp	ruce pulpwood		36 Cords	@	\$10.11	=	\$363.96
				-	Γotal	Appraised	Value:	\$4,610.88

# St. Louis County C23-652014









Tract #: 7 Virginia Area C19230007 Total Acres: 50.6

Blocks: 1

C23-671706

Total Appraised: \$28,959.58

Down Payment Required: \$4,343.94

Twp. 67N Rge. 17W Sec. 6

48° 18.687' N 92° 34.189' W

Sale Administrator: Shontel Adam

Species	Sticks	Dia.
Aspen	5.8	11.3
Balsam Fir	4.0	7.6
Pine-Jack	5.3	8.6
Birch	3.1	7.1
Spruce-Black	3.7	7.6
Spruce-White	4.3	10.1

#### Comments:

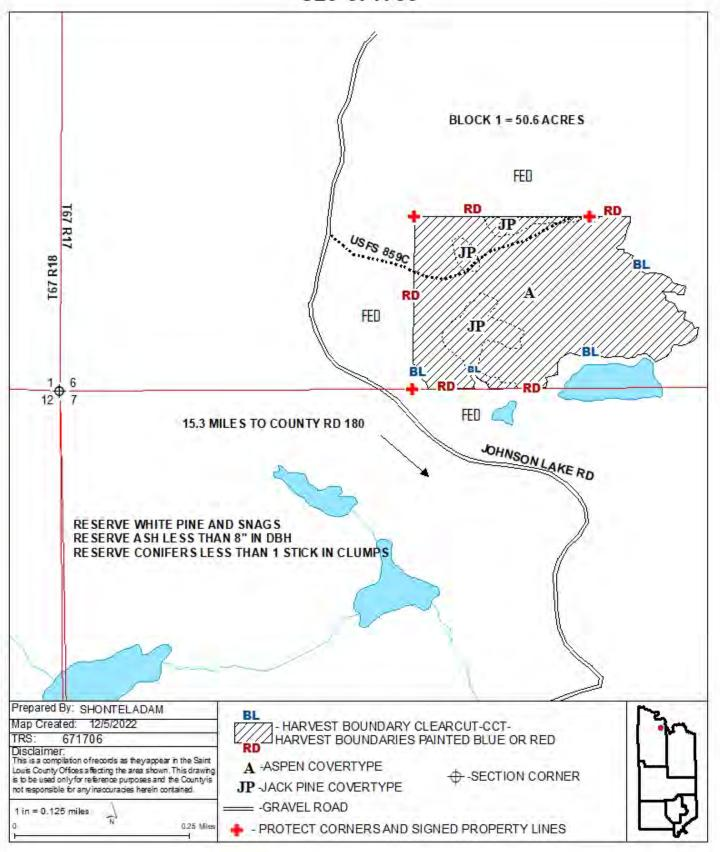
**Expires: 4/15/2026** 

- The purchaser will be required to secure a Road Use Permit from the USFS LaCroix Ranger District in Cook, MN. The Road Use Permit will involve road toll fees or a maintenance agreement.
- -All species will be scaled.

Block	Operational Periods
1	Frozen ground

SOAV	Product	No Bid	<b>Total Volume</b>	A	ppraised V	alue	<b>Total Value</b>
Total	For All Blocks						
	Ash pulpwood		13 Cords	@	\$5.00	=	\$65.00
	Aspen pulpwood		1043 Cords	@	\$21.45	=	\$22,372.35
	Balsam Fir pulpwood		228 Cords	@	\$8.62	=	\$1,965.36
	Birch pulpwood		106 Cords	@	\$5.68	=	\$602.08
	Red Maple pulpwood		31 Cords	@	\$5.00	=	\$155.00
	Jack Pine pulpwood		106 Cords	@	\$14.64	=	\$1,551.84
	Black Spruce pulpwood		94 Cords	@	\$17.35	=	\$1,630.90
	White Spruce pulpwood		41 Cords	@	\$15.05	=	\$617.05
				Total Appraised Value:			\$28,959.58

## St. Louis County C23-671706









Tract #: 8 Virginia Area C19230008

Total Appraised: \$13,473.83

Down Payment Required: \$2,021.07

Twp. 61N Rge. 16W Sec. 5, 6

**Sale Administrator: James Simons** 

Total Acres: 39.2

**Expires: 4/15/2026** 

47° 47.349' N 92° 25.170' W

Blocks: 1

Species	Sticks	Dia.
Aspen	3.6	7.2
Birch	4.7	9.6
Balsam Fir	2.2	7.0
Ash	4.0	9.0

E23-611606

#### **Comments:**

- The purchaser has the option to purchase this sale as advertised or to purchase all species as Sold On Appraised Volume (SOAV).
- Roundwood chipping of scaled species will be allowed if scaling requirements are met.

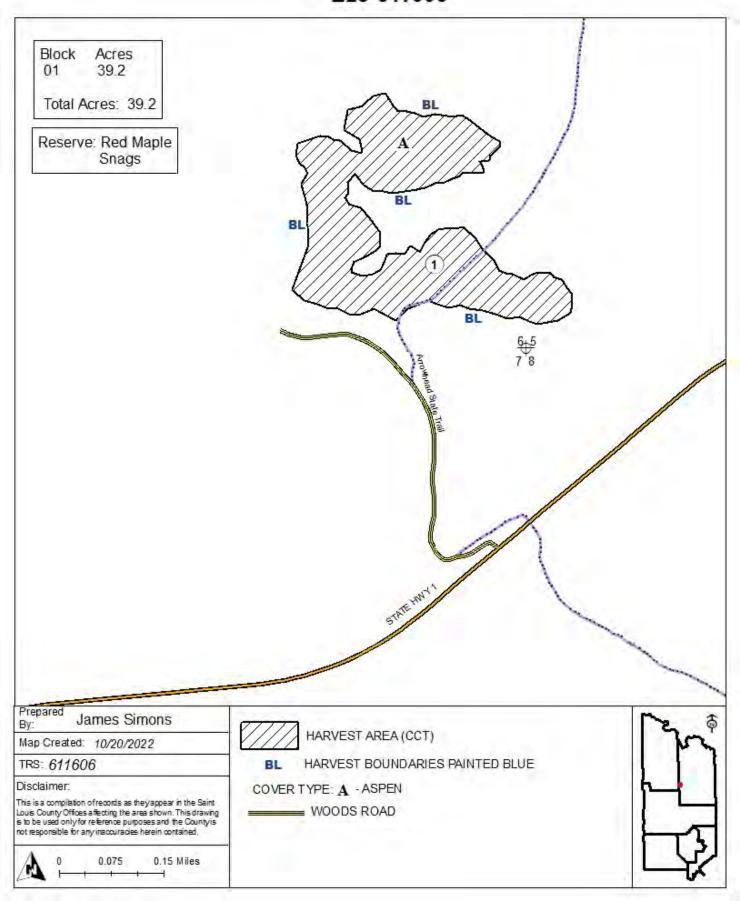
#### Access:

Woods road from snowmobile trail parking area north of State Highway #1, 1.1 miles west of #476 Holter Road.

Block	Operational Periods
1	Frozen ground or Dry soil after July 1st

SOAV	Product	No Bid	<b>Total Volume</b>	Appraised Va	lue	<b>Total Value</b>
Total	For All Blocks					
SOAV	Ash pulpwood		12 Cords	@ \$5.00	=	\$60.00
	Aspen pulpwood		544 Cords	@ \$23.83	=	\$12,963.52
	Balsam Fir pulpwood		20 Cords	@ \$9.58	=	\$191.60
SOAV	Birch pulpwood		41 Cords	@ \$6.31	=	\$258.71
			To	otal Appraised	/alue:	\$13,473.83

# St. Louis County E23-611606









Tract #: 9 Virginia Area C19230009 E23-611607

Total Appraised: \$15,994.73

Down Payment Required: \$2,399.21

Twp. 61N Rge. 16W Sec. 7, 18

Sale Administrator: Robert Cozzo

47° 46.476' N 92° 25.496' W

Total Acres: 76.9 Blocks: 2

Species	Sticks	Dia.
Spruce-Black	3.3	6.8
Aspen	4.5	7.6
Tamarack	3.3	6.2
Pine-Jack	4.2	6.2
Birch	3.7	7.6
Balsam Fir	2.3	4.7

#### **Comments:**

**Expires: 4/15/2026** 

The purchaser has the option to purchase this sale as advertised or to purchase all species as Sold on Appraised Volume (SOAV).

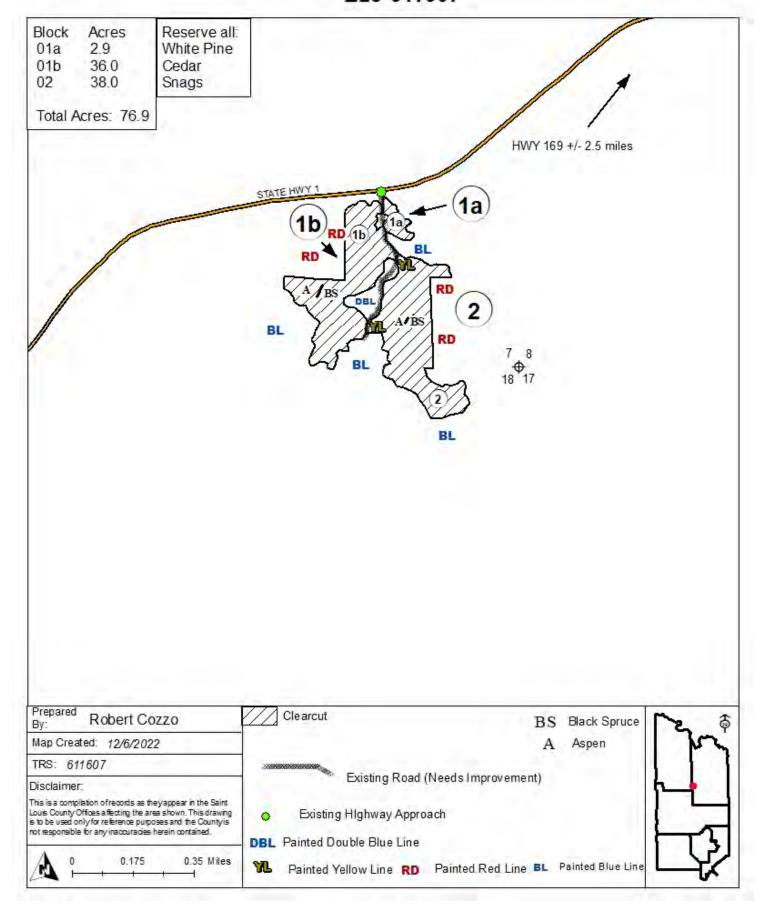
Roundwood chipping of scaled species will be allowed if scaling requirements are met.

Block	Operational Periods
1, 2	Frozen ground

SOAV	Product	No Bid	<b>Total Volume</b>	Appraised Value		Total Value	
Total	For All Blocks						
	Aspen pulpwood		273 Cords	@	\$19.06	=	\$5,203.38
	Balsam Fir pulpwood		11 Cords	@	\$7.66	=	\$84.26
SOAV	Birch pulpwood		27 Cords	@	\$5.05	=	\$136.35
	Jack Pine pulpwood		51 Cords	@	\$13.01	=	\$663.51
	Black Spruce pulpwood		613 Cords	@	\$15.42	=	\$9,452.46
	Tamarack pulpwood		163 Cords	@	\$2.79	=	\$454.77
			Т	otal	Appraised	Value:	\$15,994.73

Volume Per Block	Block 1	Block 2
Aspen pulpwood	145	128
Balsam Fir pulpwood	3	8
Birch pulpwood	16	11
Jack Pine pulpwood	18	33
Black Spruce pulpwood	311	302
Tamarack pulpwood	124	39

# St. Louis County E23-611607









\$60.00

\$20,417.69

Tract #: 10 Virginia Area C19230010 Total Acres: 68

Blocks: 2

E23-611613

Total Appraised: \$20,417.69

Down Payment Required: \$3,062.65

**Expires: 4/15/2026** 

Sale Administrator: James Simons
Twp. 61N Rge. 16W Sec. 13

47° 46.084' N 92° 19.298' W

Species	Sticks	Dia.
Aspen	3.6	7.3
Balsam Fir	2.7	7.0
Maple-Red	1.7	7.0
Birch	2.9	7.2

#### **Comments:**

- The purchaser has the option to purchase this sale as advertised or to purchase all species as Sold On Appraised Volume (SOAV).

12 Cords @

\$5.00

**Total Appraised Value:** 

- Roundwood chipping of scaled species will be allowed if scaling requirements are met.

#### Access:

**SOAV** 

**Block** 

1/2 mile on Peyla Forest Management Road to winter road heading south, then east 2 miles to sale area.

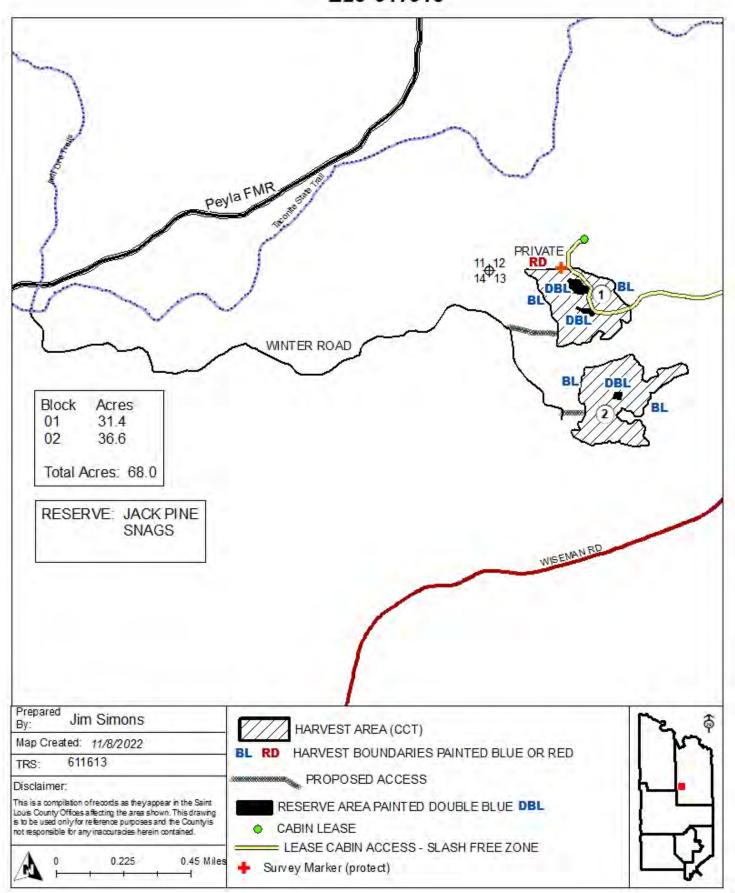
1, 2	Frozen ground						
SOAV	Product	No Bid	<b>Total Volume</b>	P	Appraised V	alue	<b>Total Value</b>
Total	For All Blocks						
	Aspen pulpwood		829 Cords	@	\$23.83	=	\$19,755.07
	Balsam Fir pulpwood		55 Cords	@	\$9.58	=	\$526.90
SOAV	Birch pulpwood		12 Cords	@	\$6.31	=	\$75.72

Volume Per Block	Block 1	Block 2
Aspen pulpwood	311	518
Balsam Fir pulpwood	10	45
Birch pulpwood	9	3
Red Maple pulpwood	9	3

**Red Maple pulpwood** 

**Operational Periods** 

# St. Louis County E23-611613









Tract #: 11 Virginia Area C19230011 Total Acres: 114.6 E23-621217

Total Appraised: \$32,953.61

Down Payment Required: \$4,943.04

**Expires:** 

Twp. 62N Rge. 12W Sec. 17, 20, 21

47° 50.740' N 91° 53.223' W

**Sale Administrator: Tom Salzer** 

Blocks: 2

Species	Sticks	Dia.
Pine-Jack	5.2	13.7
Spruce-Black	3.5	9.2
Aspen	4.7	12.1
Tamarack	3.7	8.9
Balsam Fir	2.4	7.7
Birch	2.6	8.6

#### **Comments:**

4/15/2026

- The purchaser will be required to secure a Road Use Permit from the USFS Kawisiwi Ranger District in Ely, MN. The Road Use Permit will involve road toll fees or a maintenance agreement.
- Sale must be scaled.
- Harvesting the residual tops or whole tree chipping/grinding will not be allowed
- Portions of the ownership that this sale is located on is not SFI certified, please talk to Sale Administrator for details.

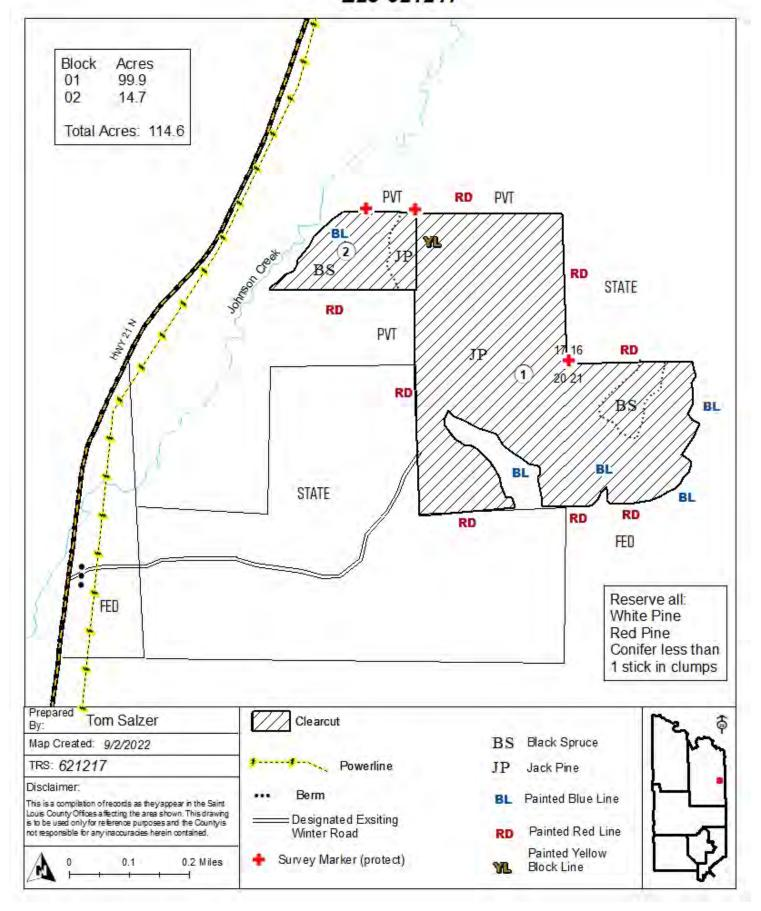
#### Access:

Upon completion of timber sale operations, the access road(s) to the sale area must be bermed or blocked to the satisfaction of the seller.

Block		<b>Operational Periods</b>						
1, 2		Frozen ground						
SOAV	Product		No Bid	<b>Total Volume</b>	A	Appraised V	alue	<b>Total Value</b>
Total I	or All Blocks	S						
	Aspen pulp	owood		283 Cords	@	\$23.83	=	\$6,743.89
	Balsam Fir	pulpwood		57 Cords	@	\$9.58	=	\$546.06
	Birch pulpy	wood		29 Cords	@	\$6.31	=	\$182.99
	Red Maple	pulpwood		17 Cords	@	\$5.00	=	\$85.00
	Jack Pine p	oulpwood		801 Cords	@	\$16.26	=	\$13,024.26
	Black Sprud	ce pulpwood		707 Cords	@	\$16.72	=	\$11,821.04
	White Spru	ice pulpwood		11 Cords	@	\$16.72	=	\$183.92
	Tamarack p	pulpwood		105 Cords	@	\$3.49	=_	\$366.45
					<b>Tot</b> al	l Appraised	Value:	\$32,953.61

Volume Per Block	Block 1	Block 2
Aspen pulpwood	274	9
Balsam Fir pulpwood	55	2
Birch pulpwood	28	1
Red Maple pulpwood	16	1
Jack Pine pulpwood	776	25
Black Spruce pulpwood	478	229
White Spruce pulpwood	11	
Tamarack pulpwood	66	39

# St. Louis County E23-621217







Tract #: 12 Virginia Area C19230012 Total Acres: 28.8 Blocks: 1 E23-621330

Total Appraised: \$5,926.37

Down Payment Required: \$888.96

Expires: 4/15/2026

Twp. 62N Rge. 13W Sec. 30

Sale Administrator: Robert Cozzo

47° 49.390' N 92° 2.795' W

Species	Sticks	Dia.
Aspen	4.0	8.6
Pine-White	8.0	14.4
Birch	3.0	7.7
Pine-Norway	7.6	14.1
Cedar-N.White	2.9	13.3
Balsam Fir	1.9	5.2

#### Comments:

- The purchaser has the option to purchase this sale as advertised or to purchase all species as Sold On Appraised Volume (SOAV) except for White and Red Pine.
- Roundwood chipping scaled species will be allowed if scaling requirements are met.
- This sale does not meet our cruising error standards. Please talk to the Sale Administrator for more information.
- There is a 75' corridor from the edge of Bearhead State Park Road that will have all trees removed. See map.

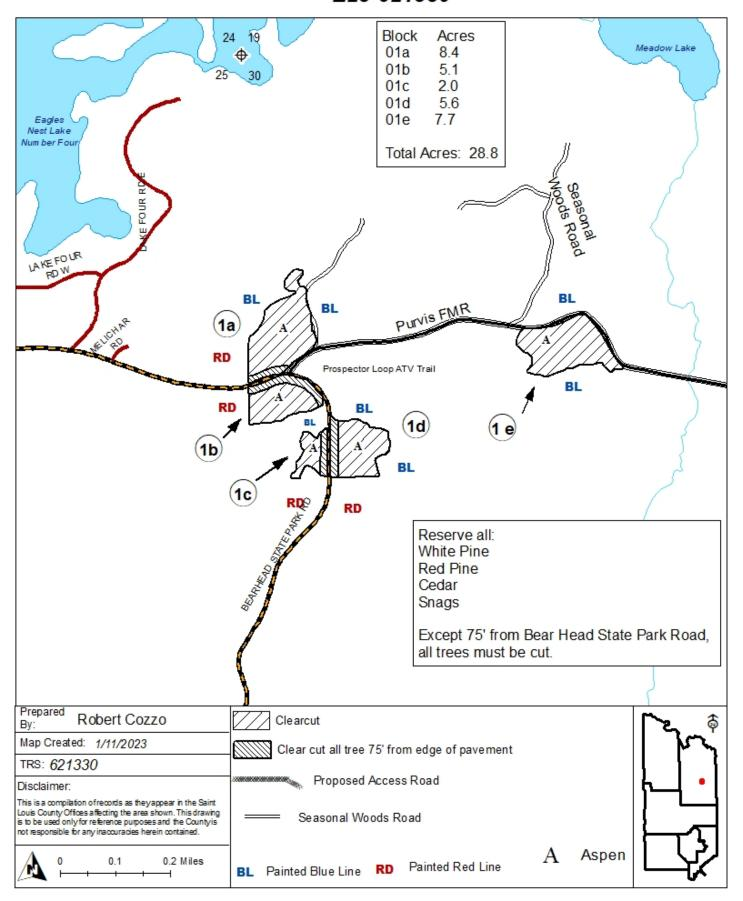
#### Access:

County Entrance Permit will be obtained at time of the sale.

## **Operational Periods:**

Block		<b>Operational Periods</b>						
1		Frozen ground or Dry	soil after July 1st					
SOAV	Product		No Bid	<b>Total Volume</b>	A	Appraised V	'alue	<b>Total Value</b>
Total	For All Blocks	s						
SOAV	Ash pulpw	ood		2 Cords	@	\$5.00	=	\$10.00
	Aspen pulp	pwood		187 Cords	@	\$23.83	=	\$4,456.21
	Balsam Fir	pulpwood		15 Cords	@	\$9.58	=	\$143.70
	Birch pulp	wood		60 Cords	@	\$6.31	=	\$378.60
SOAV	N.White Co	edar pulpwood		2 Cords	@	\$5.00	=	\$10.00
	Norway Pi	ne pulpwood		9 Cords	@	\$29.59	=	\$266.31
	White Pine	pulpwood		23 Cords	@	\$23.12	=	\$531.76
	Black Spru	ce pulpwood		5 Cords	@	\$19.27	=	\$96.35
	White Spru	uce pulpwood		2 Cords	@	\$16.72	=	\$33.44
				T	otal	Appraised	Value:	\$5,926.37

# St. Louis County E23-621330









Tract #: 13 Virginia Area C19230013 Total Acres: 196.2 V23-561319

Total Appraised: \$72,845.58

Down Payment Required: \$10,926.84

Twp. 56N Rge. 13W Sec. 17, 18, 19

Sale Administrator: Brandon Pierzina

47° 19.555' N 92° 1.780' W

Blocks: 3

Species	Sticks	Dia.
Aspen	4.6	12.8
Birch	3.8	11.1
Maple-Red	2.9	9.9
Spruce-White	4.3	12.5
Balsam Fir	2.7	8.7
Ash	3.7	10.7

#### **Comments:**

**Expires: 4/15/2026** 

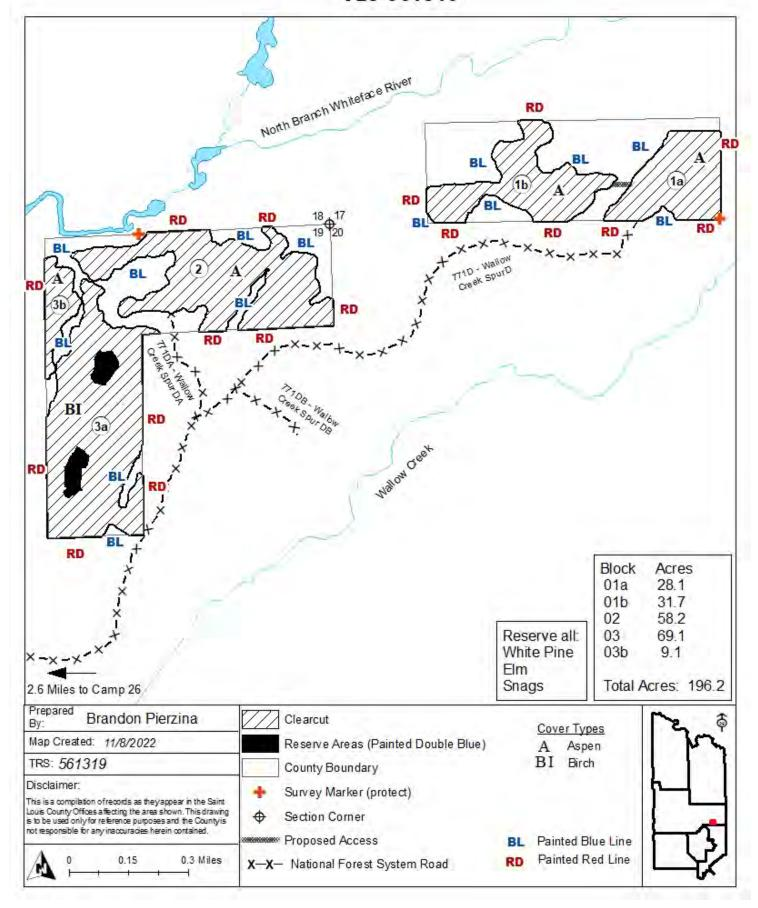
- The purchaser has the option to purchase this sale as advertised or to purchase all species as Sold On Appraised Volume (SOAV).
- Roundwood chipping of scaled species will be allowed if scaling requirements are met.
- The purchaser will be required to secure a Road Use Permit from the USFS Laurentian Ranger District in Aurora, MN. The Road Use Permit will involve road toll fees or a maintenance agreement.

Block	Operational Periods
1, 2, 3b	Frozen ground
3a	Frozen ground or Dry soil after July 1st

SOAV	Product	No Bid	Total Volume	Α	ppraised V	alue	Total Value
Total	For All Blocks						
	Ash pulpwood		42 Cords	@	\$5.50	=	\$231.00
	Aspen pulpwood		1869 Cords	@	\$26.21	=	\$48,986.49
	Balsam Fir pulpwood		203 Cords	@	\$10.53	=	\$2,137.59
	Birch pulpwood		1598 Cords	@	\$6.94	=	\$11,090.12
	Red Maple pulpwood		1159 Cords	@	\$5.50	=	\$6,374.50
	Black Spruce pulpwood		6 Cords	@	\$21.20	=	\$127.20
	White Spruce pulpwood		212 Cords	@	\$18.39	=	\$3,898.68
			1	otal	Appraised	Value:	\$72,845.58

Volume Per Block	Block 1	Block 2	Block 3
Ash pulpwood		40	2
Aspen pulpwood	844	520	505
Balsam Fir pulpwood	53	30	120
Birch pulpwood	501	369	728
Red Maple pulpwood	85	385	689
Black Spruce pulpwood	4		2
White Spruce pulpwood	51	58	103

# St. Louis County V23-561319









Tract #: 14 Virginia Area C19230014 Total Acres: 47.6 Blocks: 2

Total Appraised: \$22,004.73

Down Payment Required: \$3,300.71

Twp. 56N Rge. 14W Sec. 14

Sale Administrator: Kyle Andrews

47° 20.170' N 92° 4.443' W

Species	Sticks	Dia.
Aspen	4.5	9.8
Spruce-Black	4.3	9.1
Ash	4.1	9.2
Balsam Fir	3.4	9.1
Spruce-White	4.3	12.0

V23-561414

#### Comments:

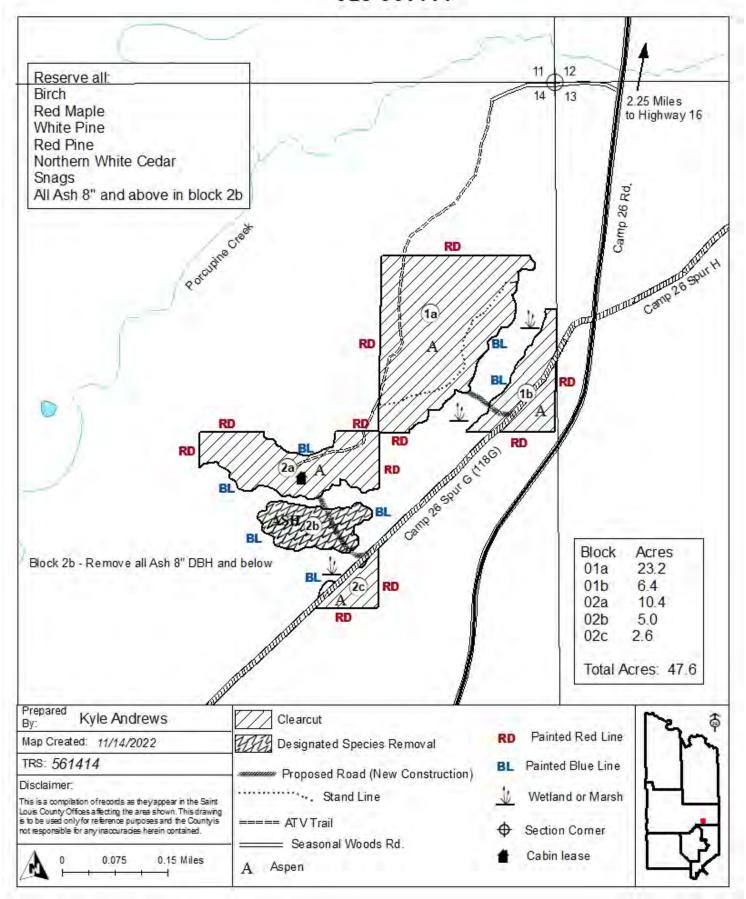
**Expires: 4/15/2026** 

- The purchaser has the option to purchase this sale as advertised or to purchase all species as Sold On Appraised Volume (SOAV).
- Roundwood chipping of scaled species will be allowed if scaling requirements are met.
- -The purchaser will be required to secure a Road Use Permit from the USFS Laurentian Ranger District in Aurora, MN. The Road Use Permit will involve road toll fees or a maintenance agreement.
- -There is an outbreak of Spruce Budworm infecting the conifer species on this sale. Only currently live trees were cruised.

Block		Operational Periods						
1, 2		Frozen ground						
SOAV	Product		No Bid	<b>Total Volume</b>	A	Appraised V	alue (	<b>Total Value</b>
Total	For All Block	s						
	Ash pulpw	rood		63 Cords	@	\$5.00	=	\$315.00
	Aspen pul	pwood		701 Cords	@	\$23.83	=	\$16,704.83
	Balsam Fir	pulpwood		48 Cords	@	\$9.58	=	\$459.84
	Black Spru	ice pulpwood		214 Cords	@	\$19.27	=	\$4,123.78
	White Spr	uce pulpwood		24 Cords	@	\$16.72	=	\$401.28
				-	Γotal	Appraised	Value:	\$22,004.73

<b>Volume Per Block</b>	Block 1	Block 2
Ash pulpwood	7	56
Aspen pulpwood	533	168
Balsam Fir pulpwood	37	11
Black Spruce pulpwood	110	104
White Spruce pulpwood	19	5

# St. Louis County V23-561414









Tract #: 15 Virginia Area C19230015 Total Acres: 12.9 V23-561614

Total Appraised: \$459.00

Down Payment Required: \$68.85

Twp. 56N Rge. 16W Sec. 14, 15

**Expires: 4/15/2026** 

47° 20.391' N 92° 20.665' W

Sale Administrator: Kyle Andrews

Blocks: 1

Species	Sticks	Dia.
Pine-Norway	4.7	9.6
Pine-Jack	3.9	7.9
Balsam Fir	3.2	8.0
Aspen	3.5	9.1
Birch	3.2	7.1
Maple-Red	3.0	8.0

#### **Comments:**

- This sale includes a self-directed thinning. 15-foot-wide skid trails will be cut with 40-foot-wide leave strips. Harvesting and skidding equipment width must not exceed 12 feet.
- This sale is being reoffered with reduced prices.

#### Access:

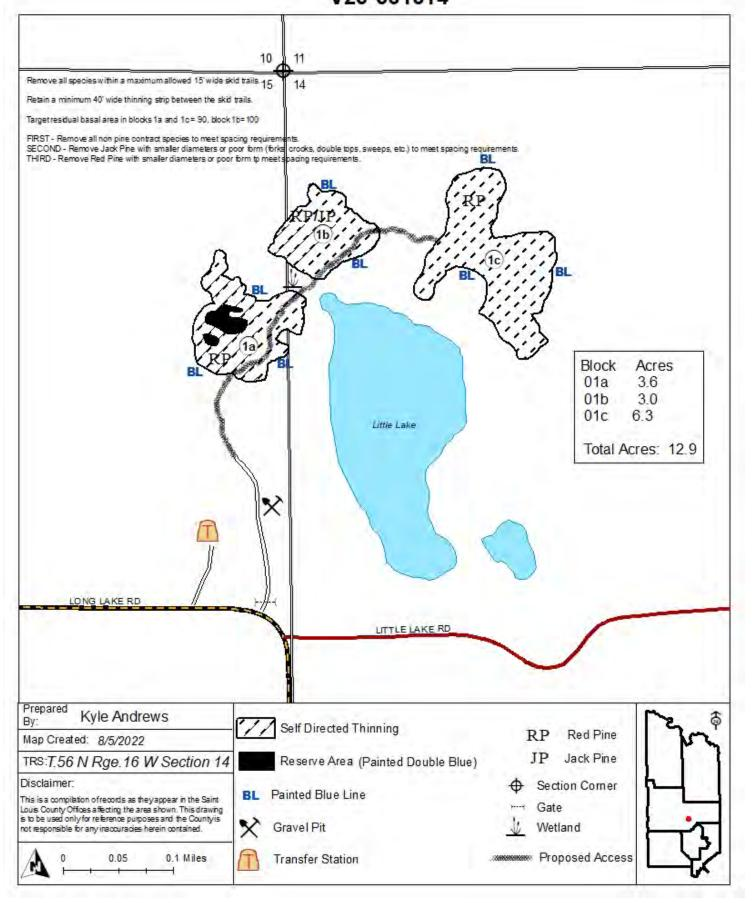
If harvesting this sale during dry soil conditions, a wetland crossing must be installed between Block 1a and 1b. At least one culvert will be needed at this crossing.

#### **Operational Periods:**

- Pine Harvest: August 1 to March 15 for Block 1

Block	<b>Operational Periods</b>						
1							
SOAV	Product	No Bid	<b>Total Volume</b>	Α	ppraised V	alue	<b>Total Value</b>
Total	For All Blocks						
SOAV	Balsam Fir pulpwood		36 Cords	@	\$1.00	=	\$36.00
SOAV	Birch pulpwood		5 Cords	@	\$1.00	=	\$5.00
SOAV	Red Maple pulpwood		2 Cords	@	\$1.00	=	\$2.00
SOAV	Jack Pine pulpwood		107 Cords	@	\$1.00	=	\$107.00
	Norway Pine pulpwood		309 Cords	@	\$1.00	=	\$309.00
			1	<b>Total</b>	Appraised	Value:	\$459.00

# St. Louis County V23-561614









Tract #: 16 Virginia Area C19230016 Total Acres: 143

Blocks: 4

V23-581207

Total Appraised: \$15,549.00

Down Payment Required: \$2,332.35

Twp. 58N Rge. 12W Sec. 6, 7

Sale Administrator: John Muhich

47° 31.750' N 91° 54.790' W

Species	Sticks	Dia.
Birch	3.8	11.5
Balsam Fir	3.0	8.6
Aspen	5.0	13.9
Spruce-Black	4.3	8.8
Maple-Red	2.8	9.3
Spruce-White	4.7	12.7

#### Comments:

**Expires: 4/15/2026** 

- This sale is being reoffered with reduced prices.
- This timber sale is adjacent to a DNR State of Minnesota timber sale. For more information contact Eveleth DNR Forester.
- The purchaser will be required to secure a Road Use Permit from the USFS Laurentian District in Aurora, MN. The road use permit will involve road toll fees or a maintenance agreement.
- Roundwood chipping of scaled species will be allowed if scaling requirements are met.
- The purchaser has the option to purchase this sale as advertised or to purchase all species as Sold on Appraised Volume (SOAV).

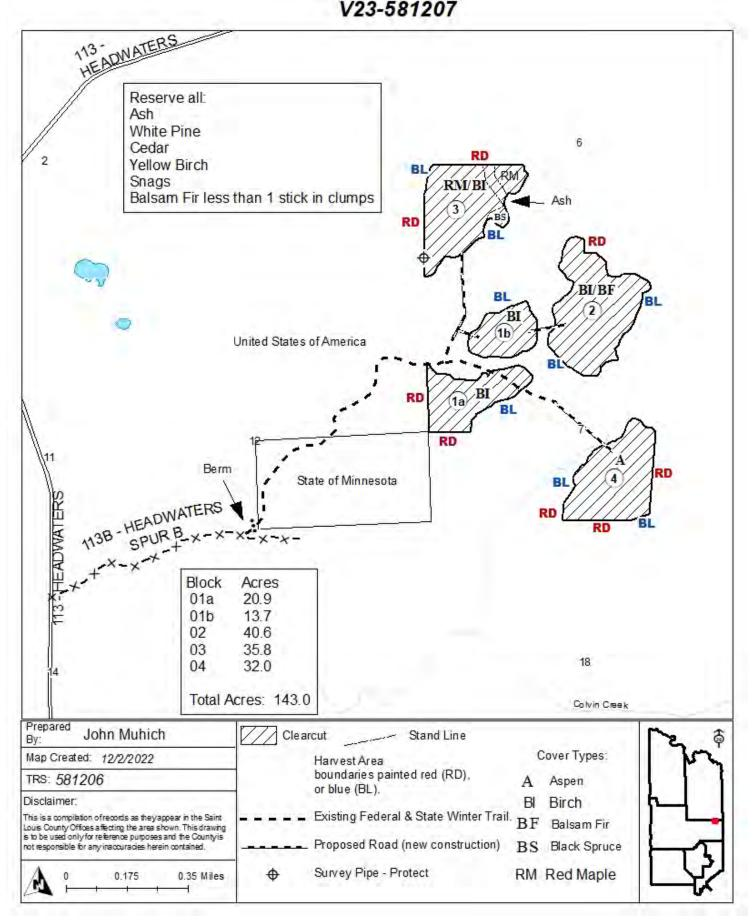
#### Access:

Federal Special Use Permit LAC1601, which expires 12/31/2026, requires blocking the road with a berm after harvesting is completed (see Harvest Provisions). State Access Permit 14-18-2406 expires 4-15-2026.

	Operational Periods						
	Frozen ground						
Product		No Bid	<b>Total Volume</b>	P	Appraised Value		<b>Total Value</b>
For All Blocks	<b>3</b>						
Aspen pulp	owood		332 Cords	@	\$10.00	=	\$3,320.00
Balsam Fir	pulpwood		488 Cords	@	\$6.00	=	\$2,928.00
Birch pulpy	wood		702 Cords	@	\$3.00	=	\$2,106.00
Red Maple	pulpwood		362 Cords	@	\$1.50	=	\$543.00
Jack Pine p	oulpwood		121 Cords	@	\$9.50	=	\$1,149.50
Black Spru	ce pulpwood		282 Cords	@	\$10.00	=	\$2,820.00
White Spru	ice pulpwood		293 Cords	@	\$8.50	=	\$2,490.50
Tamarack <sub>I</sub>	pulpwood		96 Cords	@	\$2.00	=	\$192.00
			1	<b>Tot</b> al	Appraised	Value:	\$15,549.00
	For All Blocks Aspen pulp Balsam Fir Birch pulp Red Maple Jack Pine p Black Spru	Frozen ground	Frozen ground  Product  No Bid  For All Blocks  Aspen pulpwood  Balsam Fir pulpwood  Birch pulpwood  Red Maple pulpwood  Jack Pine pulpwood  Black Spruce pulpwood  White Spruce pulpwood	Product No Bid Total Volume  For All Blocks  Aspen pulpwood 332 Cords  Balsam Fir pulpwood 488 Cords  Birch pulpwood 702 Cords  Red Maple pulpwood 362 Cords  Jack Pine pulpwood 121 Cords  Black Spruce pulpwood 282 Cords  White Spruce pulpwood 293 Cords  Tamarack pulpwood 96 Cords	Frozen ground  Product  No Bid  Total Volume  A  For All Blocks  Aspen pulpwood  Balsam Fir pulpwood  Birch pulpwood  Red Maple pulpwood  Jack Pine pulpwood  Black Spruce pulpwood  White Spruce pulpwood  Tamarack pulpwood  Product  No Bid  Total Volume  A  A  A  A  A  B  Cords  B  A  Cords  A  B  Cords  B  Cords  B  Cords  A  B  Cords  Cord	Frozen ground  Product  No Bid  Total Volume  Appraised Volume  For All Blocks  Aspen pulpwood  Balsam Fir pulpwood  Birch pulpwood  Red Maple pulpwood  Jack Pine pulpwood  Black Spruce pulpwood  White Spruce pulpwood  Tamarack pulpwood  Total Volume  Appraised Volume  Appraised Volume  Appraised Volume  \$10.00  \$10.00  \$10.00  \$1.50  \$282 Cords @ \$10.00  \$282 Cords @ \$10.00  \$362 Cords @ \$10.00  \$48.50  \$48.50  \$48.50  \$48.50  \$48.50	Frozen ground  Product  No Bid  Total Volume  Appraised Value  For All Blocks  Aspen pulpwood  Balsam Fir pulpwood  Birch pulpwood  Red Maple pulpwood  Agent Pulpwood  Red Maple pulpwood  Agent Pulpwood  Appraised Value  ### Appraise

Volume Per Block	Block 1	Block 2	Block 3	Block 4
Aspen pulpwood	77	78	50	127
Balsam Fir pulpwood	207	165	20	96
Birch pulpwood	301	110	190	101
Red Maple pulpwood	45	19	292	6
Jack Pine pulpwood				121
Black Spruce pulpwood	40	80	49	113
White Spruce pulpwood	95	62	22	114
Tamarack pulpwood		31	3	62

# St. Louis County V23-581207









Tract #: 17 Virginia Area C19230017 Total Acres: 90.3 Blocks: 2 V23-581332 Total Appraised: \$15,130.33

Down Payment Required: \$2,269.55 Expires: 4/15/2026 Twp. 57N Rge. 13W Sec. 4 and Twp. 58N Rge. 13W Sec.

32. 33

Sale Administrator: Tom Salzer

47° 27.844' N 92° 0.532' W

Species	Sticks	Dia.
Aspen	5.4	14.3
Birch	3.8	10.6
Spruce-Black	3.9	9.0
Pine-Jack	5.1	14.8
Balsam Fir	2.3	8.2
Tamarack	4.8	11.9

#### Comments:

- The purchaser has the option to purchase this sale as advertised or to purchase all species as Sold On Appraised Volume (SOAV).
- Roundwood chipping of scaled species will be allowed if scaling requirements are met.
- This sale is being reoffered with reduced prices.

#### Access:

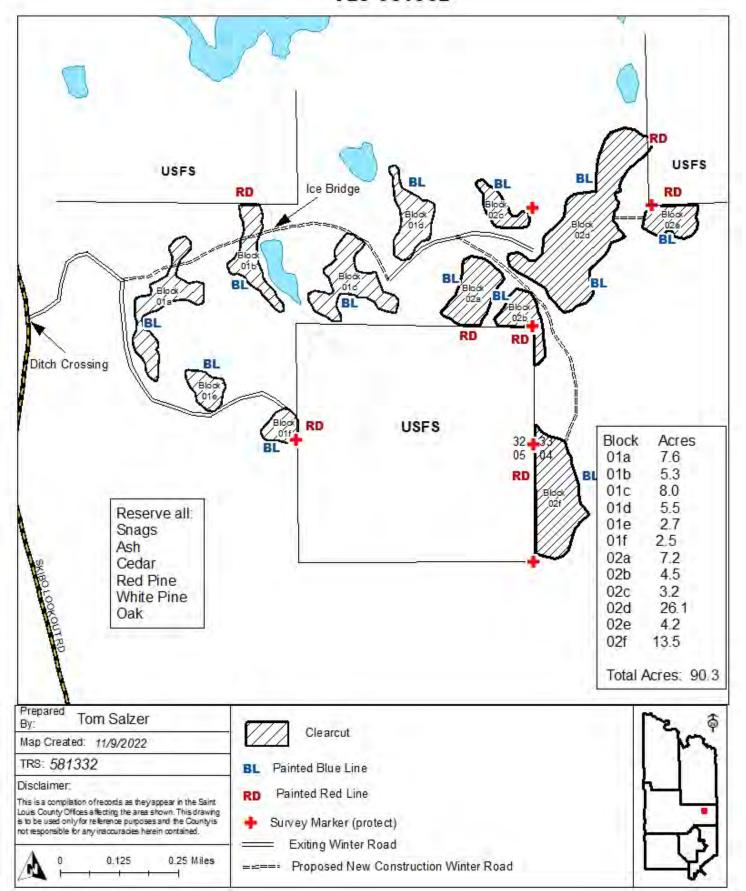
Entrance approach off Skibo Lookout Road (Hwy #11) will need to be installed according to Public Works Permit, requiring an 18 in. X 65 ft. culvert and fill. Culvert and fill will be supplied by the Land and Minerals Department. One ice bridge is also required.

Block		<b>Operational Periods</b>				
1, 2		Frozen ground				
SOAV	Product		No Bid	<b>Total Volume</b>	<b>Appraised Value</b>	<b>Total Value</b>
Total	For All Block	S				
	Acnon nul	nwood		621 Cords	@ ¢1227 _	\$7 90E 47

SOAV	Product	No Bid	Total Volume	Α	ppraised V	alue	Total Value
Total	For All Blocks						
	Aspen pulpwood		631 Cords	@	\$12.37	=	\$7,805.47
	Balsam Fir pulpwood		99 Cords	@	\$7.22	=	\$714.78
	Birch pulpwood		322 Cords	@	\$3.53	=	\$1,136.66
	Red Maple pulpwood		27 Cords	@	\$2.08	=	\$56.16
	Jack Pine pulpwood		130 Cords	@	\$11.54	=	\$1,500.20
	Black Spruce pulpwood		230 Cords	@	\$12.19	=	\$2,803.70
	White Spruce pulpwood		88 Cords	@	\$10.11	=	\$889.68
	Tamarack pulpwood		96 Cords	@	\$2.33	=_	\$223.68
			Total Appraised Value:			\$15,130.33	

Volume Per Block	Block 1	Block 2
Aspen pulpwood	183	448
Balsam Fir pulpwood	43	56
Birch pulpwood	210	112
Red Maple pulpwood	3	24
Jack Pine pulpwood	28	102
Black Spruce pulpwood	47	183
White Spruce pulpwood	59	29
Tamarack pulpwood	30	66

# St. Louis County V23-581332









Tract #: 18 Virginia Area C19230018 **Total Acres: 38.9** Blocks: 2

V23-582009 Total Appraised: \$24,995.44 **Down Payment Required:** \$3,749.32

**Expires:** 

Twp. 58N Rge. 20W Sec. 9, 15, 16

Sale Administrator: Karl Rudstrom

47° 30.939' N 92° 52.447' W

Species	Sticks	Dia.
Aspen	5.3	10.9
Spruce-Black	3.7	7.2
Pine-Jack	5.6	11.3
Spruce-White	5.3	10.1
Balsam Fir	2.9	7.7
Birch	3.2	7.1

### **Comments:**

4/15/2026

- The purchaser has the option to purchase this sale as advertised or to purchase all species as Sold On Appraised Volume (SOAV).
- Roundwood chipping of scaled species will be allowed if scaling requirements
- A minimum of \$1,000 of the down payment will be retained and will be held until the satisfactory completion of the contract.

#### Access:

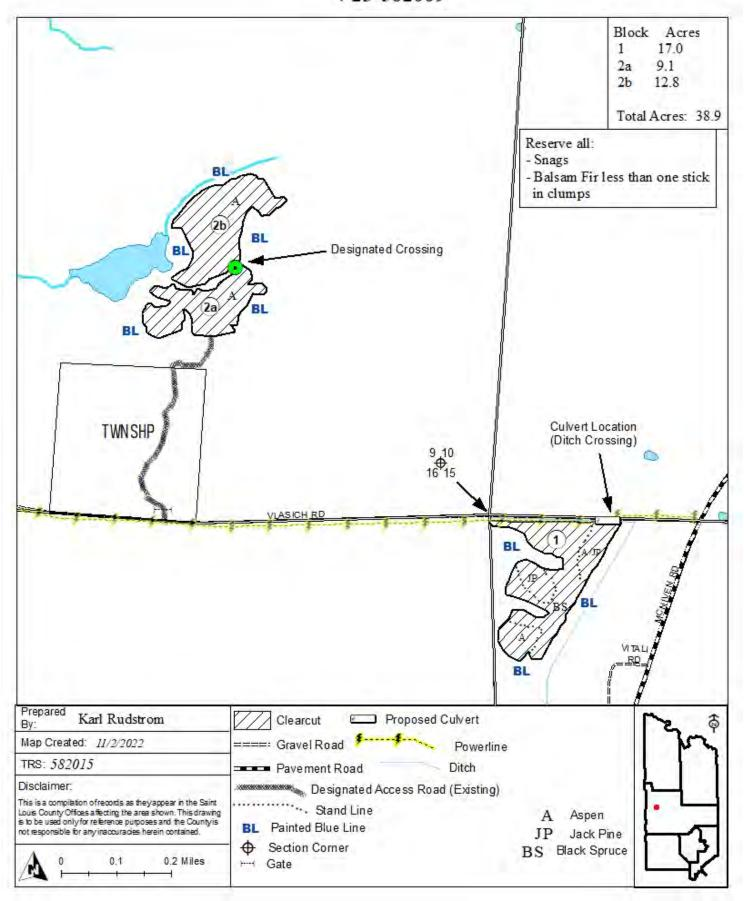
- A 24" culvert and earthen material will be needed to be placed in the ditch on the south side of Vlasich Road to access Block 1. Contact Sale Administrator for details.
- A gate key will be needed from Balkan Township to access Block 2. Contact Sale Administrator for details.

Block	Operational Periods	
1	Frozen ground	
2	Frozen ground or Dry soil after July 1st	

SOAV	Product	No Bid	<b>Total Volume</b>	A	ppraised V	alue	<b>Total Value</b>
Total	For All Blocks						
	Aspen pulpwood		680 Cords	@	\$23.83	=	\$16,204.40
	Balm Of Gilead pulpwood		8 Cords	@	\$24.50	=	\$196.00
	Balsam Fir pulpwood		29 Cords	@	\$9.58	=	\$277.82
SOAV	Birch pulpwood		22 Cords	@	\$6.31	=	\$138.82
SOAV	Red Maple pulpwood		6 Cords	@	\$5.00	=	\$30.00
	Jack Pine pulpwood		175 Cords	@	\$16.26	=	\$2,845.50
	Black Spruce pulpwood		251 Cords	@	\$19.27	=	\$4,836.77
	White Spruce pulpwood		26 Cords	@	\$16.72	=	\$434.72
SOAV	Tamarack pulpwood		9 Cords	@	\$3.49	=	\$31.41
			7	otal	Appraised	Value:	\$24,995.44

Volume Per Block	Block 1	Block 2
Aspen pulpwood	94	586
Balm Of Gilead pulpwood		8
Balsam Fir pulpwood	5	24
Birch pulpwood		22
Red Maple pulpwood	1	5
Jack Pine pulpwood	65	110
Black Spruce pulpwood	236	15
White Spruce pulpwood	26	
Tamarack pulpwood	9	

# St. Louis County V23-582009





Tract #: 19

# St. Louis County February 16, 2023 Timber Auction

Sale Administrator: Karl Rudstrom

Virginia Area C19230019

Total Appraised: \$4,475.02 Down Payment Required: \$671.25

Twp. 59N Rge. 21W Sec. 9

47° 36.209' N 93° 0.894' W

Total Acres: 12 Blocks: 1

Species	Sticks	Dia.
Spruce-Black	3.9	7.7
Aspen	5.1	12.7
Birch	3.6	10.1
Balsam Fir	2.7	8.0
Tamarack	4.8	12.8
Spruce-White	6.0	14.5

V23-592109

### Comments:

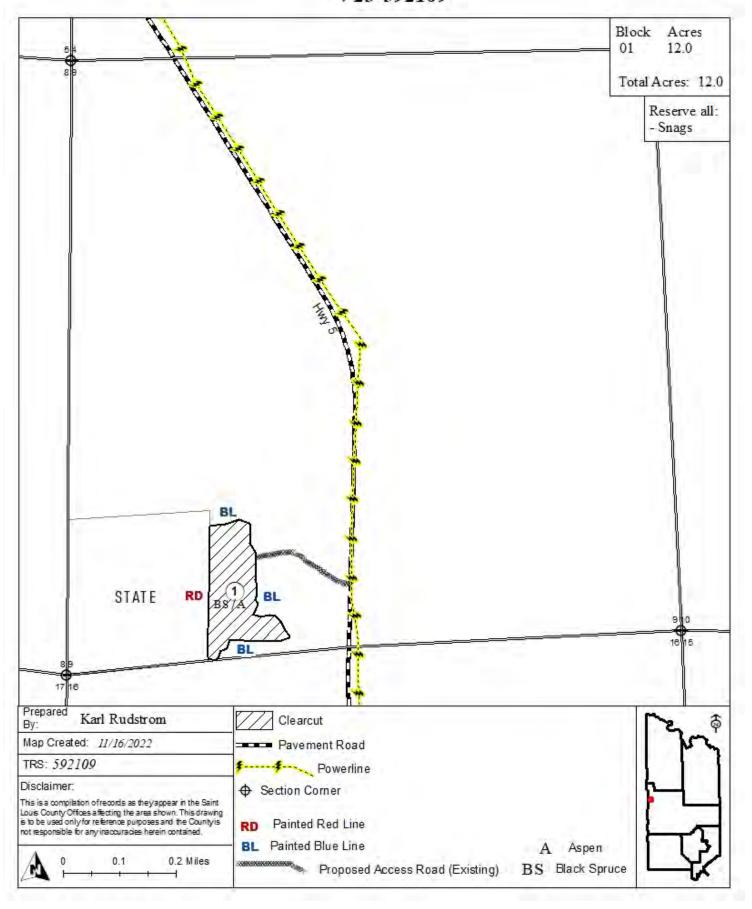
**Expires: 4/15/2026** 

- The purchaser has the option to purchase this sale as advertised or to purchase all species as Sold On Appraised Volume (SOAV).
- Roundwood chipping of scaled species will be allowed if scaling requirements are met.
- This sale does not meet our cruising error standards. Please talk to the Sale Administrator for more information.

Block	Operational Periods
1	Frozen ground

SOAV	Product	No Bid	<b>Total Volume</b>	Appraised '	Value	<b>Total Value</b>
Total	For All Blocks					
	Aspen pulpwood		68 Cords	@ \$23.83	=	\$1,620.44
	Balsam Fir pulpwood		20 Cords	@ \$9.58	=	\$191.60
	Birch pulpwood		20 Cords	@ \$6.31	=	\$126.20
	Black Spruce pulpwood		126 Cords	@ \$19.27	=	\$2,428.02
	White Spruce pulpwood		4 Cords	@ \$16.72	=	\$66.88
	Tamarack pulpwood		12 Cords	@ \$3.49	=_	\$41.88
			Т	otal Appraise	d Value:	\$4,475.02

# St. Louis County V23-592109









Tract #: 20

B23-531212

Sale Administrator: Anna Earley

Pike Lake Area C19230020 Total Appraised: \$10,140.14

Down Payment Required: \$1,521.02

Twp. 53N Rge. 12W Sec. 1, 2, 11, 12

Total Acres: 124.2

**Expires: 4/15/2026** 

47° 5.818' N 91° 48.280' W

Blocks: 3

Species	Sticks	Dia.
Birch	3.9	10.8
Balsam Fir	2.7	6.4
Aspen	3.8	9.5
Ash	3.3	8.8
Maple-Sugar	3.0	7.8
Spruce-White	4.4	10.7

### **Comments:**

- This sale is being reoffered with reduced prices.
- This sale is in the Emerald Ash Borer Quarantine Area.
- There is an outbreak of Spruce Budworm infecting mainly the Balsam Fir on this sale. Only currently live trees were cruised.

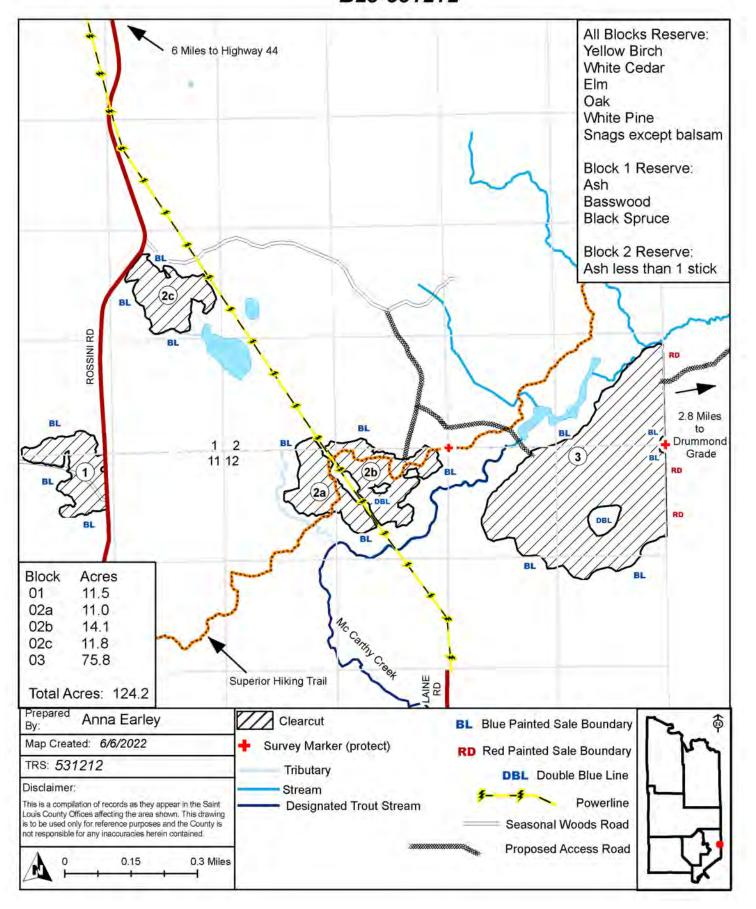
### **Operational Periods:**

Block	Operational Periods
1	Frozen ground or Dry soil after July 1st
2, 3	Frozen ground

SOAV	Product	No Bid	<b>Total Volume</b>	A	ppraised \	/alue	<b>Total Value</b>
Total I	For All Blocks						
SOAV	Ash pulpwood		161 Cords	@	\$2.40	=	\$386.40
	Aspen pulpwood		321 Cords	@	\$14.14	=	\$4,538.94
	Largetooth Aspen pulpwood		75 Cords	@	\$14.14	=	\$1,060.50
	Balsam Fir pulpwood	Х	244 Cords	@	\$5.00	=	\$1,220.00
SOAV	Basswood pulpwood		22 Cords	@	\$3.47	=	\$76.34
SOAV	Birch pulpwood		291 Cords	@	\$4.03	=	\$1,172.73
SOAV	Red Maple pulpwood		79 Cords	@	\$3.41	=	\$269.39
SOAV	Sugar Maple pulpwood		110 Cords	@	\$2.73	=	\$300.30
	Black Spruce pulpwood		2 Cords	@	\$14.45	=	\$28.90
	White Spruce pulpwood		94 Cords	@	\$11.56	=	\$1,086.64
				otal	Appraised	l Value:	\$10,140.14

Volume Per Block	Block 1	Block 2	Block 3
Ash pulpwood		97	64
Aspen pulpwood	25	36	260
Largetooth Aspen pulpwood			75
Balsam Fir pulpwood	161	83	
Basswood pulpwood	8		14
Birch pulpwood	18	175	98
Red Maple pulpwood		3	76
Sugar Maple pulpwood	15	95	
Black Spruce pulpwood		2	
White Spruce pulpwood	3	91	

# St. Louis County B23-531212









Tract #: 21 Pike Lake Area C19230021 Total Acres: 48.9

Blocks: 3

B23-531221

Total Appraised: \$17,911.48

Down Payment Required: \$2,686.72

**Expires: 4/15/2026** 

Sale Administrator: Josh Carlson

Twp. 53N Rge. 12W Sec. 21, 22

47° 3.368' N 91° 51.422' W

Species	Sticks	Dia.
Aspen	4.8	9.6
Maple-Sugar	3.0	8.3
Balsam Fir	2.3	6.9
Birch	3.3	9.6
Maple-Red	2.5	9.2
Basswood	3.4	9.1

### Comments:

- Sale is accessed through a locked gate and private property. Contact Sale Administrator for more information.
- A minimum of \$2,000 of the down payment will be retained and will be held until the satisfactory completion of the contract.

#### Access:

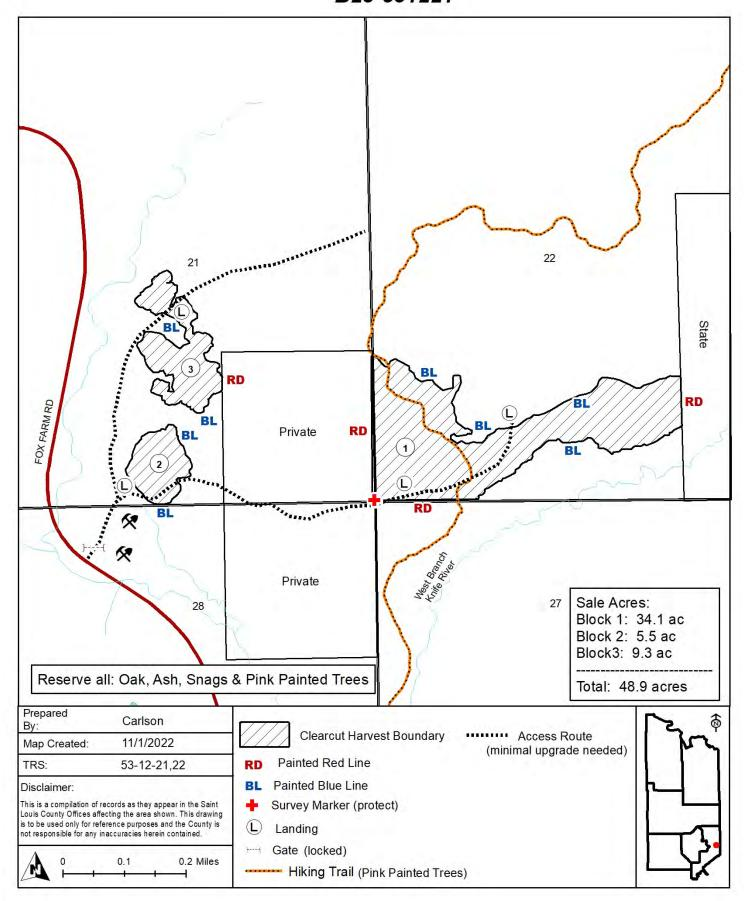
Timber is accessed utilizing existing woods road, minimal upgrading will be need to make it truck passable.

### **Operational Periods:**

Block		Operational Periods						
1, 2, 3		Frozen ground or Dry so	oil after July 1st					
SOAV	Product		No Bid	<b>Total Volume</b>	A	Appraised V	alue	<b>Total Value</b>
Total	For All Block	s						
	Aspen pul	p & bolts		652 Cords	@	\$23.83	=	\$15,537.16
	Balm Of G	ilead pulp & bolts		4 Cords	@	\$24.50	=	\$98.00
	Balsam Fir	· pulpwood		88 Cords	@	\$9.58	=	\$843.04
SOAV	Basswood	pulpwood		22 Cords	@	\$7.12	=	\$156.64
SOAV	Birch pulp	wood		44 Cords	@	\$6.31	=	\$277.64
SOAV	Red Maple	e pulpwood		39 Cords	@	\$5.00	=	\$195.00
SOAV	Sugar Map	ole pulpwood		124 Cords	@	\$5.54	=	\$686.96
	White Spri	uce pulp & bolts		7 Cords	@	\$16.72	=	\$117.04
				1	otal	Appraised	Value:	\$17,911.48

<b>Volume Per Block</b>	Block 1	Block 2	Block 3
Aspen pulp & bolts	501	80	71
Balm Of Gilead pulp & bolts			4
Balsam Fir pulpwood	49	15	24
Basswood pulpwood	22		
Birch pulpwood	27	4	13
Red Maple pulpwood	23	9	7
Sugar Maple pulpwood	124		
White Spruce pulp & bolts			7

# St. Louis County **B23-531221**









Tract #: 22 Pike Lake Area C19230022

Total Appraised: \$9,460.79

Down Payment Required: \$1,419.12

.

Twp. 53N Rge. 13W Sec. 2 and Twp. 54N Rge. 13W Sec.

Sale Administrator: Robert Benson

35

\$1,521.52

\$9,460.79

Expires: 4/15/2026

47° 6.588' N 91° 57.214' W

Total Acres: 68.5 Blocks: 1

Species	Sticks	Dia.		
Maple-Red	2.7	9.0		
Birch	3.8	12.6		
Ash	2.9	9.3		
Balsam Fir	2.1	7.1		
Spruce-White	4.8	14.4		
Maple-Sugar	3.4	11.4		

White Spruce pulpwood

B23-531302

### **Comments:**

- The purchaser has the option to purchase this sale as advertised or to purchase all species as Sold On Appraised Volume (SOAV).

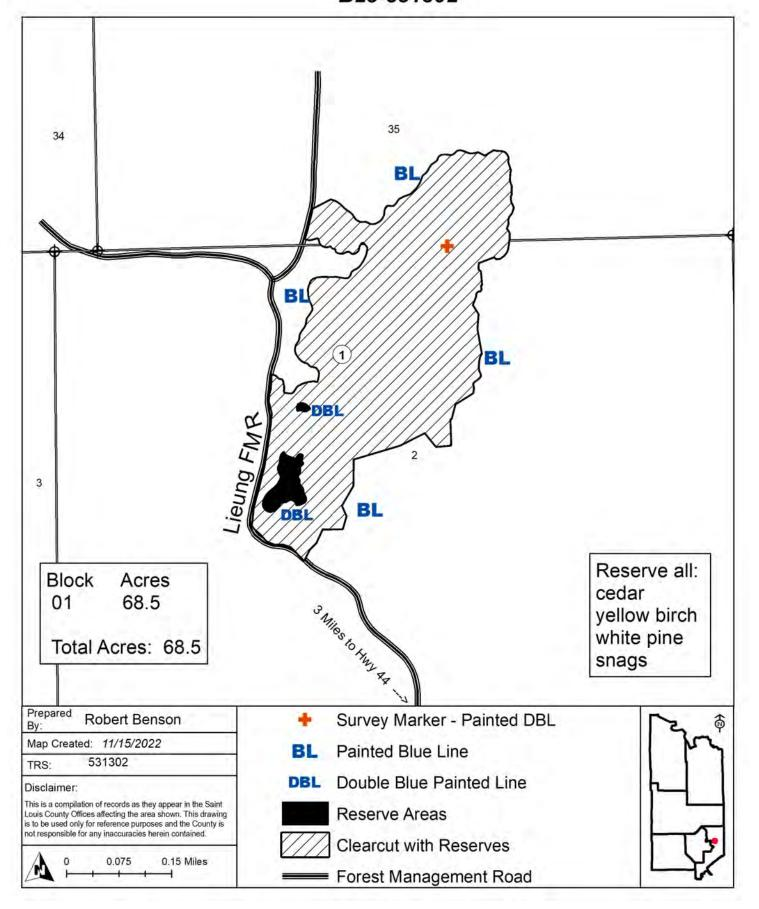
91 Cords @

\_\_\_\_ \$16.72 \_\_\_ = \_\_ Total Appraised Value:

- There is an outbreak of Spruce Budworm infecting mainly the Balsam Fir on this sale. Only currently live trees were cruised.
- Roundwood chipping of designated scaled species will be allowed if scaling requirements are met.
- Harvest will not be allowed before January 1st, 2024.

Block		<b>Operational Periods</b>						
1		Frozen ground						
SOAV	Product		No Bid	<b>Total Volume</b>	A	Appraised V	alue	<b>Total Value</b>
Total	For All Blocks							
SOAV	Ash pulpwo	ood		172 Cords	@	\$5.00	=	\$860.00
	Aspen pulp	wood		47 Cords	@	\$23.83	=	\$1,120.01
	Balm Of Gil	lead pulpwood		8 Cords	@	\$24.50	=	\$196.00
	Balsam Fir	pulpwood		104 Cords	@	\$9.58	=	\$996.32
SOAV	Birch pulpy	vood		374 Cords	@	\$6.31	=	\$2,359.94
SOAV	Red Maple	pulpwood		426 Cords	@	\$5.00	=	\$2,130.00
SOAV	Sugar Mapl	le pulpwood		50 Cords	@	\$5.54	=	\$277.00

# St. Louis County B23-531302







B23-541220 Tract #: 23 Sale Administrator: Anna Earley

Pike Lake Area C19230023 **Total Acres: 9.9** 

Total Appraised: \$7,174.53 Down Payment Required: \$1,076.18

**Expires: 4/15/2026** 

Twp. 54N Rge. 12W Sec. 20

47° 9.187' N 91° 53.687' W

Consider	C+:
DIOCKS. I	
Blocks: 1	

Species	Sticks	Dia.
Pine-White	5.9	17.3
Pine-Norway	6.3	18.8
Aspen	3.0	6.0
Spruce-White	1.0	5.0

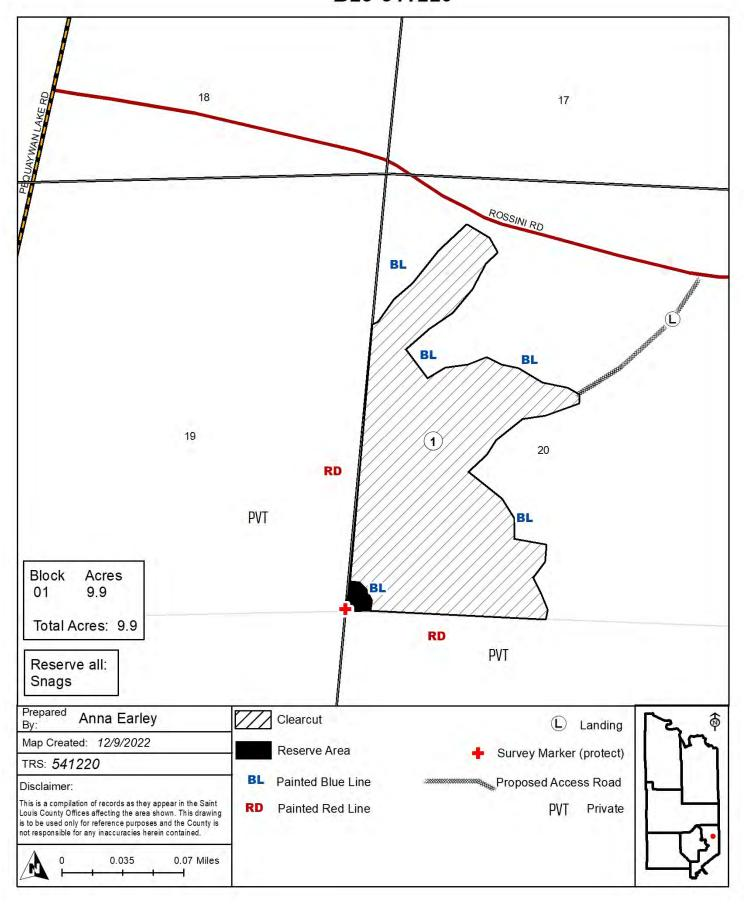
### **Operational Periods:**

- Pine Harvest: August 1 to March 15 for Block 1
- Operation may be allowed between March 15 and August 1 with seller's permission

Block	Operational Periods
1	

SOAV	Product	No Bid	<b>Total Volume</b>	A	ppraised V	'alue	<b>Total Value</b>
Total	For All Blocks						
	Aspen pulpwood		1 Cords	@	\$23.83	=	\$23.83
	Balsam Fir pulpwood		1 Cords	@	\$9.58	=	\$9.58
	Norway Pine pulp & bolts		72 Cords	@	\$29.59	=	\$2,130.48
	White Pine pulp & bolts		216 Cords	@	\$23.12	=	\$4,993.92
	White Spruce pulpwood		1 Cords	@	\$16.72	=	\$16.72
			Т	otal	Appraised	Value:	\$7,174.53

# St. Louis County **B23-541220**





Tract #: 24 Pike Lake Area C19230024 Total Acres: 96.8

Blocks: 7

B23-551412

Total Appraised: \$28,015.86

Down Payment Required: \$4,202.38

Twp. 55N Rge. 14W Sec. 11, 12, 13, 14

47° 15.477' N 92° 3.754' W

Sale Administrator: Josh Carlson

Species	Sticks	Dia.
Aspen	4.8	9.8
Birch	3.4	9.4
Balsam Fir	2.4	7.3
Spruce-White	5.0	14.8
Maple-Red	2.6	8.5
Balm Of Gilead	4.0	9.1

### **Comments:**

**Expires: 4/15/2026** 

- There is an outbreak of Spruce Budworm infecting the Balsam Fir on this sale. Only currently live trees were cruised.

#### Access:

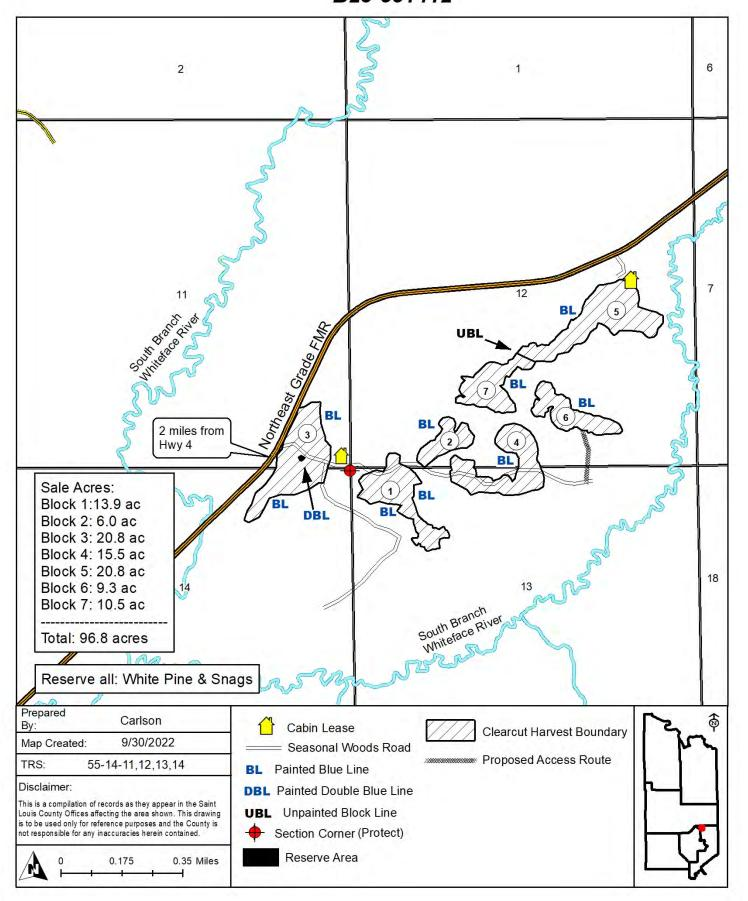
Timber is accessed utilizing NE Grade Forest Management Road and seasonal woods road (minimal upgrade needed).

### **Operational Periods:**

Block		<b>Operational Periods</b>						
1, 2, 3, 4, 5	5, 6, 7	Frozen ground or Dry s	oil after July 1st					
SOAV	Product		No Bid	<b>Total Volume</b>	A	Appraised V	alue	<b>Total Value</b>
Total	For All Block	ks						
	Aspen pu	lp & bolts		948 Cords	@	\$23.83	=	\$22,590.84
	Balm Of O	Gilead pulp & bolts		20 Cords	@	\$24.50	=	\$490.00
	Balsam Fi	r pulpwood		114 Cords	@	\$9.58	=	\$1,092.12
SOAV	Birch pul	pwood		272 Cords	@	\$6.31	=	\$1,716.32
SOAV	Red Mapl	le pulpwood		39 Cords	@	\$5.00	=	\$195.00
	Black Spr	uce pulpwood		10 Cords	@	\$19.27	=	\$192.70
	White Sp	ruce pulp & bolts		104 Cords	@	\$16.72	=	\$1,738.88
				1	[ota	Appraised	Value	\$28.015.86

<b>Volume Per Block</b>	Block 1	Block 2	Block 3	Block 4	Block 5	Block 6	Block 7
Aspen pulp & bolts	155	172	183	97	62	190	89
Balm Of Gilead pulp & bolts	8						12
Balsam Fir pulpwood	14	6	36	8	39	6	5
Birch pulpwood	34		94	78	29	22	15
Red Maple pulpwood	3			12		19	5
Black Spruce pulpwood	2		5			3	
White Spruce pulp & bolts	23	6	35	21	7	7	5

# St. Louis County **B23-551412**









Tract #: 25 Pike Lake Area C19230025

Total Appraised: \$13,667.03

Down Payment Required: \$2,050.05

Twp. 50N Rge. 17W Sec. 7, 8, 17

Sale Administrator: Mark Baker

46° 49.457' N 92° 32.032' W

Total Acres: 72.6 Blocks: 3

Species	Sticks	Dia.
Basswood	5.8	11.5
Birch	5.1	9.9
Maple-Red	3.9	9.4
Ash	4.5	10.2
Maple-Sugar	3.7	8.3
Aspen	5.7	13.7

F23-501707

### Comments:

**Expires: 4/15/2026** 

- Harvest operations may not begin until after January 1, 2024

#### Access:

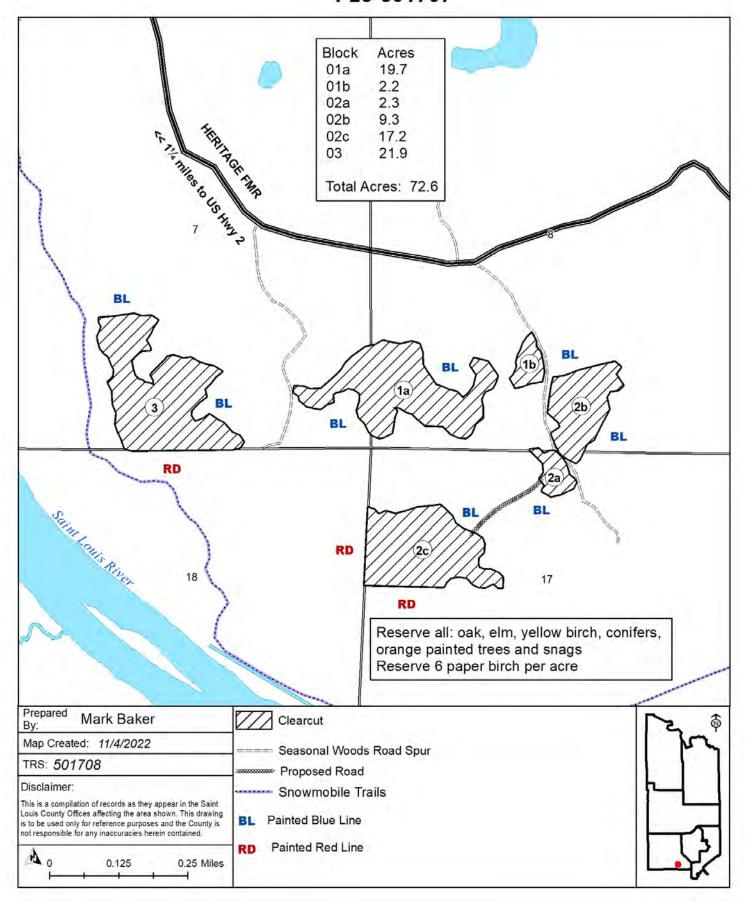
Access will come off US Hwy 2 via the Heritage Forest Management Road for approximately 11/4 miles to the sale.

Block	Operational Periods
All	Frozen ground

SOAV	Product	No Bid	<b>Total Volume</b>	Α	ppraised V	alue	<b>Total Value</b>
Total	For All Blocks						
SOAV	Ash pulpwood		225 Cords	@	\$5.00	=	\$1,125.00
	Aspen pulpwood		157 Cords	@	\$23.83	=	\$3,741.31
	Balm Of Gilead pulpwood		3 Cords	@	\$24.50	=	\$73.50
SOAV	Basswood pulpwood		498 Cords	@	\$7.12	=	\$3,545.76
	Birch pulpwood		344 Cords	@	\$6.31	=	\$2,170.64
SOAV	Red Maple pulpwood		344 Cords	@	\$5.00	=	\$1,720.00
SOAV	Sugar Maple pulpwood		233 Cords	@	\$5.54	=	\$1,290.82
			1	otal	Appraised	Value:	\$13.667.03

Volume Per Block	Block 1	Block 2	Block 3
Ash pulpwood	61	128	36
Aspen pulpwood	31	124	2
Balm Of Gilead pulpwood		3	
Basswood pulpwood	222	154	122
Birch pulpwood	157	50	137
Red Maple pulpwood	46	121	177
Sugar Maple pulpwood	148	59	26

# St. Louis County F23-501707









Tract #: 26 Pike Lake Area C19230026 Total Acres: 71.4

Total Appraised: \$70,211.53

Down Payment Required: \$10,531.73

46° 50.025' N 92° 49.072' W

Twp. 50N Rge. 20W Sec. 12

Sale Administrator: Mark Baker

Blocks: 4

Species	Sticks	Dia.
Aspen	6.3	11.0
Balm Of Gilead	5.1	11.9

F23-502012

### **Comments:**

**Expires: 4/15/2026** 

- A minimum of \$2,000 of the down payment will be retained and will be held until the satisfactory completion of the contract.
- The gate on the end of Lindstrom Road must be closed and locked at the end of each day.

Contact Sale Administrator regarding access to look at the sale.

### Access:

Block

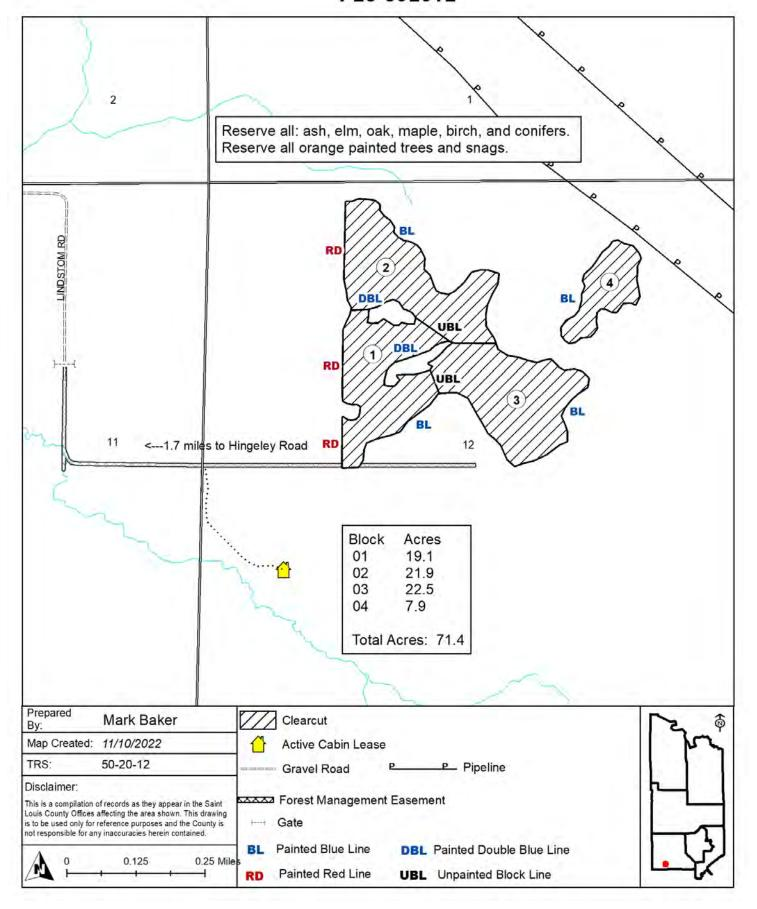
We have a permanent forestry easement through a gate on Lindstrom Road. The gate will be closed and locked at the end of every day.

All		Frozen ground				
SOAV	Product		No Bid	<b>Total Volume</b>	Appraised Value	<b>Total Value</b>
Total	For All Blocks	3				
	Aspen pulp	owood		2613 Cords	@ \$26.21 =	\$68,486.73
	Balm Of Gi	lead pulpwood		64 Cords	@ \$26.95 =	\$1,724.80
				T	ntal Annraised Value	\$70 211 53

Volume Per Block	Block 1	Block 2	Block 3	Block 4
Aspen pulpwood	707	811	833	262
Balm Of Gilead pulpwood	17	19	19	9

**Operational Periods** 

# St. Louis County F23-502012









Tract #: 27 Pike Lake Area C19230027 F23-541934

**Sale Administrator: Daniel Preiner** 

Twp. 54N Rge. 19W Sec. 34

47° 7.053' N 92° 44.276' W

C19230027 Total Acres: 60.5 Blocks: 2

Block

Total Appraised: \$17,688.00

Down Payment Required: \$2,653.20

Expires: 4/15/2026

SpeciesSticksDia.Spruce-Black3.47.4Tamarack3.47.4

### **Comments:**

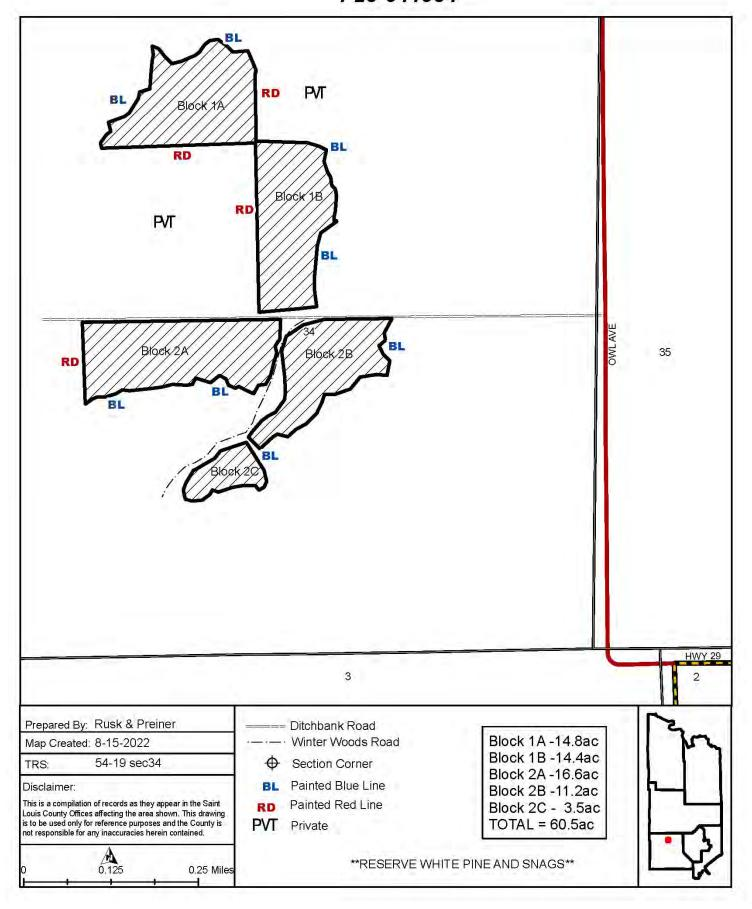
- This sale is being reoffered with reduced prices.
- Dead Tamarack that is utilized will be charged for at the sold price and it will not be charged for if not utilized.
- Whole tree chipping of Tamarack will not be allowed unless the chips can be scaled.

1, 2		Frozen ground					
SOAV	Product		No Bid	<b>Total Volume</b>	Appraised	l Value	<b>Total Value</b>
Total	For All Blocks	5					
	Black Spru	ce pulpwood		1076 Cords	@ \$15.00	=	\$16,140.00
	Tamarack	pulpwood	X	774 Cords	@ \$2.00	=	\$1,548.00
					otal Apprais	ed Value:	\$17,688.00

Volume Per Block	Block 1	Block 2
Black Spruce pulpwood	454	622
Tamarack pulpwood	334	440

**Operational Periods** 

# St. Louis County *F23-541934*









Tract #: 28 Pike Lake Area K23-521404

Sale Administrator: Josh Carlson

C19230028

Total Appraised: \$3,884.00 Down Payment Required: \$582.60

**Expires:** 

Twp. 52N Rge. 14W Sec. 4, 9

Total Acres: 63.7

Blocks: 4

Species	Sticks	Dia.
Spruce-Black	3.5	6.6
Maple-Red	3.0	8.7
Birch	3.8	10.4
Balsam Fir	3.3	9.2
Tamarack	5.0	10.0
Maple-Sugar	4.0	17.0

### **Comments:**

4/15/2026

- This sale is being reoffered with reduced prices.
- This sale is in the Emerald Ash Borer Quarantine Area.
- There is an outbreak of Spruce Budworm infecting mainly the Balsam Fir. Only trees that were live in 2020 were cruised

#### Access:

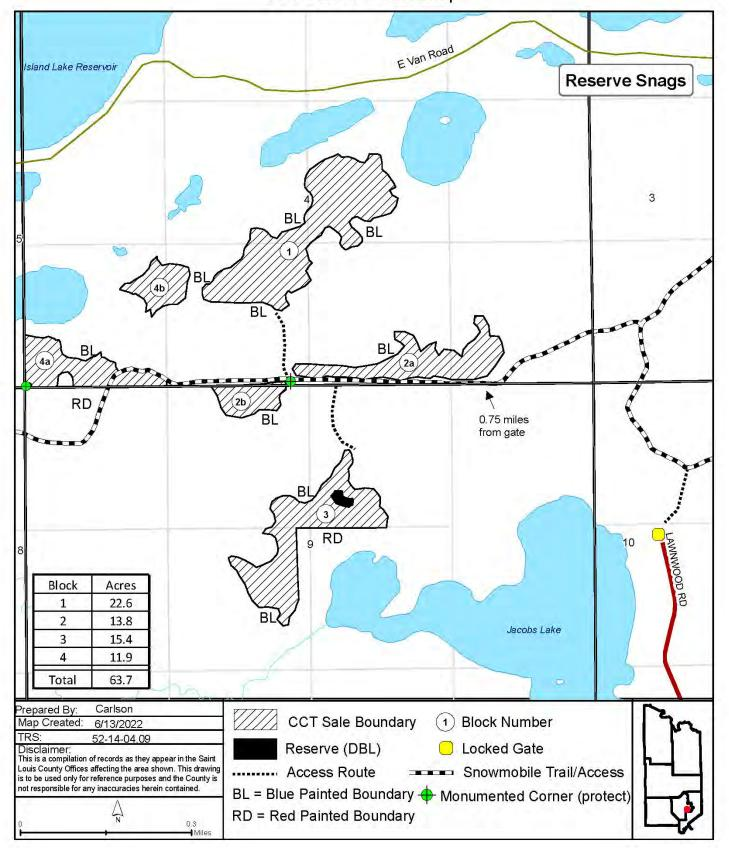
Sale is accessed utilizing the snowmobile trail.

Block	Operational Periods
1, 2, 3, 4	Frozen ground

SOAV	Product	No Bid	<b>Total Volume</b>	Α	ppraised V	'alue	Total Value
Total	Total For All Blocks						
	Aspen pulp & bolts		4 Cords	@	\$4.00	=	\$16.00
	Balm Of Gilead pulpwood		3 Cords	@	\$4.00	=	\$12.00
	Balsam Fir pulpwood		13 Cords	@	\$4.00	=	\$52.00
SOAV	Birch pulpwood		138 Cords	@	\$4.00	=	\$552.00
SOAV	Red Maple pulpwood		120 Cords	@	\$4.00	=	\$480.00
SOAV	Sugar Maple pulpwood		2 Cords	@	\$4.00	=	\$8.00
	Black Spruce pulp & bolts		686 Cords	@	\$4.00	=	\$2,744.00
	Tamarack pulpwood		5 Cords	@	\$4.00	=	\$20.00
			7	otal	Appraised	Value:	\$3,884.00

Volume Per Block	Block 1	Block 2	Block 3	Block 4
Aspen pulp & bolts			4	
Balm Of Gilead pulpwood				3
Balsam Fir pulpwood			4	9
Birch pulpwood			79	59
Red Maple pulpwood			67	53
Sugar Maple pulpwood				2
Black Spruce pulp & bolts	441	245		
Tamarack pulpwood	5			

# St. Louis County K23-521404 Sale Map









Tract #: 29
Pike Lake Area
C19230029

Total Acres: 109.3

Blocks: 5

K23-531415

Total Appraised: \$84,485.10

Down Payment Required: \$12,672.77

Expires: 4/15/2026

Sale Administrator: Erik Anton

Twp. 53N Rge. 14W Sec. 14, 15

47° 4.366' N 92° 5.720' W

Species	Sticks	Dia.
Aspen	5.5	13.1
Pine-Norway	7.3	15.8
Pine-Jack	5.5	11.8
Spruce-White	5.3	11.5
Birch	3.1	10.4
Balsam Fir	2.2	7.6

### **Comments:**

- The purchaser has the option to purchase this sale as advertised or to purchase all species, except for the pine species, as Sold On Appraised Volume (SOAV).
- There is an outbreak of Spruce Budworm infecting most Balsam Fir and some White Spruce on this sale. Only currently live trees were cruised.
- This sale is in the Emerald Ash Borer Quarantine Area.
- Roundwood chipping of designated scaled species will be allowed if scaling requirements are met.

#### Access:

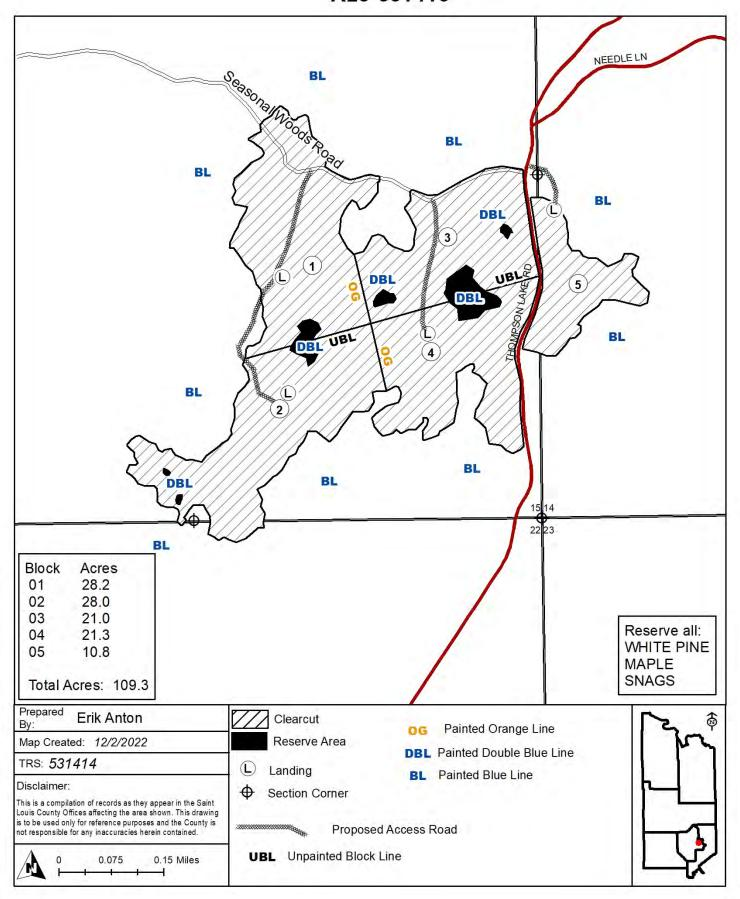
Sale will be accessed off the Thompson Lake Road. A pre-existing driveway and seasonal woods road exist and will be used for access to Blocks 1, 2, 3 and 4. The seasonal woods road will need to be turnpiked or graveled and a new road will be constructed for approximately 0.5 miles. The new access roads will also need to be turnpiked or graveled. Gravel exists within the sale area and can be used for construction. Block 3 will be accessed using a pre-existing access from a past thinning within the block.

Block	Operational Periods	
1, 2, 3, 4	Frozen ground or Dry soil after July 1st	
5	Frozen ground or Dry soil after road restrictions are lifted	

SOAV	Product	No Bid	<b>Total Volume</b>	Α	ppraised V	alue	<b>Total Value</b>
Total	For All Blocks						
	Aspen pulpwood		2055 Cords	@	\$28.59	=	\$58,752.45
	Balsam Fir pulpwood		79 Cords	@	\$11.49	=	\$907.71
SOAV	Birch pulpwood		86 Cords	@	\$7.57	=	\$651.02
	Jack Pine pulp & bolts		206 Cords	@	\$19.51	=	\$4,019.06
	Norway Pine pulp & bolts		417 Cords	@	\$35.51	=	\$14,807.67
	Black Spruce pulpwood		69 Cords	@	\$23.13	=	\$1,595.97
	White Spruce pulp & bolts		187 Cords	@	\$20.06	=	\$3,751.22
			-	otal	Appraised	Value:	\$84.485.10

Volume Per Block	Block 1	Block 2	Block 3	Block 4	Block 5
Aspen pulpwood	558	592	444	450	11
Balsam Fir pulpwood	24	20	15	15	5
Birch pulpwood	23	25	19	19	
Jack Pine pulp & bolts	12	16	12	12	154
Norway Pine pulp & bolts	240	31	23	23	100
Black Spruce pulpwood	16	21	16	16	
White Spruce pulp & bolts	29	30	23	23	82

# St. Louis County *K23-531415*









Tract #: 30 Pike Lake Area C19230030 Total Acres: 28.1

Blocks: 2

K23-531423

Total Appraised: \$3,490.00

Down Payment Required: \$523.50

6.0

**Expires:** 

Twp. 53N Rge. 14W Sec. 23

Sale Administrator: Erik Anton

47° 3.394' N 92° 4.578' W

Species	Sticks	Dia.
Pine-Norway	4.8	9.6
Aspen	4.4	8.9
Pine-White	6.5	22.4
Rirch	2.0	5.1

2.0

#### Comments:

4/15/2026

- No skidding permitted. All timber must be removed with a forwarder.
- This sale includes a self-directed thinning. 15-foot-wide skid trails will be cut with 40-foot-wide leave strips. Harvesting and skidding equipment width must not exceed 12 feet.
- This sale is in the Emerald Ash Borer Quarantine Area.

# Maple-Red **Access:**

Block

A woods road spur off the Alden Lake Forest Management Road will be used for sale access. Block 1 runs along the woods road and will be used for decking and trucking. A summer road will need to be constructed for approximately 0.3 miles; a large portion of this road is pre-existing cabin lease access but will need upgrading for summer use. About 300 feet of this road is through regeneration.

### **Operational Periods:**

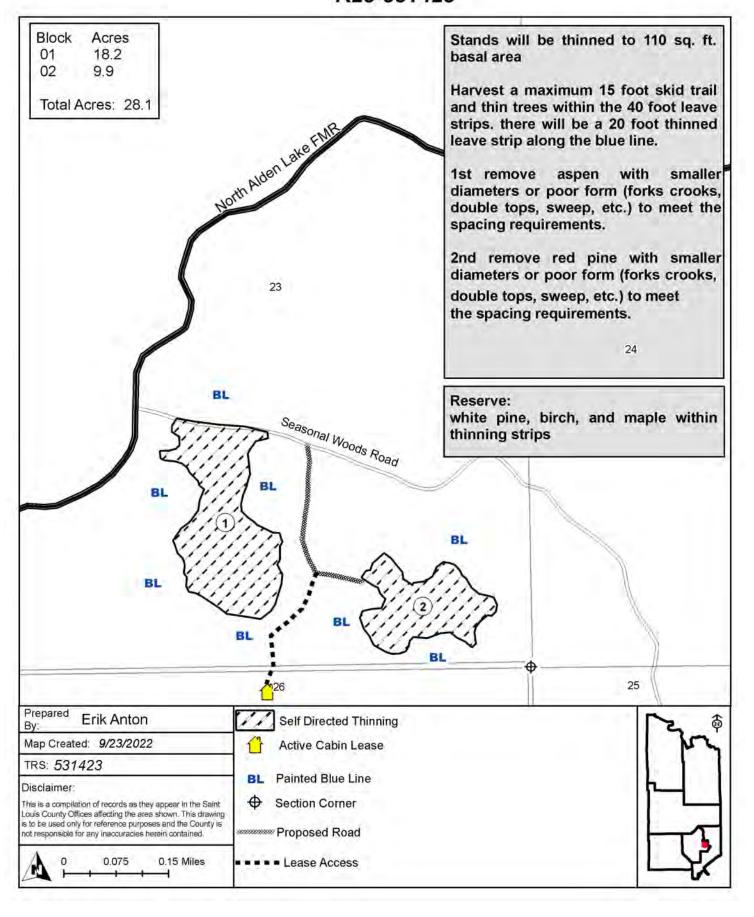
- Pine Harvest: August 1 to March 15 for Block 1 and 2.
- See Provision 3.1.6 for operation requirements between July 1 and August 1.

**Operational Periods** 

		o per autonari i errous						
1, 2		Frozen ground or Dry s	oil after July 1st					
SOAV	Product		No Bid	<b>Total Volume</b>	A	ppraised V	alue	<b>Total Value</b>
Total	For All Block	rs						
	Aspen pul	pwood		89 Cords	@	\$5.00	=	\$445.00
	Birch pulp	owood		10 Cords	@	\$5.00	=	\$50.00
	Red Maple	e pulpwood		10 Cords	@	\$5.00	=	\$50.00
	Norway P	ine pulp & bolts		579 Cords	@	\$5.00	=	\$2,895.00
	White Pin	e pulpwood		10 Cords	@	\$5.00	=	\$50.00
				1	otal	Appraised	Value:	\$3,490.00

Volume Per Block	Block 1	Block 2
Aspen pulpwood	89	
Birch pulpwood	5	5
Red Maple pulpwood		10
Norway Pine pulp & bolts	394	185
White Pine pulpwood	5	5

# St. Louis County K23-531423







Blocks: 3

### St. Louis County February 16, 2023 Timber Auction



Tract #: 31 Pike Lake Area C19230031 Total Acres: 60.2 K23-551417

Total Appraised: \$39,219.96

Down Payment Required: \$5,882.99

**Expires: 4/15/2026** 

Twp. 55N Rge. 14W Sec. 17, 20, 21

47° 14.691' N 92° 8.204' W

Sale Administrator: Tim Rutka

Species	Sticks	Dia.
Aspen	5.0	12.9
Maple-Sugar	3.3	10.1
Balsam Fir	3.4	8.7
Birch	3.8	11.0
Ash	3.7	9.6
Pine-White	6.5	19.0

#### Access:

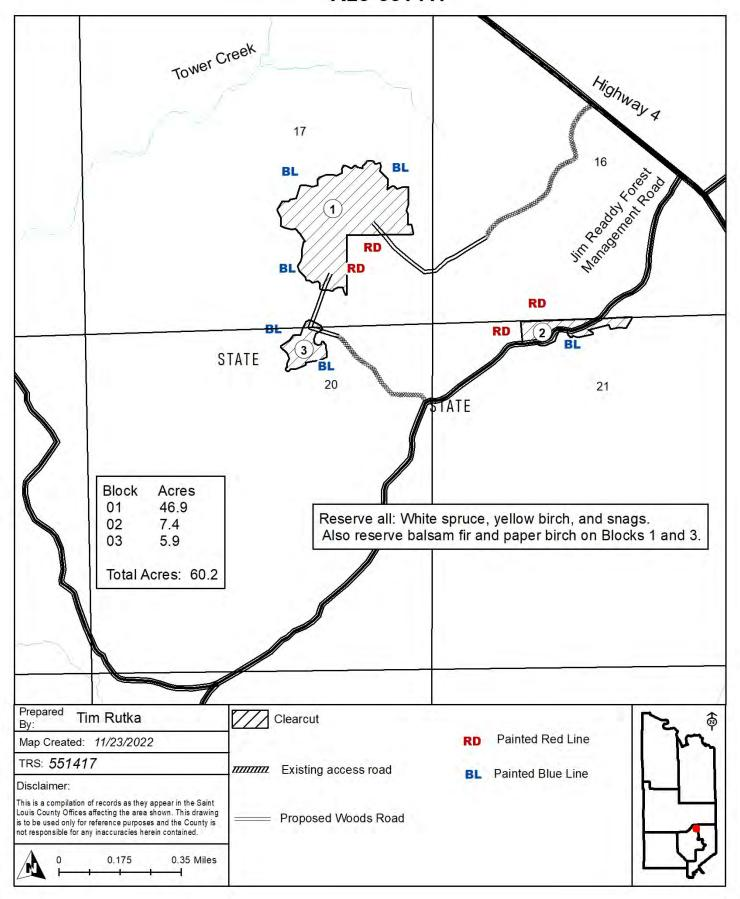
The north route is 2,800 feet of existing road and 2,150 feet of new road primarily over a previously used winter skid trail. The south road is 5,500 feet on the Jim Readdy Forest Management Road, then 1,850 feet over a previously used winter road and then 500 feet of new road through 18 year old Aspen regeneration.

Block	Operational Periods
1, 3	Frozen ground
2	Frozen ground or Dry soil after road restrictions are lifted

SOAV	Product	No Bid	<b>Total Volume</b>	A	ppraised V	alue	<b>Total Value</b>
Total	For All Blocks						
SOAV	Ash pulpwood		41 Cords	@	\$5.50	=	\$225.50
	Aspen pulpwood		1377 Cords	@	\$26.21	=	\$36,091.17
	Balsam Fir pulp & bolts		62 Cords	@	\$10.53	=	\$652.86
SOAV	Birch pulpwood		61 Cords	@	\$6.94	=	\$423.34
SOAV	Red Maple pulpwood		6 Cords	@	\$5.50	=	\$33.00
SOAV	Sugar Maple pulpwood		257 Cords	@	\$6.09	=	\$1,565.13
	White Pine pulpwood		9 Cords	@	\$25.44	=	\$228.96
			7	otal	Appraised	Value:	\$39,219.96

<b>Volume Per Block</b>	Block 1	Block 2	Block 3
Ash pulpwood	41		
Aspen pulpwood	1193	10	174
Balsam Fir pulp & bolts		62	
Birch pulpwood		61	
Red Maple pulpwood	6		
Sugar Maple pulpwood	223		34
White Pine pulpwood		9	

# St. Louis County *K23-551417*









Tract #: 32 Pike Lake Area C19230032 Total Acres: 30.7

Blocks: 2

K23-551421

Total Appraised: \$12,298.16

Down Payment Required: \$1,844.72

**Expires: 4/15/2026** 

Twp. 55N Rge. 14W Sec. 21, 22, 28

Sale Administrator: Alexander Richardson

47° 13.832' N 92° 7.126' W

Species	Sticks	Dia.
Pine-Norway	8.1	17.4
Pine-White	6.8	15.1
Balsam Fir	1.6	6.4
Birch	3.1	11.3
Maple-Red	2.0	7.4
Spruce-White	3.0	6.5

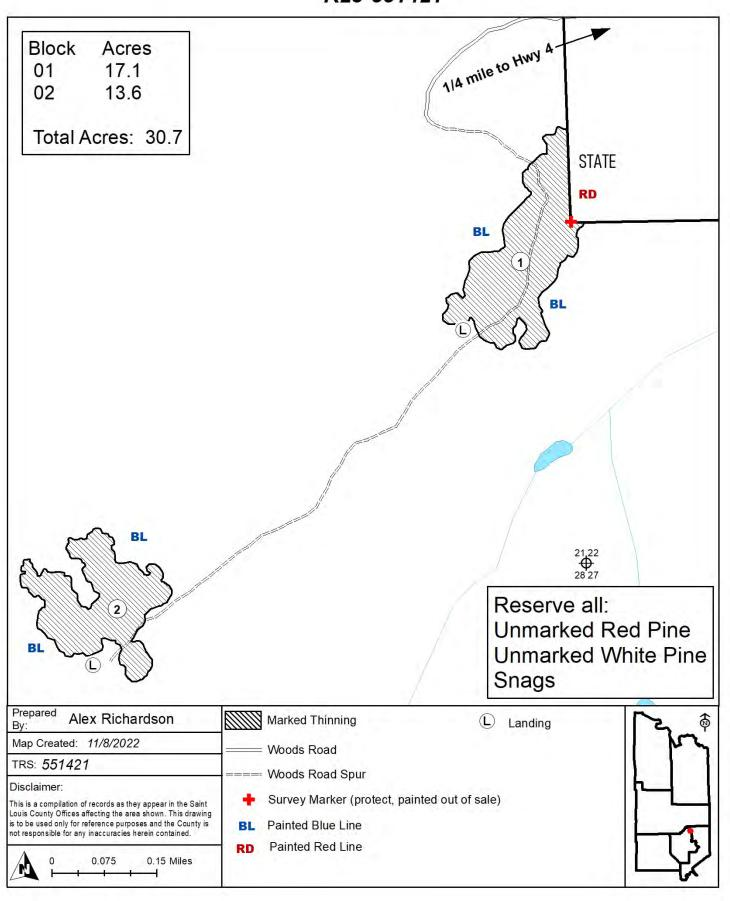
### **Operational Periods:**

- Pine Harvest: August 1 to March 15 for Blocks 1, 2

Block		<b>Operational Periods</b>							
1, 2									
SOAV	Product		No Bid	<b>Total Volume</b>	<b>Appraised Value</b>			<b>Total Value</b>	
Total For All Blocks									
	Balsam Fir pulpwood			63 Cords	@	\$9.58	=	\$603.54	
	Birch pulpwood			43 Cords	@	\$6.31	=	\$271.33	
Red Maple pulpwood				5 Cords	@	\$5.00	=	\$25.00	
	Norway Pine pulp & bolts			323 Cords	@	\$29.59	=	\$9,557.57	
	White Pine	e pulp & bolts		76 Cords	@	\$23.12	=	\$1,757.12	
	White Spri	uce pulpwood		5 Cords	@	\$16.72	=	\$83.60	
	Total Appraised Value:					\$12,298,16			

Volume Per Block	Block 1	Block 2
Balsam Fir pulpwood	22	41
Birch pulpwood	18	25
Red Maple pulpwood	3	2
Norway Pine pulp & bolts	164	159
White Pine pulp & bolts	25	51
White Spruce pulpwood	5	

# St. Louis County *K23-551421*



# Exhibit B1. Harvesting Provisions Standard Contract Provisions

### 1. Access, Landings and Skid Trails

### 1.1. Location

- 1.1.1 Std The location and construction of roads, skid trails, and landings must be approved by the Seller.
- 1.1.2 Std Place fueling and maintenance areas outside of filter strips, riparian management zones and wetlands, where possible. Locations must be approved by the Seller.

### 1.2. Specifications

- 1.2.1 Std No leaning, hanging or bent trees will be left, nor will stumps or debris be pushed against standing timber.
- 1.2.2 Std Placement of earthen material or corduroy may be required to prevent excessive rutting on roads or skid trails, as determined by the Seller.
- 1.2.3 Std All borrow pits, ditches and other exposed soil areas must be sloped to 2:1 or flatter unless approved by the Seller.
- 1.2.4 Std All logging roads and skid trails must be shaped so as to allow for proper drainage and erosion control at all times.
- 1.2.5 Std Water control structures, such as water bars, slash mats, diversion channels, hay bales or other appropriate measures must be constructed and maintained as needed or as determined by the seller.

### 1.3. Maintenance

1.3.1 Std - Purchaser must maintain or immediately repair any access that is located on an established road or trail. If damage occurs to a public road, purchaser will immediately contact the Seller and the road authority for direction and repair requirements.

### 1.4. Gating and Signing

1.4.1 Std - A sign, provided by the Seller, with the Timber Harvesting Contract number will be posted and maintained by Purchaser on the access to the sale area.

### 2. Slash

2.0.1 Std - No slash may be left within 50 feet of any road, trail, stream, red painted harvest boundary or structure unless otherwise agreed upon.

### 3. Harvest Practices

- 3.0.1 Std Cutting must proceed in a manner which will protect site productivity and ensure regeneration.
- 3.0.2 Std Painted boundary trees must not be cut.
- 3.0.3 Std Exposure of mineral soil must be minimized in filter strips. Equipment movement in the filter strip should generally be perpendicular to the wetland and not parallel to it.

Standard Contract Provisions Exhibit B1 - Page 1 of 3

# Exhibit B1. Harvesting Provisions Standard Contract Provisions

- 3.0.4 Std Skidding of timber within the right-of-way or across any road must be approved by the Seller.
- 3.0.5 Std Stump heights must be no more than the stem diameter or 10" whichever is less.

### 4. Reserves

4.0.1 Std - Reserve and limit damage to pre-existing coarse woody debris.

### 5. Operational Periods

### 5.1. Harvest and Skidding

- 5.1.1 Std Purchaser is responsible for monitoring conditions and postponing, shutting down or modifying operations to prevent site damage.
- 5.1.16 Std -If this contract was purchased under restricted bidding conditions, the contract is deemed non-transferable and cannot be reassigned.

### 7. Other

7.0.1 Std - If an unsafe condition is identified, the purchaser is required to take immediate steps to mitigate the hazard and notify the Seller.

### 8. Scaling of Timber

- 8.0.1 Std Products to be ground scaled must be piled so that an accurate scale can be made.
- 8.0.2 Std Consumer Scaling
  - (1) The instructions in the load ticket booklet are part of this agreement.
  - (2) A scale ticket must accompany each load of scaled species delivered.
  - (3) Any penalties assessed against the Purchaser will be charged to the contract and subtracted from any block credit, downpayment balance or will be billed for each penalty assessed.
  - (4) Consumer Scaling is not allowed after the contract completion date unless a Consumer Scaling extension has been authorized by the Seller. Therefore, with the exception of SOAV wood and wood under a Consumer Scaling extension, all cut products that remain on the landings must be scaled by the seller.
- 8.0.3 Std Purchaser must give the Seller three days notice before on-site scales will be made. The Seller's costs may be billed to the Purchaser for all scaling involving less than 30 cords per scaling trip.

### 9. Timber Utilization

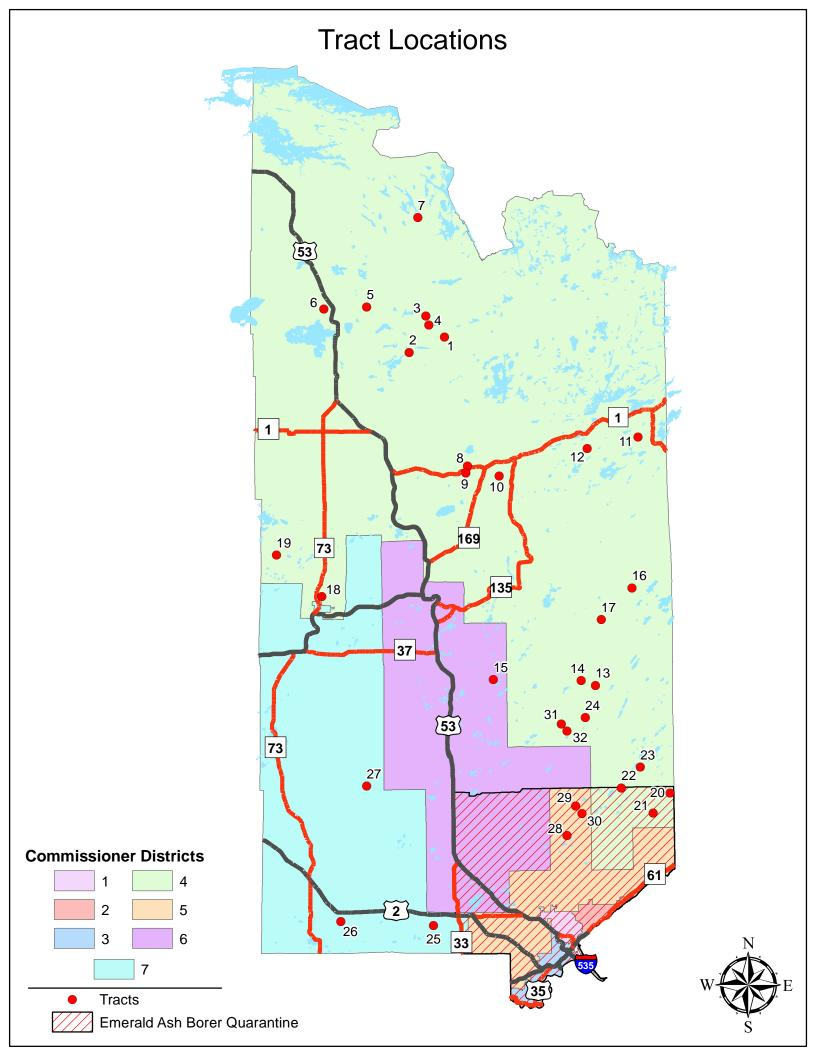
9.0.1 Std - No snags or coarse woody debris may be utilized.

Standard Contract Provisions Exhibit B1 - Page 2 of 3

# Exhibit B1. Harvesting Provisions Standard Contract Provisions

- 9.0.2 Std All bole material in the main stem of trees of the species listed in the Contract as harvest trees which contain one 100-inch cordwood sticks with a top diameter of at least 3 inches for spruce and tamarack and 4 inches for all other species are included in the sale volume. All other material will be defined as residual (tops, limbs and undersized).
- 9.0.3 Std Purchaser will be billed for any timber that is sold and not utilized.
- 9.0.4 Std Some or all of the down payment may be held to ensure removal of bio-fuels piles.
- 9.0.5 Std Piles left on site beyond one year from completion of a Block may be disposed of by the Seller at the Purchaser's expense.
- 9.0.6 Std The Purchaser will notify the Seller of their intention to store cut products, including residues to be chipped, prior to placing any piles. The location of piles and their size will be at the Seller's discretion.
- 9.0.7 Std No less than 20% of the harvested tops on the sale must be reserved and evenly distributed on the site. The Seller and Purchaser will determine which species or combination of species will have tops reserved. No refunds will be made for residuals that are reserved.
- 9.0.8 Std SOAV species are intended to include the entire above ground portion of the tree, including residuals and may be removed at the discretion of the contractor, unless otherwise specified. Roundwood measure is shown for bidding purposes only, and does not include any estimate of residuals.
- 9.0.9 Std The residuals of the Scaled species will be available for purchase on this sale. A contract amendment for the additional volume must be completed and additional payment made before any residuals may be removed.


Standard Contract Provisions Exhibit B1 - Page 3 of 3





# Land and Minerals Department

# **Sealed Bid Timber Auction**



February 16, 2023 9:30 a.m.

**Barrier Free:** All St. Louis County Timber Auctions are accessible to people with disabilities. Attempts will be made to accommodate any other individual needs for special services. Contact the St. Louis County Land and Minerals Department (218-726-2606) prior to the auction, so necessary arrangements can be made.