

Land and Minerals Department


Public Oral Timber Auction

November 3, 2022

11:00 A.M.

Cotton Town Hall

Government Services Center 320 West 2nd Street, Suite 302 Duluth, MN 55802 218-726-2606 Pike Lake Area Office 5713 Old Miller Trunk Highway Duluth, MN 55811 218-625-3700 Virginia Area Office 7820 Highway 135 Virginia, MN 55792 218-742-9898



NOTICE OF ST. LOUIS COUNTY PUBLIC ORAL TIMBER AUCTION

Notice is hereby given that the St. Louis County Auditor shall sell to the highest bidder the designated timber located on the following described parcels of land forfeited to the state for the nonpayment of taxes, which have been classified and appraised as provided by Minnesota Statutes 282.04, Subd. 1(1982); and that this auction may include other lands which the St. Louis County Land and Minerals Department is authorized to manage, subject, in part, to the following conditions:

- 1. To be eligible to bid at a St. Louis County Timber auction, a Responsible Operator Application Form must be on file at the St. Louis County Land and Minerals Department, 320 West 2nd Street, Suite 302, Duluth, MN 55802, at least two (2) working days prior to the auction. An application can be obtained at any Land and Minerals Department Office.
- 2. A minimum of **fifteen (15) percent** of the appraised value shall be paid immediately following the auction along with obtaining contractor signature. Fully signed contracts will be mailed to winning bidders after the auction. The remaining balance shall be paid prior to entry. **REQUIRED DOWN PAYMENT IS SPECIFIED ON LIST.**
- 3. Minimum bid shall be the appraised value of the sale. Bids shall be at one (1) or more percent over and above the appraised prices. The final percent bid is to be added to the price of each kind of timber advertised, unless otherwise stipulated in individual contract regulations. Species denoted as No Bid will not be subject to the percent bid increase.
- 4. Many of the tracts have special requirements. The St. Louis County Land and Minerals Department offers sales of various sizes, species and products to meet the needs of a wide variety of purchasers. There are some sales offered on this auction that allow the purchaser to decide if they want to purchase the sale as offered, either all species scaled or a mix of scaled and SOAV species, or choose to have all the species sold as SOAV. These are identified with the following sentence in the comments of each tract: "The purchaser has the option to purchase this sale as advertised or to purchase all species as Sold On Appraised Volume (SOAV)". If there is any conflict between the Timber Sale Package and this advertisement, the Timber Sale Package is the controlling document. The Timber Sale Package contains maps, volume and values, contract information and harvest provisions, and is available at the applicable AREA OFFICE listed below or on the county website:

Pike Lake Area
Mark Pannkuk, Area Land Manager
5713 Old Miller Trunk Highway
Duluth, MN 55811

218-625-3700

Virginia Area
Dave Skurla, Area Land Manager
7820 Highway 135
Virginia, MN 55792

218-742-9898

STLOUISCOUNTYMN.GOV

Sale will be held at:
Cotton Town Hall
Highway 53, Cotton, MN
11:00 A.M. - November 3, 2022

St. Louis County Land and Minerals Department does not accept cash payments.

Payment must be made by Check or Money Order.

Published as follows is the list of timber to be offered at public auction sale as announced and advertised in the official newspaper within this county.

Please Note:

Successful bidders pay down payment and submit signature immediately following the auction. For contracts offering the option of choosing Sold On Appraised Volume (SOAV), successful bidders must elect to choose this option when paying the down payment pursuant to Minnesota Statute 90.14.

Timber Sale Operators must have the following minimum training for at least the owner of the firm and the foreman who will supervise the logging on St. Louis County Tax Managed Lands:

- Master Logging Certification; or
- Minnesota Logger Education (MLEP) Member in Good Standing; or SFI Training FISTA member: or
- Training equivalent to the Minnesota SFI Implementation Committee Training Standard for a trained Professional Logger.

All field employees must have training in best management practices.

Depending on the trends of the Covid-19 virus, the auction may be held outside under the Pavilion.







Tract #: 1 Virginia Area C19220085 **Total Acres: 85.2** C22-632031 Total Appraised: \$47,354.09 **Down Payment Required:** \$7,103.11

Twp. 63N Rge. 20W Sec. 30, 31

Sale Administrator: Shontel Adam

47° 54.047' N 92° 56.493' W

Blocks: 2

Species	Sticks	Dia.
Spruce-Black	4.0	7.6
Aspen	4.3	9.0
Tamarack	4.8	8.0
Balm Of Gilead	3.7	9.9

Comments:

Expires: 4/15/2025

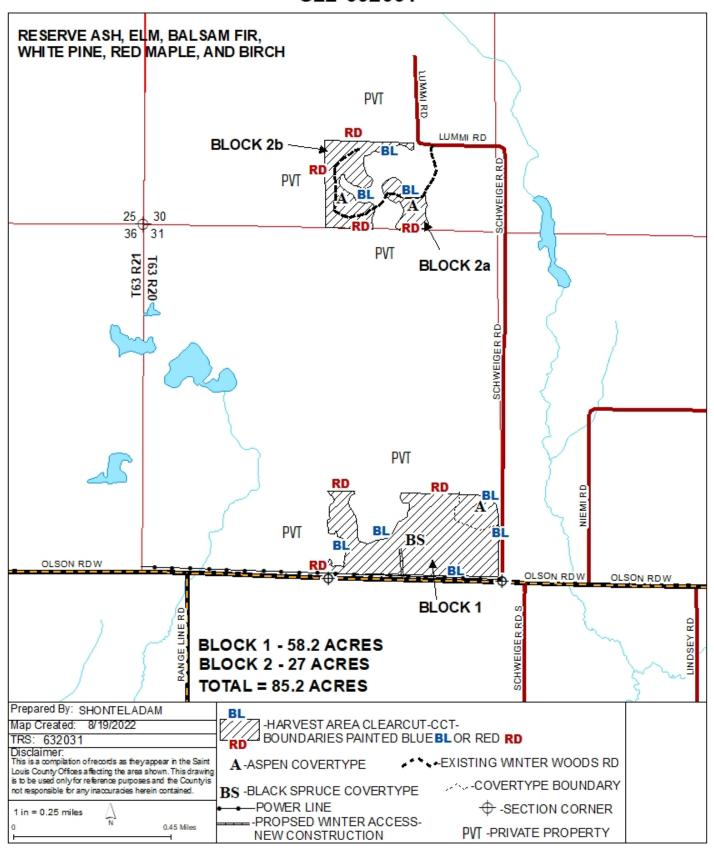
- The purchaser has the option to purchase this sale as advertised or to purchase all species as Sold On Appraised Volume (SOAV).
- Harvesting the residual tops or whole tree chipping/grinding will not be allowed.

Block	Operational Periods
1 & 2	Frozen ground

SOAV	Product	No Bid	Total Volume	Appraised Value	e Total Value
Total	For All Blocks				
	Aspen pulpwood		635 Cords	@ \$19.44	= \$12,344.40
	Balm Of Gilead pulpwood		81 Cords	@ \$19.44	= \$1,574.64
	Black Spruce pulpwood		1722 Cords	@ \$19.15	= \$32,976.30
	Tamarack pulpwood		125 Cords	@ \$3.67	\$458.75
			Т	otal Appraised Val	ue: \$47,354.09

Volume Per Block	Block 1	Block 2
Aspen pulpwood	39	596
Balm Of Gilead pulpwood		81
Black Spruce pulpwood	1722	
Tamarack pulpwood	125	

St. Louis County C22-632031







Tract #: 2 Virginia Area C19220086

Total Acres: 7.8 Blocks: 1

C22-632105 **Total Appraised:** \$1,767.60

Down Payment Required: Expires: 4/15/2025 Sale Administrator: Kyle Andrews Twp. 63N Rge. 21W Sec. 5

47° 58.479' N 93° 2.816' W

Species	Sticks	Dia.			
Aspen	4.2	8.7			
Balm Of Gilead	3.6	7.6			
Ash	2.0	6.0			

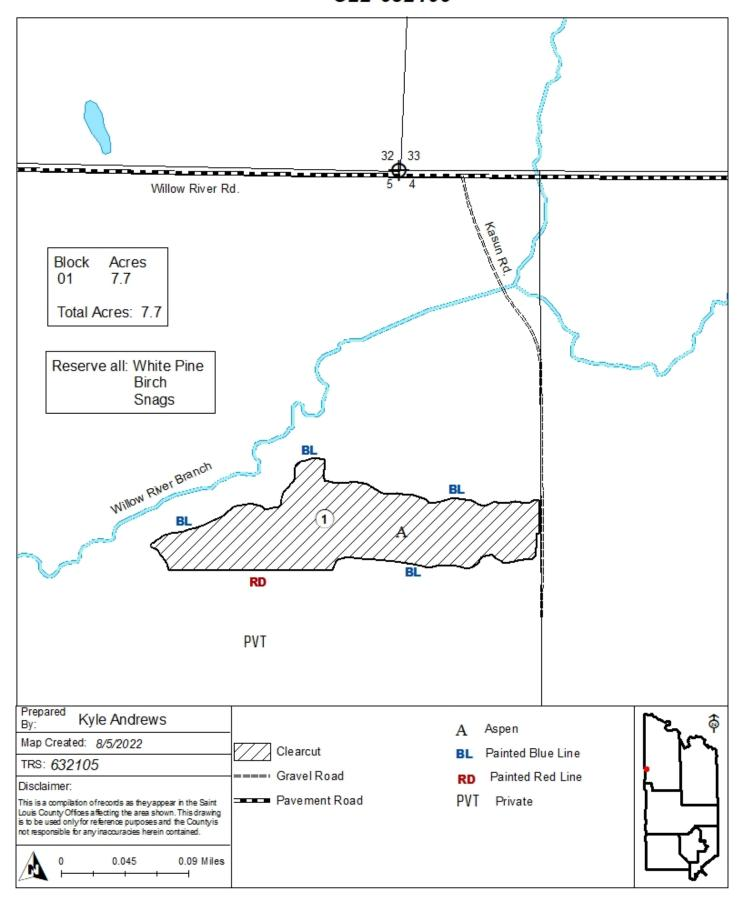
Comments:

\$265.14

- The purchaser has the option to purchase this sale as advertised or as sold on appraised volume (SOAV).
- Whole tree chipping/grinding will not be allowed if the sale is purchased as a scaled option.
- This sale does not meet the St. Louis County Land and Minerals Department cruising error standards. Please contact Sale Administrator for more information.

Block		Operational Periods						
1		Frozen ground						
SOAV	Product		No Bid	Total Volume	A	ppraised V	alue	Total Value
Total	For All Blocks	S						
	Ash pulpw	ood		1 Cords	@	\$2.70	=	\$2.70
	Aspen pulp	pwood		95 Cords	@	\$15.90	=	\$1,510.50
	Balm Of Gi	ilead pulpwood		16 Cords	@	\$15.90	=	\$254.40
				T	otal	Appraised	Value:	\$1,767.60

St. Louis County C22-632105







Tract #: 3 Virginia Area C19220087 Total Acres: 74.5

Blocks: 2

C22-651727

Total Appraised: \$14,601.40

Down Payment Required: \$2,190.21

Expires: 4/15/2025

Sale Administrator: Casey Anderson
Twp. 65N Rge. 17W Sec. 27, 28

48° 4.816' N 92° 30.605' W

Species	Sticks	Dia.
Pine-Norway	4.2	8.9
Aspen	3.3	9.2
Balsam Fir	2.6	7.4
Pine-Jack	3.1	8.9
Birch	2.0	6.7
Spruce-White	3.2	12.3

Comments:

- This sale includes a self-directed thinning. 15-foot-wide skid trails will be cut with 40-foot-wide leave strips. Harvesting and skidding equipment width must not exceed 12 feet.

Operational Periods:

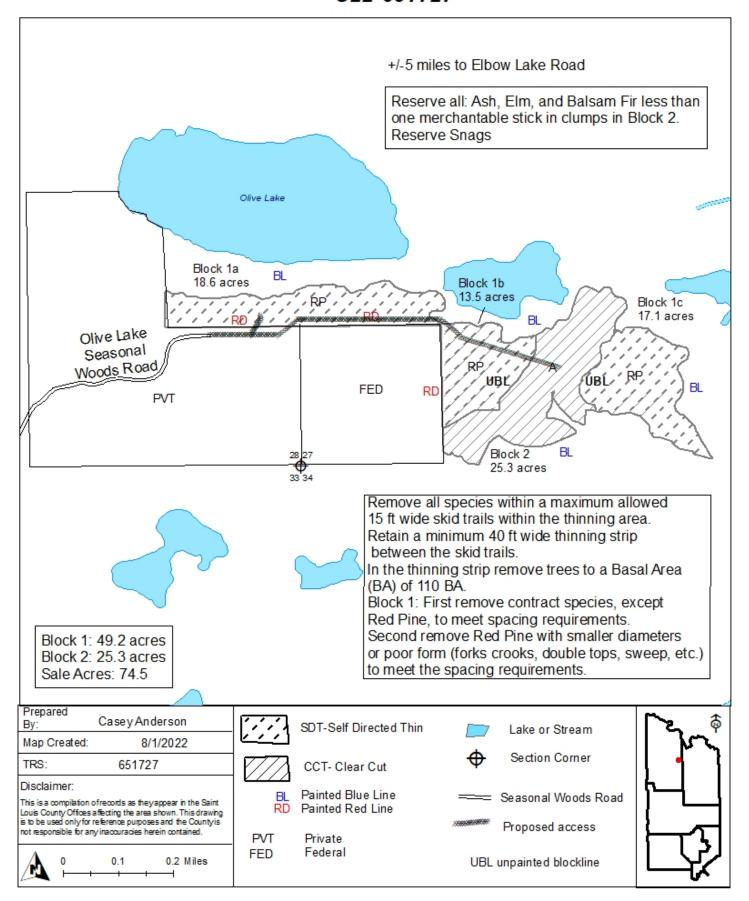
- Pine Harvest: August 1 to March 15 for Block 1

Block	Operational Periods
1	
2	Frozen ground

SOAV	Product	No Bid	Total Volume	Appraised Value		alue	Total Value
Total	For All Blocks						
	Aspen pulpwood		693 Cords	@	\$15.90	=	\$11,018.70
	Balm Of Gilead pulpwood		3 Cords	@	\$15.90	=	\$47.70
	Balsam Fir pulpwood		106 Cords	@	\$5.00	=	\$530.00
	Birch pulpwood		23 Cords	@	\$5.00	=	\$115.00
	Red Maple pulpwood		10 Cords	@	\$5.00	=	\$50.00
	Jack Pine pulpwood		35 Cords	@	\$5.00	=	\$175.00
	Norway Pine pulpwood		498 Cords	@	\$5.00	=	\$2,490.00
	Black Spruce pulpwood		19 Cords	@	\$5.00	=	\$95.00
	White Spruce pulpwood		16 Cords	@	\$5.00	=	\$80.00
			Т	otal	Appraised	Value:	\$14,601.40

Volume Per Block	Block 1	Block 2
Aspen pulpwood	136	557
Balm Of Gilead pulpwood		3
Balsam Fir pulpwood	35	71
Birch pulpwood	3	20
Red Maple pulpwood	3	7
Jack Pine pulpwood	35	
Norway Pine pulpwood	498	
Black Spruce pulpwood	3	16
White Spruce pulpwood	7	9

St. Louis County C22-651727







\$520.20 \$6,587.35

Tract #: 4 Virginia Area C19220088 Total Acres: 27.1 Blocks: 1 C22-652014

Total Appraised: \$6,587.35

Down Payment Required: \$988.10

Expires: 4/15/2025

Twp. 65N Rge. 20W Sec. 11, 14

Sale Administrator: Hayden Pocquette

48° 7.244' N 92° 52.018' W

Species	Sticks	Dia.
Pine-Norway	5.7	17.4
Aspen	5.3	14.4
Birch	3.2	8.4
Balsam Fir	1.9	5.9
Maple-Red	2.1	7.1
Spruce-White	3.0	8.7

Comments:

- Harvesting the residual tops or whole tree chipping/grinding will not be allowed.

36 Cords @

\$14.45

Total Appraised Value:

- This sale does not meet our cruising error standards. Please talk to the Sale Administrator for more information.
- All species will be scaled.

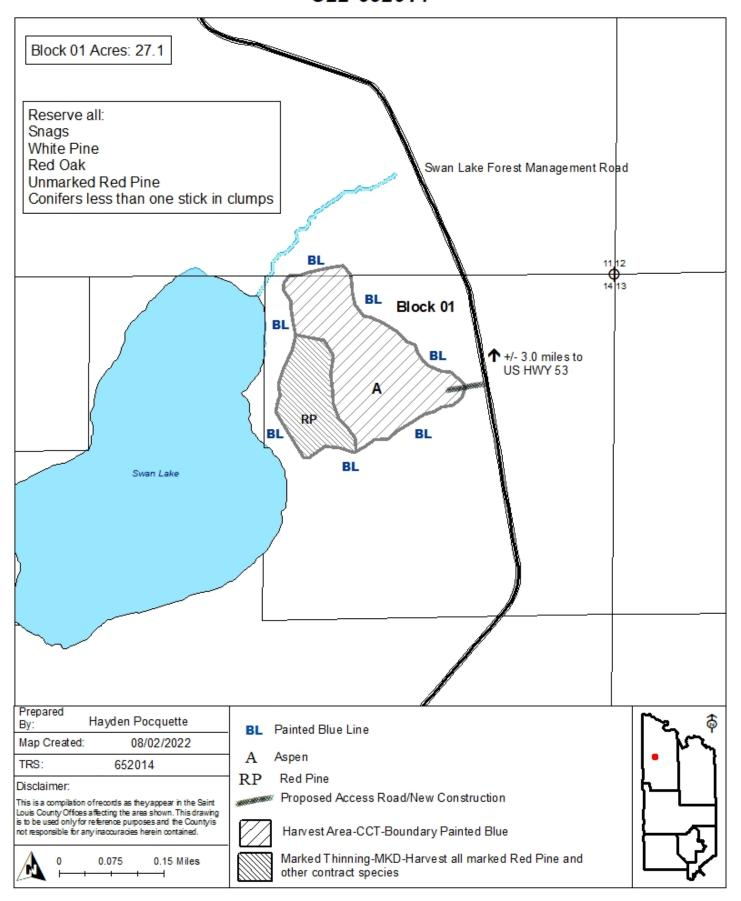
Operational Periods:

Clearcut Area: July 1 to frozen ground for Block 1Thinning Area: August 1 to March 15 for Block 1

White Spruce pulpwood

Block		Operational Perio	ds					
1		Frozen ground or [Dry soil after July 1st					
SOAV	Product		No Bid	Total Volume	A	Appraised \	/alue	Total Value
Total	For All Blocks	s						_
	Aspen pul	pwood		182 Cords	@	\$17.67	=	\$3,215.94
	Balsam Fir pulpwood		52 Cords	@	\$10.32	=	\$536.64	
	Birch pulp	wood		56 Cords	@	\$5.04	=	\$282.24
	Red Maple	pulpwood		41 Cords	@	\$2.97	=	\$121.77
	Jack Pine	pulpwood		7 Cords	@	\$16.48	=	\$115.36
	Norway Pi	ne pulp & bolts		60 Cords	@	\$29.92	=	\$1,795.20

St. Louis County C22-652014







\$7,148.44

Tract #: 5 Virginia Area C19220089 Total Acres: 34.3

Blocks: 1

E22-601515

Total Appraised: \$7,148.44

Down Payment Required: \$1,072.27

Expires:

Twp. 60N Rge. 15W Sec. 15

Sale Administrator: James Simons

47° 40.951' N 92° 14.385' W

Species	Sticks	Dia.
Aspen	3.8	7.3
Spruce-White	5.0	11.8
Balsam Fir	2.9	7.5
Ash	3.3	8.0
Pine-Jack	4.5	11.5
Spruce-Black	3.5	8.0

Operational Periods

Comments:

4/15/2025

- The purchaser has the option to purchase this sale as advertised or to purchase all species as Sold On Appraised Volume (SOAV).
- Whole tree chipping/grinding will not be allowed if the sale is purchased as a scaled option.

Total Appraised Value:

- A minimum of \$1,000 of the down payment will be retained and will be held until the satisfactory completion of the contract.

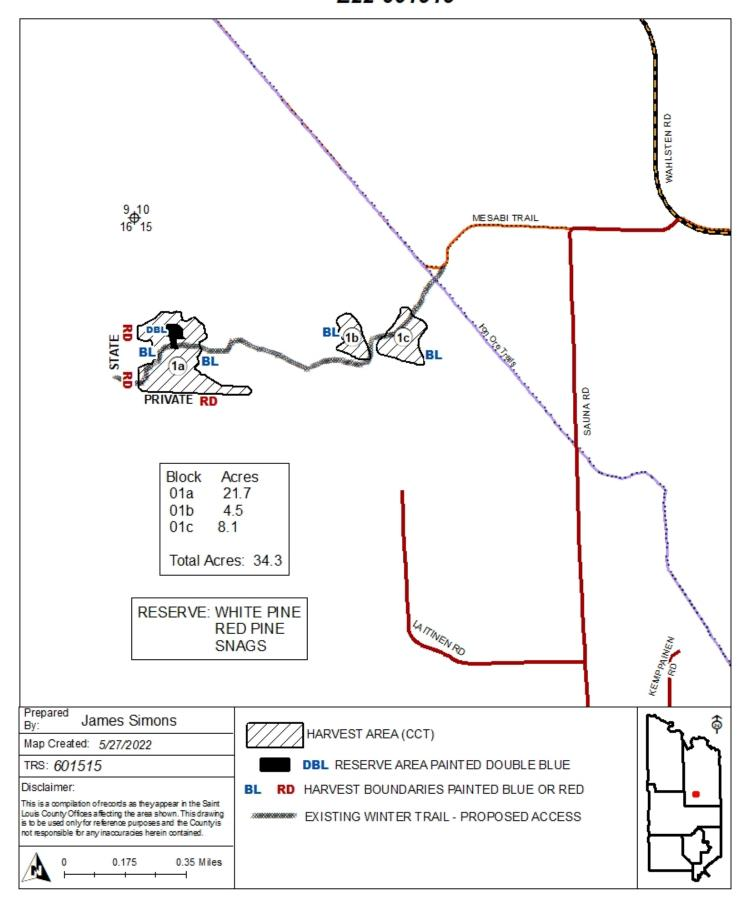
Access:

Block

Highway #26 (Walsten Road) to #627 (Sauna Road). The Mesabi Trail will be used for a portion of the winter access.

1		Frozen ground						
SOAV	Product	J	No Bid	Total Volume	A	Appraised V	alue	Total Value
Total I	For All Blocks							
	Ash pulpwe	ood		6 Cords	@	\$3.00	=	\$18.00
	Aspen pulp	owood		368 Cords	@	\$17.67	=	\$6,502.56
	Balsam Fir	pulpwood		15 Cords	@	\$10.32	=	\$154.80
	Birch pulpy	wood		4 Cords	@	\$5.04	=	\$20.16
	Red Maple	pulpwood		4 Cords	@	\$2.97	=	\$11.88
	Jack Pine p	ulpwood		5 Cords	@	\$16.48	=	\$82.40
	Black Sprud	ce pulpwood		4 Cords	@	\$17.41	=	\$69.64
	White Spru	ice pulpwood		20 Cords	@	\$14.45	_=_	\$289.00

St. Louis County E22-601515







\$14.45

\$14,884.00

 Tract #: 6
 E22-601623
 Sale Administrator: Tom Salzer

 Virginia Area
 Total Appraised: \$14,884.00
 Twp. 60N Rge. 16W Sec. 22, 23

 C19220090
 Down Payment Required: \$2,232.60
 \$2,232.60

 Total Acres: 36
 Expires: 4/15/2025
 47° 40.379' N 92° 20.746' W

Species	Sticks	Dia.
Pine-Norway	7.1	15.7
Aspen	4.3	12.0
Pine-Jack	3.7	10.0
Spruce-White	5.0	16.0
Birch	3.0	10.0

Comments:

- Sale must be scaled.

Access:

Blocks: 1

Off the South Pike Management Road

Operational Periods:

- Pine Harvest: August 1 to March 15 for Block 1

White Spruce pulpwood

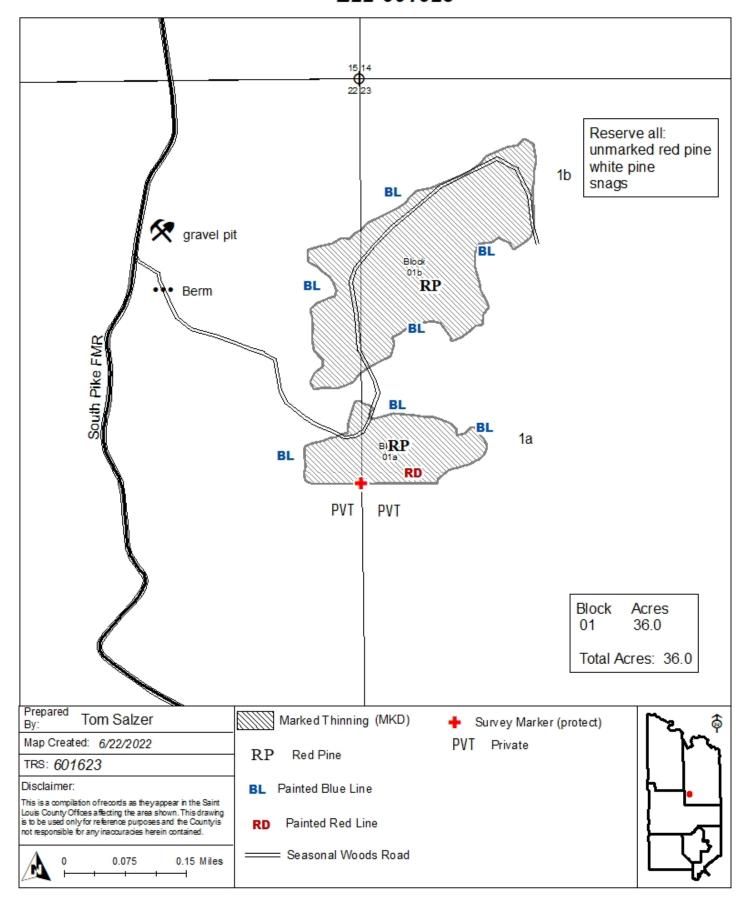
Block		Operational Periods						
1								
SOAV	Product		No Bid	Total Volume	A	ppraised V	alue	Total Value
Total	For All Block	s						
	Aspen pul	pwood		5 Cords	@	\$17.67	=	\$88.35
	Birch pulp	wood		1 Cords	@	\$5.04	=	\$5.04
	Jack Pine	pulpwood		7 Cords	@	\$16.48	=	\$115.36
	Norway Pi	ine pulpwood		490 Cords	@	\$29.92	=	\$14,660.80

1 Cords @

\$14.45

Total Appraised Value:

St. Louis County E22-601623









Tract #: 7 Virginia Area C19220091 Total Acres: 105

Blocks: 6

E22-611406

Total Appraised: \$15,460.26

Down Payment Required: \$2,319.04

Expires: 4/15/2025

Twp. 61N Rge. 14W Sec. 5, 6 and Twp. 62N Rge. 14W Sec. 30

47° 48.163' N 92° 9.904' W

Sale Administrator: Robert Cozzo

Species	Sticks	Dia.
Pine-Norway	4.0	12.2
Aspen	4.0	10.2
Pine-Jack	3.2	10.0
Spruce-White	2.8	9.0
Balsam Fir	2.4	7.5
Tamarack	2.6	8.4

Comments:

- This sale includes a self-directed thinning. 15-foot-wide skid trails will be cut with 40-foot-wide leave strips. Harvesting and skidding equipment width must not exceed 12 feet.
- Contact Sale Administrator to obtain key for the gate.

Operational Periods:

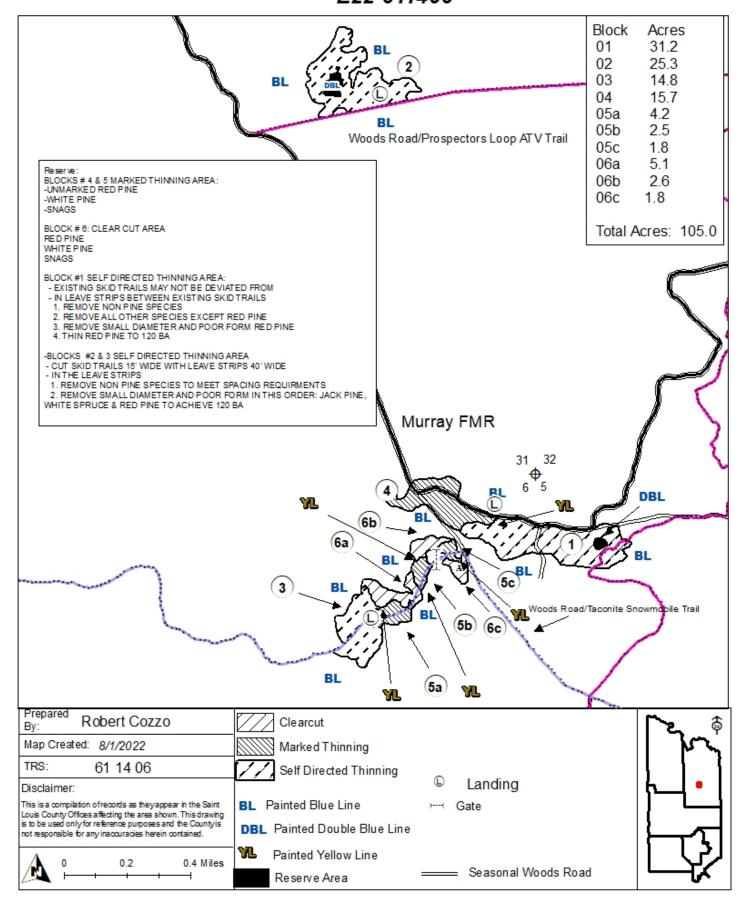
- Pine Harvest: August 1 to March 15 for Blocks 1, 2, 3, 4, 5

Block	Operational Periods
1, 2, 3, 4, 5	
6	Frozen ground or Dry soil after July 1st

SOAV	Product	No Bid	Total Volume	A	ppraised V	alue	Total Value
Total	For All Blocks						
	Aspen pulpwood		378 Cords	@	\$17.67	=	\$6,679.26
	Balsam Fir pulpwood		94 Cords	@	\$5.00	=	\$470.00
	Birch pulpwood		18 Cords	@	\$5.00	=	\$90.00
	Jack Pine pulpwood		82 Cords	@	\$5.00	=	\$410.00
	Norway Pine pulp & bolts		407 Cords	@	\$18.00	=	\$7,326.00
	Black Spruce pulpwood		11 Cords	@	\$5.00	=	\$55.00
	White Spruce pulpwood		53 Cords	@	\$5.00	=	\$265.00
	Tamarack pulpwood		33 Cords	@	\$5.00	=	\$165.00
			Т	otal	Appraised	Value:	\$15,460.26

Volume Per Block	Block 1	Block 2	Block 3	Block 4	Block 5	Block 6
Aspen pulpwood	38	52	81	23	24	160
Balsam Fir pulpwood	11	14	32	15	9	13
Birch pulpwood	4	1	2		5	6
Jack Pine pulpwood	3	8	44	3	21	3
Norway Pine pulp & bolts	31	93	29	201	53	
Black Spruce pulpwood	3		1			7
White Spruce pulpwood	3	20	7	23		
Tamarack pulpwood	3	30				

St. Louis County E22-611406







Tract #: 8 Virginia Area C19220092 **Total Acres: 45.9** Blocks: 2

V22-551706 **Total Appraised:** \$12,671.08 **Down Payment Required:** \$1,900.66 4/15/2025

Expires:

Twp. 55N Rge. 16W Sec. 6

Sale Administrator: John Muhich

47° 16.435' N 92° 32.854' W

Species	Sticks	Dia.
Aspen	5.3	13.8
Balsam Fir	3.7	8.1
Spruce-Black	3.8	7.5
Maple-Red	3.4	11.4
Balm Of Gilead	5.6	13.0
Tamarack	4.6	8.8

Comments:

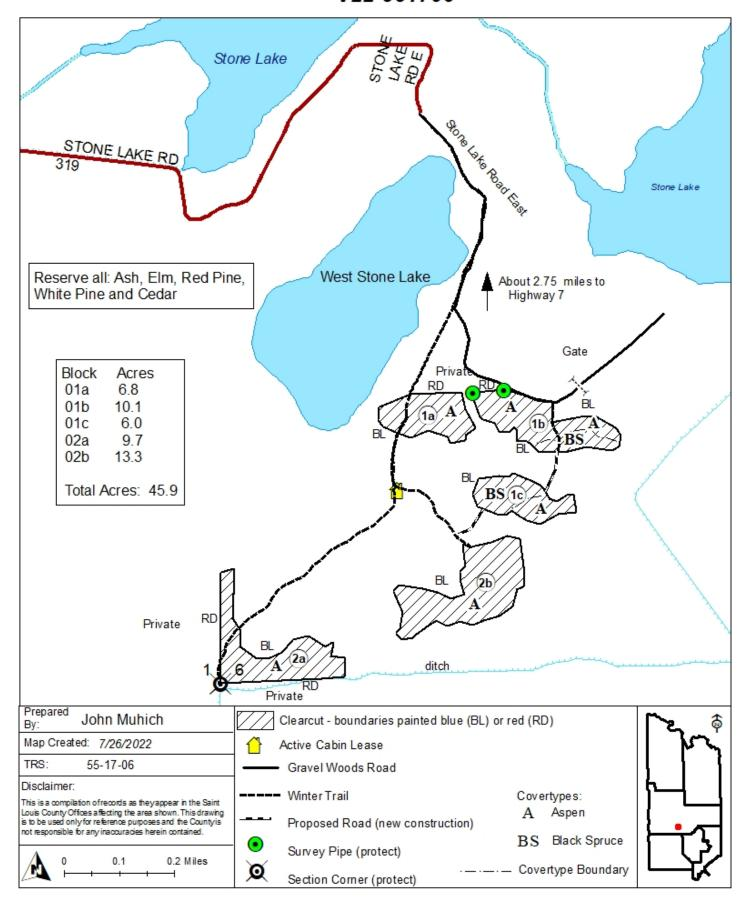
- The purchaser has the option to purchase this sale as advertised or to purchase all species as Sold On Appraised Volume (SOAV).
- Whole tree chipping/grinding will not be allowed if the sale is purchased as a scaled option.
- A minimum of \$1,000 of the down payment will be retained and will be held until the satisfactory completion of the contract.

Operational Periods:

Block		Operational Periods						
1 and 2		Frozen ground						
SOAV	Product		No Bid	Total Volume	A	Appraised V	alue	Total Value
Total I	For All Blocks							
	Aspen pulp	owood		507 Cords	@	\$17.67	=	\$8,958.69
	Balm Of Gi	lead pulpwood		29 Cords	@	\$16.98	=	\$492.42
	Balsam Fir	pulpwood		100 Cords	@	\$10.32	=	\$1,032.00
	Birch pulpy	wood		9 Cords	@	\$5.04	=	\$45.36
	Red Maple	pulpwood		70 Cords	@	\$2.97	=	\$207.90
	Black Sprud	ce pulpwood		102 Cords	@	\$17.41	=	\$1,775.82
	White Spru	ice pulpwood		8 Cords	@	\$14.45	=	\$115.60
	Tamarack p	oulpwood		13 Cords	@	\$3.33	=	\$43.29
				Т	otal	Appraised	Value:	\$12,671.08

Volume Per Block	Block 1	Block 2
Aspen pulpwood	154	353
Balm Of Gilead pulpwood		29
Balsam Fir pulpwood	57	43
Birch pulpwood	5	4
Red Maple pulpwood	5	65
Black Spruce pulpwood	101	1
White Spruce pulpwood	6	2
Tamarack pulpwood	13	

St. Louis County V22-551706









Tract #: 9 Virginia Area C19220093 V22-551804

Total Appraised: \$11,339.91

Down Payment Required: \$1,700.99

Twp. 55N Rge. 18W Sec. 4, 5 and Twp. 56N Rge. 18W

Sec. 33

47° 16.730' N 92° 38.364' W

Sale Administrator: Brandon Pierzina

Total Acres: 53.6 Blocks: 1

Species	Sticks	Dia.
Aspen	4.3	11.9
Balsam Fir	2.1	7.0
Maple-Red	2.2	8.7
Birch	2.4	9.6
Tamarack	2.0	7.0

Comments:

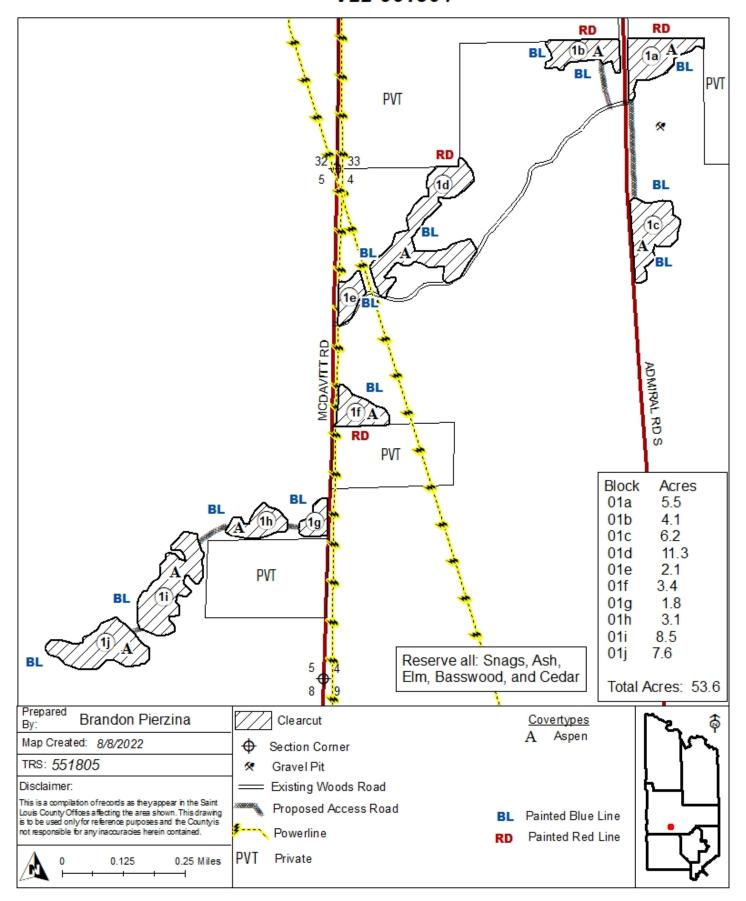
Expires: 4/15/2025

- The purchaser has the option to purchase this sale as advertised or to purchase all species as Sold On Appraised Volume (SOAV).
- Whole tree chipping/grinding will not be allowed if the sale is purchased as a scaled option.

Block	Operational Periods
1	Frozen ground

SOAV	Product	No Bid	Total Volume	Α	ppraised \	/alue	Total Value
Total	For All Blocks						
	Aspen pulpwood		538 Cords	@	\$17.67	=	\$9,506.46
	Balsam Fir pulpwood		151 Cords	@	\$10.32	=	\$1,558.32
	Birch pulpwood		16 Cords	@	\$5.04	=	\$80.64
	Red Maple pulpwood		61 Cords	@	\$2.97	=	\$181.17
	Tamarack pulpwood		4 Cords	@	\$3.33	=	\$13.32
			Т	otal	Appraised	Value:	\$11,339.91

St. Louis County V22-551804





Twp. 56N Rge. 16W Sec. 14, 15

Tract #: 10

St. Louis County November 03, 2022 Timber Auction

V22-561614 Sale Administrator: Kyle Andrews
Total Appraised: \$800.00

Virginia Area Total Appraised:
C19220094 Down Payment Required:
Total Acres: 12.9 Expires:

Expires: 4/15/2025 47° 20.391' N 92° 20.665' W

Blocks: 1

Species	Sticks	Dia.
Pine-Norway	4.7	9.6
Pine-Jack	3.9	7.9
Balsam Fir	3.2	8.0
Aspen	3.5	9.1
Birch	3.2	7.1
Maple-Red	3.0	8.0

Comments:

\$120.00

- This sale includes a self-directed thinning. 15-foot-wide skid trails will be cut with 40-foot-wide leave strips. Harvesting and skidding equipment width must not exceed 12 feet.

Access:

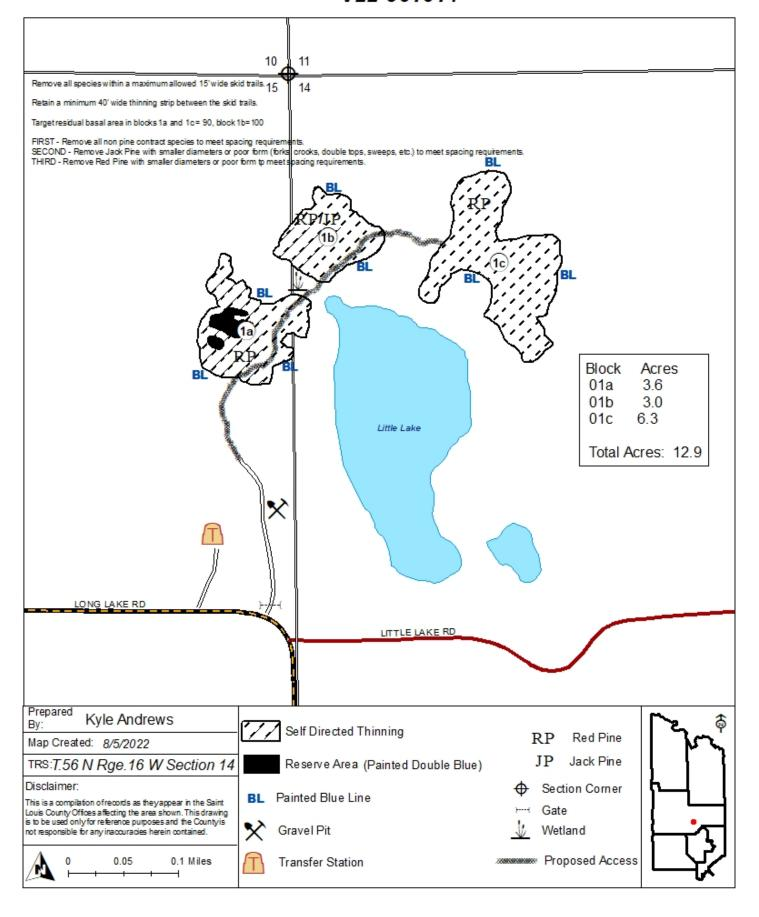
If harvesting this sale during dry soil conditions, a wetland crossing must be installed between Blocks 1a and 1b. At least one culvert will be needed at this crossing.

Operational Periods:

- Pine Harvest: August 1 to March 15 for Block 1

Block	Operational Periods						
1							
SOAV	Product	No Bid	Total Volume	A	ppraised V	alue	Total Value
Total	For All Blocks						
SOAV	Aspen pulpwood		9 Cords	@	\$5.00	=	\$45.00
SOAV	Balsam Fir pulpwood		11 Cords	@	\$5.00	=	\$55.00
SOAV	Birch pulpwood		2 Cords	@	\$5.00	=	\$10.00
SOAV	Red Maple pulpwood		1 Cords	@	\$5.00	=	\$5.00
SOAV	Jack Pine pulpwood		25 Cords	@	\$5.00	=	\$125.00
	Norway Pine pulpwood		112 Cords	@	\$5.00	=	\$560.00
			Т	otal	Appraised	Value:	\$800.00

St. Louis County V22-561614









\$7,705.63

Tract #: 11 Virginia Area C19220095 Total Acres: 61

Blocks: 3

Species

Balsam Fir

Maple-Red

Tamarack

Aspen

Ash

Birch

V22-561731

Total Appraised: \$7,705.63

Down Payment Required: \$1,155.84

10.0

Expires:

Twp. 55N Rge. 17W Sec. 32 and Twp. 56N Rge. 17W Sec. 31

Total Appraised Value:

47° 17.354' N 92° 32.621<u>'</u> W

Sale Administrator: John Muhich

C4' -l	D:-
Sticks	Dia.
5.7	14.3
3.8	10.0
4.4	11.0
4.1	7.9
5.1	10.9

3.6

Comments:

4/15/2025

- The purchaser has the option to purchase this sale as advertised or to purchase all species as Sold On Appraised Volume (SOAV).
- Whole tree chipping/grinding will not be allowed if the sale is purchased as a scaled option.
- This sale is being re-offered.

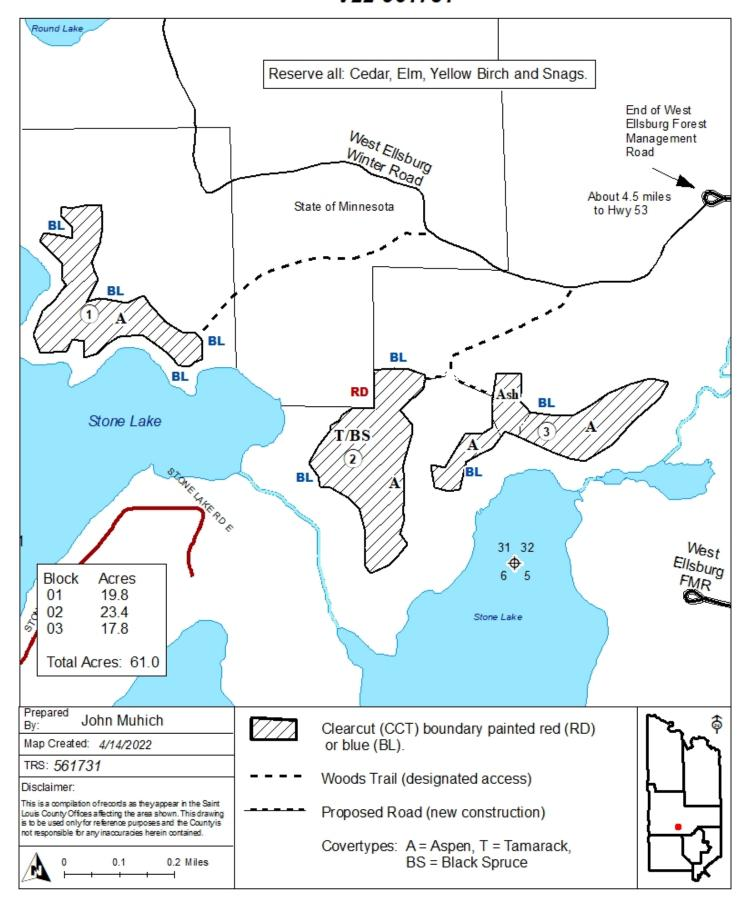
Access:

State DNR winter access permit 144-18-2403 is part of the timber sale contract, as per Harvest Provisions.

Block		Operational Periods						
1, 2 and 3		Frozen ground						
SOAV	Product		No Bid	Total Volume	A	Appraised V	alue	Total Value
Total F	or All Blocks	3						_
	Ash pulpwo	ood		154 Cords	@	\$2.10	=	\$323.40
	Aspen pulp	owood		343 Cords	@	\$12.37	=	\$4,242.91
	Balm Of Gi	lead pulpwood		4 Cords	@	\$11.89	=	\$47.56
	Balsam Fir	pulpwood		234 Cords	@	\$7.22	=	\$1,689.48
	Birch pulpy	wood		82 Cords	@	\$3.53	=	\$289.46
	Red Maple	pulpwood		121 Cords	@	\$2.08	=	\$251.68
	Black Sprud	ce pulpwood		44 Cords	@	\$12.19	=	\$536.36
	White Spru	ice pulpwood		10 Cords	@	\$10.11	=	\$101.10
	Tamarack p	pulpwood		96 Cords	@	\$2.33	=	\$223.68

Volume Per Block	Block 1	Block 2	Block 3
Ash pulpwood	18	11	125
Aspen pulpwood	146	96	101
Balm Of Gilead pulpwood			4
Balsam Fir pulpwood	82	40	112
Birch pulpwood	37	32	13
Red Maple pulpwood	98	8	15
Black Spruce pulpwood		44	
White Spruce pulpwood	7		3
Tamarack pulpwood		96	

St. Louis County V22-561731







Tract #: 12 Virginia Area C19220096 Total Acres: 35.4

Blocks: 3

V22-581319A

Total Appraised: \$4,712.52

Down Payment Required: \$706.88

Expires: 4/15/2025

Sale Administrator: Karl Rudstrom

Twp. 58N Rge. 13W Sec. 19, 30

47° 29.421' N 92° 2.585' W

Commen	ts:

- This sale includes a self-directed thinning. 15-foot-wide skid trails will be cut with 40-foot-wide leave strips. Harvesting and skidding equipment width must not exceed 12 feet.

Species	Sticks	Dia.
Pine-Norway	3.7	9.2
Balsam Fir	2.8	9.2
Aspen	4.0	8.5
Birch	2.8	5.4
Spruce-White	4.0	13.8
Maple-Red	2.0	5.6

Access:

Sale will require installation of a 18" x 60' culvert to access Block 1a. See Sale Administrator for details.

Operational Periods:

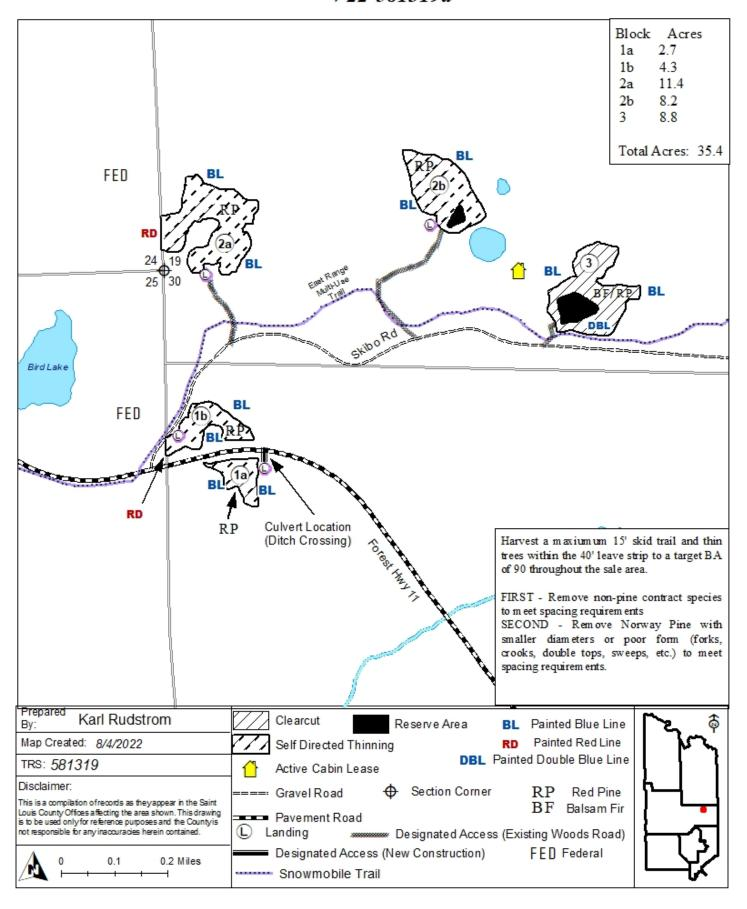
- Pine Harvest: August 1 to March 15 for Blocks 1 and 2

Block	Operational Periods
1, 2	
3	Frozen ground or Dry soil after July 1st

SOAV	Product	No Bid	Total Volume	Α	ppraised V	alue	Total Value
Total	For All Blocks						
SOAV	Aspen pulpwood		68 Cords	@	\$17.67	=	\$1,201.56
SOAV	Balsam Fir pulpwood		128 Cords	@	\$10.32	=	\$1,320.96
SOAV	Birch pulpwood		14 Cords	@	\$5.00	=	\$70.00
SOAV	Red Maple pulpwood		6 Cords	@	\$5.00	=	\$30.00
	Norway Pine pulpwood		405 Cords	@	\$5.00	=	\$2,025.00
SOAV	White Spruce pulpwood		13 Cords	@	\$5.00	=	\$65.00
			т	otal	Appraised	Value:	\$4 712.52

	B1 1.4	DI 1.0	DI 1 0
Volume Per Block	Block 1	Block 2	Block 3
Aspen pulpwood	16	2	50
Balsam Fir pulpwood	5	33	90
Birch pulpwood	3	8	3
Red Maple pulpwood		5	1
Norway Pine pulpwood	160	188	57
White Spruce pulpwood	2	1	10

St. Louis County V22-581319a







Tract #: 13 Virginia Area C19220097 Total Acres: 18

Blocks: 1

V22-601709

Total Appraised: \$2,833.77

Down Payment Required: \$425.07

Expires:

Twp. 60N Rge. 17W Sec. 9

Sale Administrator: John Muhich

47° 42.228' N 92° 30.381' W

Species	Sticks	Dia.
Aspen	5.5	13.9
Birch	4.3	10.2
Maple-Red	3.5	7.0
Spruce-White	5.7	12.0
Balsam Fir	2.0	5.0
Ash	4.5	9.0

Comments:

4/15/2025

- The purchaser has the option to purchase this sale as advertised or to purchase all species as Sold On Appraised Volume (SOAV).
- Whole tree chipping/grinding will not be allowed if the sale is purchased as a scaled option.
- This sale does not meet our cruising error standards. Please talk to the Sale Administrator for more information.
- The purchaser will be required to secure a Road Use Permit from the USFS Laurentian Ranger District in Aurora, MN. The Road Use Permit will involve road toll fees or a maintenance agreement.
- This sale is adjacent to a USFS timber sale and shares the same access route.

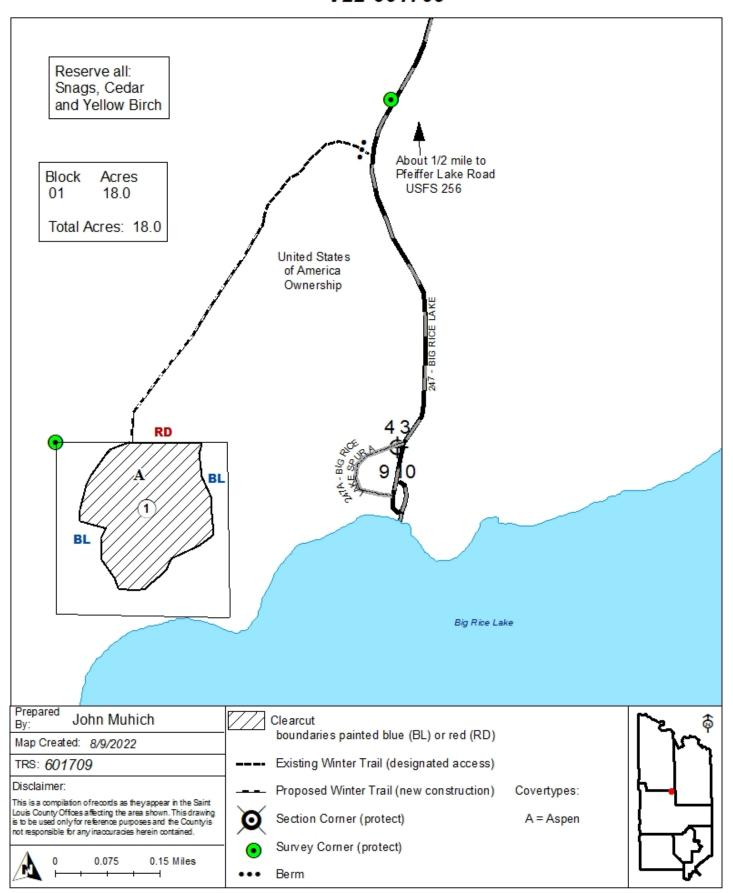
Access:

After timber sale operations have ended on site the purchaser is required to berm the access road as depicted on sale map.

Operational Periods:

Block		Operational Periods						
1		Frozen ground						
SOAV	Product		No Bid	Total Volume	A	ppraised V	alue	Total Value
Total	For All Blocks	5						
	Ash pulpw	ood		5 Cords	@	\$2.40	=	\$12.00
	Aspen pulp	owood		163 Cords	@	\$14.14	=	\$2,304.82
	Balsam Fir	pulpwood		5 Cords	@	\$8.26	=	\$41.30
	Birch pulpy	wood		50 Cords	@	\$4.03	=	\$201.50
	Red Maple	pulpwood		21 Cords	@	\$2.37	=	\$49.77
	Black Spru	ce pulpwood		2 Cords	@	\$13.93	=	\$27.86
	White Spru	ice pulp & bolts		17 Cords	@	\$11.56	=	\$196.52
				1	otal	Appraised	Value:	\$2,833.77

St. Louis County V22-601709







Tract #: 14 Pike Lake Area C19220098 Total Acres: 69

Blocks: 2

F22-541807

Total Appraised: \$16,838.48

Down Payment Required: \$2,525.77

Expires: 4/15/2025

Sale Administrator: Steven Boberg

Twp. 54N Rge. 18W Sec. 6, 7 and Twp. 54N Rge. 19W

Sec. 12, 13

47° 10.621' N 92° 40.521' W

Species	Sticks	Dia.
Aspen	3.8	10.5
Spruce-Black	3.8	7.1
Tamarack	3.8	6.8
Balm Of Gilead	3.2	11.0
Balsam Fir	3.1	0.0
Ash	2.6	9.4

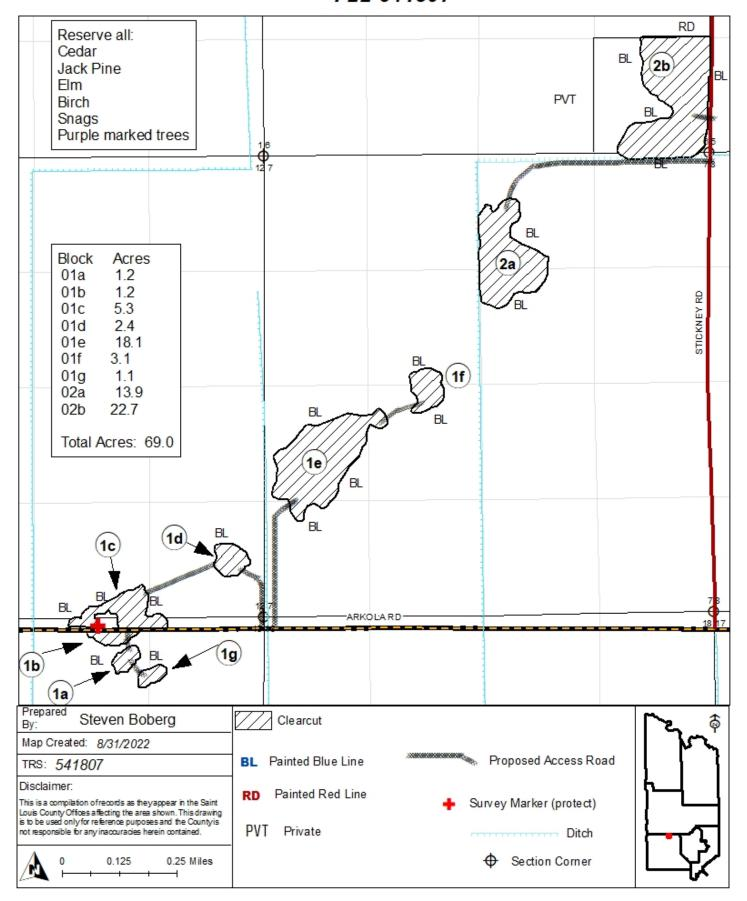
Access:

Sale can be accessed from both Arkola Road and Stickney Road.

Block	Ореі	ational Periods						
1 and 2	Froze	en ground						
SOAV	Product		No Bid	Total Volume	P	Appraised V	alue	Total Value
Total	For All Blocks							
SOAV	Ash pulpwood			24 Cords	@	\$2.70	=	\$64.80
	Aspen pulpwood			611 Cords	@	\$15.90	=	\$9,714.90
	Balm Of Gilead p	ulpwood		120 Cords	@	\$15.28	=	\$1,833.60
	Balsam Fir pulpw	ood		70 Cords	@	\$9.29	=	\$650.30
SOAV	Red Maple pulpv	vood		12 Cords	@	\$2.67	=	\$32.04
	Black Spruce pul	pwood		252 Cords	@	\$15.67	=	\$3,948.84
	Tamarack pulpw	ood		198 Cords	@	\$3.00	=	\$594.00
				7	otal	Appraised	Value:	\$16,838.48

Volume Per Block	Block 1	Block 2
Ash pulpwood	14	10
Aspen pulpwood	381	230
Balm Of Gilead pulpwood	66	54
Balsam Fir pulpwood	68	2
Red Maple pulpwood	10	2
Black Spruce pulpwood	101	151
Tamarack pulpwood	23	175

St. Louis County F22-541807







Tract #: 15 **Pike Lake Area** C19220099 **Total Acres: 56.8**

Blocks: 3

DI- d

F22-541810 **Total Appraised:** \$30,212.22 **Down Payment Required:** \$4,531.83

Twp. 54N Rge. 18W Sec. 3, 9, 10

Sale Administrator: Mark Baker

47° 10.789' N 92° 37.100' W

Species	Sticks	Dia.
Aspen	5.8	11.6
Balm Of Gilead	4.4	9.2
Balsam Fir	3.3	8.3
Maple-Red	2.4	7.2

Comments:

Expires: 4/15/2025

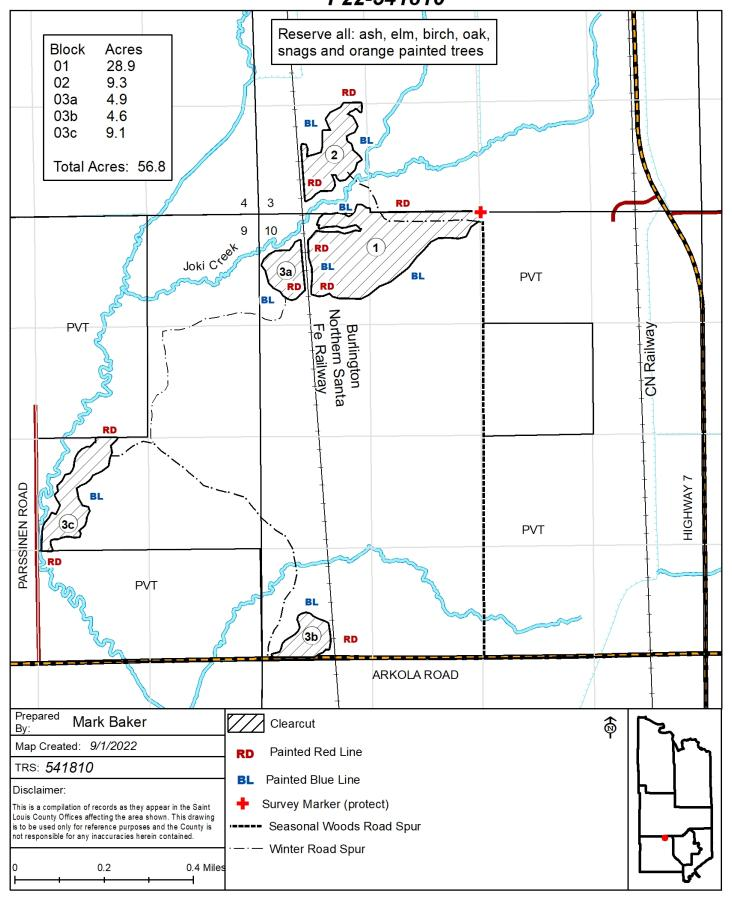
- -The purchaser has the option to purchase this sale as advertised or to purchase all species as Sold On Appraised Volume (SOAV).
- A minimum of \$2,000 of the down payment will be retained and will be held until the satisfactory completion of the contract.
- Whole tree chipping/grinding of scaled species will not be allowed.
- Access is off Arkola Road onto a ditch bank road that is on private land. We have a signed access agreement. If the private landowner places a gate on that road prior to harvest, the landowner's requirements for closure will be followed.

RIOCK		Operational Periods						
All		Frozen ground						
SOAV	Product		No Bid	Total Volume	A	ppraised V	alue	Total Value
Total	For All Block	s						
	Aspen pul	pwood		1591 Cords	@	\$17.67	=	\$28,112.97
	Balm Of G	ilead pulpwood		82 Cords	@	\$16.98	=	\$1,392.36
	Balsam Fir	pulpwood		59 Cords	@	\$10.32	=	\$608.88
SOAV	Red Maple	pulpwood		33 Cords	@	\$2.97	=	\$98.01
					otal	Appraised	Value:	\$30,212.22

Volume Per Block	Block 1	Block 2	Block 3
Aspen pulpwood	891	142	558
Balm Of Gilead pulpwood	25	36	21
Balsam Fir pulpwood	8		51
Red Maple pulpwood	12	8	13

On anational Davis da

St. Louis County *F22-541810*







Tract #: 16 Pike Lake Area C19220100 **Total Acres: 60.5**

Blocks: 2

Total Appraised: \$21,522.92 **Down Payment Required:** \$3,228.44

Expires: 4/15/2025

Sale Administrator: Daniel Preiner Twp. 54N Rge. 19W Sec. 34

47° 7.037' N 92° 44.278' W

Comments:

Species	Sticks	Dia.
Spruce-Black	3.4	7.4
Tamarack	3.4	7.4
Birch	2.1	5.8
Aspen	4.0	12.0
Balsam Fir	2.0	7.0

F22-541934

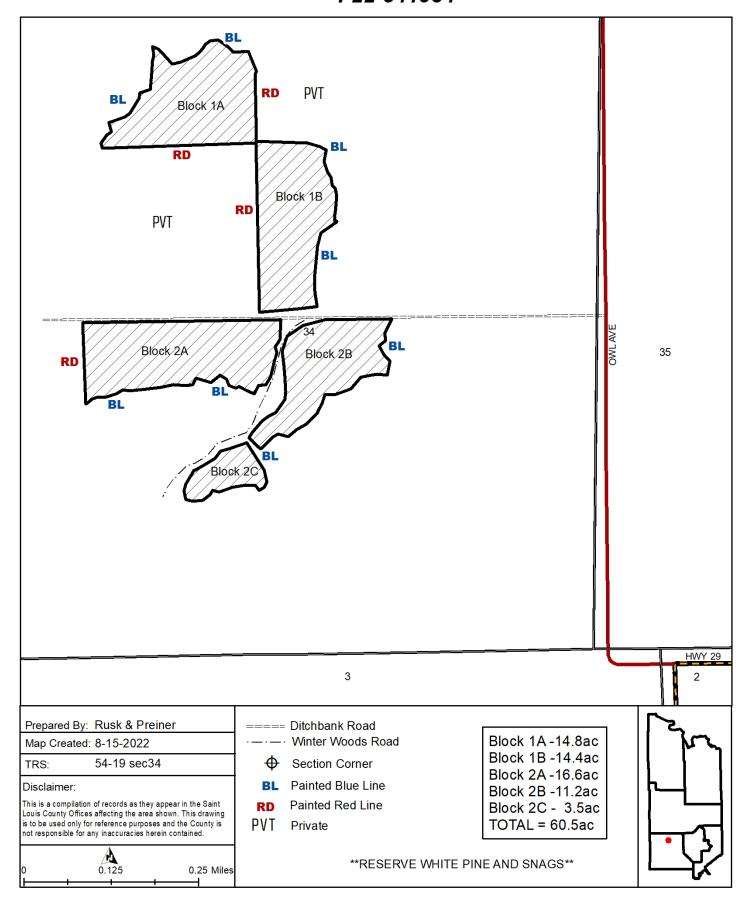
- -Dead Tamarack will be charged for at the sold price and will not be charged
- -Harvesting the residual tops or whole tree chipping/grinding will not be allowed.

Block	Operational Periods
1 & 2	Frozen ground

SOAV	Product	No Bid	Total Volume	A	ppraised V	alue	Total Value
Total	For All Blocks						
	Aspen pulpwood		6 Cords	@	\$17.67	=	\$106.02
	Balsam Fir pulpwood		2 Cords	@	\$10.32	=	\$20.64
SOAV	Birch pulpwood		17 Cords	@	\$5.04	=	\$85.68
	Black Spruce pulpwood		1076 Cords	@	\$17.41	=	\$18,733.16
	Tamarack pulpwood	Х	774 Cords	@	\$3.33	=	\$2,577.42
			Т	otal	Appraised	Value:	\$21,522.92

Volume Per Block	Block 1	Block 2
Aspen pulpwood		6
Balsam Fir pulpwood		2
Birch pulpwood	6	11
Black Spruce pulpwood	454	622
Tamarack pulpwood	334	440

St. Louis County *F22-541934*







Tract #: 17
Pike Lake Area
C19220101
Total Acres: 22.1

F22-542001

Total Appraised: \$10,579.08

Down Payment Required: \$1,586.86

Expires: 4/15/2025

Sale Administrator: John Kloster

Twp. 54N Rge. 20W Sec. 1, 2

47° 11.294' N 92° 49.814' W

Species	Sticks	Dia.	
Spruce-Black	3.5	5.6	
Tamarack	4.0	7.6	

Tamarack pulpwood

Operational Periods

Access:

Block

Blocks: 1

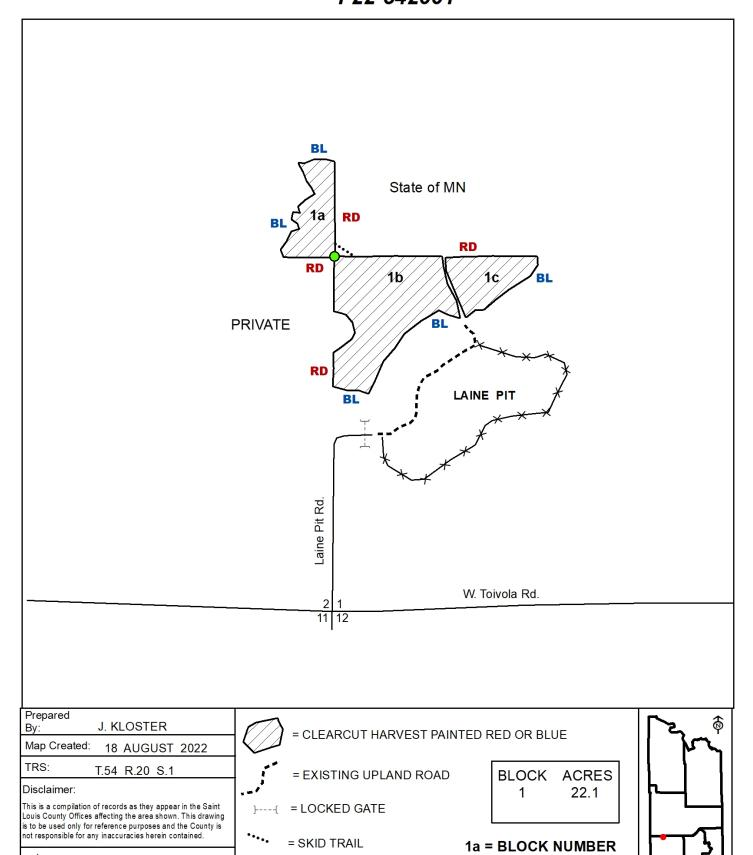
See sale map. Access is through a locked gate via the Laine Pit Road. Contact Sale Administrator for access if necessary.

1		Frozen ground						
SOAV	Product		No Bid	Total Volume	Appraised Value		Total Value	
Total For All Blocks								
Black Spruce pulpwood			544 Cords	@ \$19.15	=	\$10,417.60		

44 Cords @ \$3.67 = \$161.48

Total Appraised Value: \$10,579.08

St. Louis County *F22-542001*



= SECTION CORNER

RESERVE SNAGS

0.075

0.15 Miles







Tract #: 18 Pike Lake Area **Total Acres: 62.8** F22-542132

\$16,937.20

Expires: 4/15/2025

Twp. 54N Rge. 21W Sec. 32, 33

Sale Administrator: Daniel Preiner

C19220102

Total Appraised: Down Payment Required: \$2,540.58

47° 6.831' N 93° 1.744' W

Blocks: 2

Species	Sticks	Dia.
Aspen	4.9	11.6
Birch	4.1	11.5
Balsam Fir	2.5	8.2
Maple-Red	2.5	9.4
Balm Of Gilead	3.4	9.4
Spruce-Black	5.0	12.0

Comments:

- The purchaser has the option to purchase this sale as advertised or to purchase all species as Sold On Appraised Volume (SOAV).
- Whole tree chipping/grinding will not be allowed for scaled species if the sale is purchased as a scaled option.

Access:

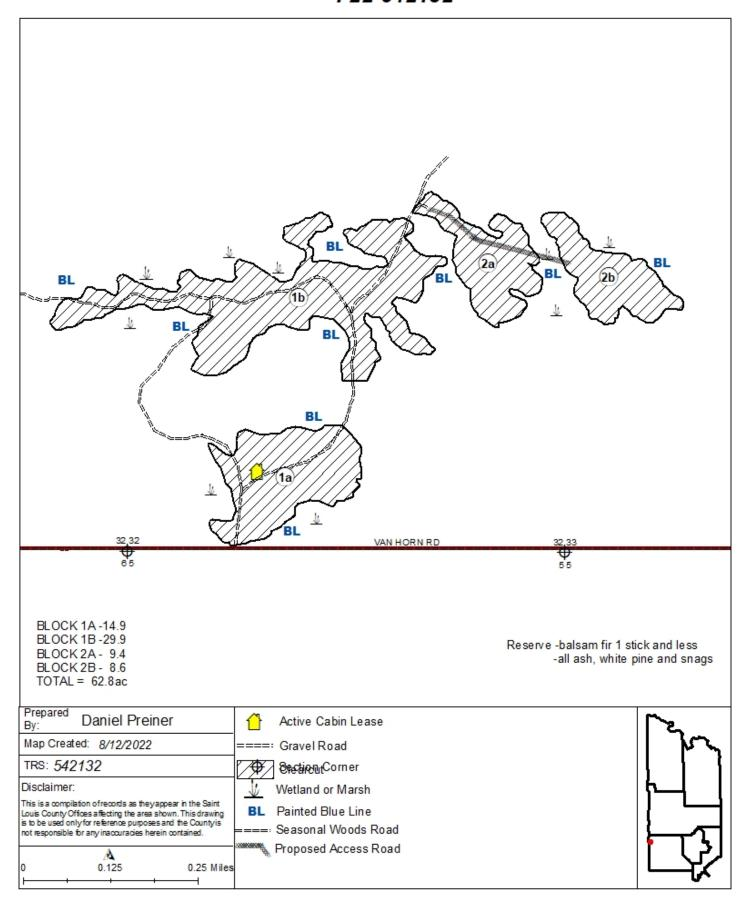
Access will be off of the Van Horn Road.

Block	Operational Periods
1, 2	Frozen ground

SOAV	Product	No Bid	Total Volume	Α	ppraised \	/alue	Total Value
Total	For All Blocks						
	Aspen pulpwood		731 Cords	@	\$17.67	=	\$12,916.77
	Balm Of Gilead pulpwood		16 Cords	@	\$16.98	=	\$271.68
	Balsam Fir pulpwood		231 Cords	@	\$10.32	=	\$2,383.92
SOAV	Birch pulpwood		234 Cords	@	\$5.04	=	\$1,179.36
SOAV	Red Maple pulpwood		39 Cords	@	\$2.97	=	\$115.83
	Black Spruce pulpwood		4 Cords	@	\$17.41	=	\$69.64
			Т	otal	Appraised	Value:	\$16,937.20

Volume Per Block	Block 1	Block 2
Aspen pulpwood	542	189
Balm Of Gilead pulpwood	16	
Balsam Fir pulpwood	166	65
Birch pulpwood	178	56
Red Maple pulpwood	24	15
Black Spruce pulpwood	4	

St. Louis County F22-542132









Tract #: 19 Pike Lake Area C19220103 Total Acres: 55.6

Blocks: 2

K22-511517

Total Appraised: \$9,745.34

Down Payment Required: \$1,461.80

Expires: 4/15/2025

Sale Administrator: Tim Rutka

Twp. 51N Rge. 15W Sec. 17

46° 53.947' N 92° 15.931' W

Species	Sticks	Dia.
Maple-Sugar	3.3	8.7
Basswood	4.7	13.3
Aspen	4.2	11.4
Birch	4.1	11.4
Balsam Fir	3.1	7.7
Maple-Red	3.2	9.7

Comments:

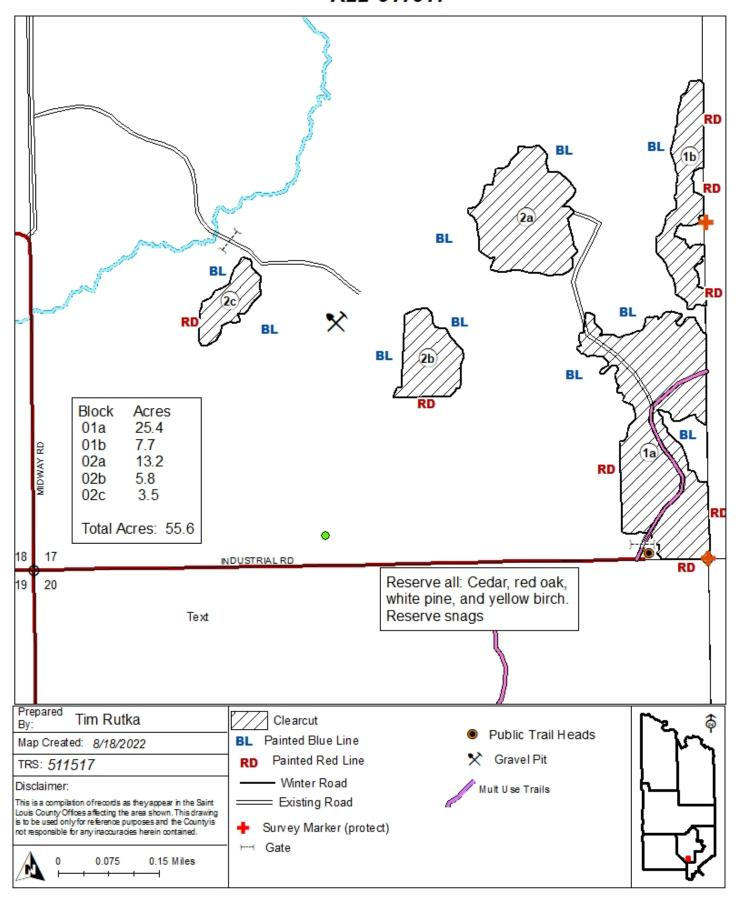
- Whole tree chipping/grinding will not be allowed for scaled species
- This sale is in the Emerald Ash Borer Quarantine Area.
- Hours of operation will be between 7 AM and 10 PM when operating in Block 1a between May 1 and September 30.

Block	Operational Periods
1 and 2	Frozen ground or Dry soil after July 1st

SOAV	Product	No Bid	Total Volume	A	ppraised V	alue	Total Value
Total I	For All Blocks						
SOAV	Ash pulpwood		18 Cords	@	\$3.00	=	\$54.00
	Aspen pulpwood		247 Cords	@	\$17.67	=	\$4,364.49
	Balm Of Gilead pulpwood		16 Cords	@	\$16.98	=	\$271.68
	Balsam Fir pulpwood		136 Cords	@	\$10.32	=	\$1,403.52
SOAV	Basswood pulpwood		339 Cords	@	\$4.34	=	\$1,471.26
SOAV	Birch pulpwood		151 Cords	@	\$5.04	=	\$761.04
SOAV	Red Maple pulpwood		48 Cords	@	\$2.97	=	\$142.56
SOAV	Sugar Maple pulpwood		349 Cords	@	\$3.41	=	\$1,190.09
	White Spruce pulp & bolts		6 Cords	@	\$14.45	=	\$86.70
			Т	otal	Appraised	Value:	\$9,745.34

Volume Per Block	Block 1	Block 2
Ash pulpwood	18	
Aspen pulpwood	207	40
Balm Of Gilead pulpwood	14	2
Balsam Fir pulpwood	72	64
Basswood pulpwood	169	170
Birch pulpwood	49	102
Red Maple pulpwood	44	4
Sugar Maple pulpwood	158	191
White Spruce pulp & bolts	3	3

St. Louis County K22-511517









Tract #: 20 Pike Lake Area C19220104 Total Acres: 63.7

Blocks: 4

K22-521404

Total Appraised: \$4,855.00

Down Payment Required: \$728.25

Expires: 4/15/2025

Sale Administrator: Josh Carlson

Twp. 52N Rge. 14W Sec. 4, 9

47° 0.639' N 92° 7.376' W

Species	Sticks	Dia.
Spruce-Black	3.5	6.6
Maple-Red	3.0	8.7
Birch	3.8	10.4
Balsam Fir	3.3	9.2
Tamarack	5.0	10.0
Maple-Sugar	4.0	17.0

Comments:

- This sale is being re-offered.
- This sale is in the Emerald Ash Borer Quarantine Area.
- There is an outrbreak of the Spruce Budworm infecting mainly the Balsam Fir. Only currently live trees were cruised.

Access:

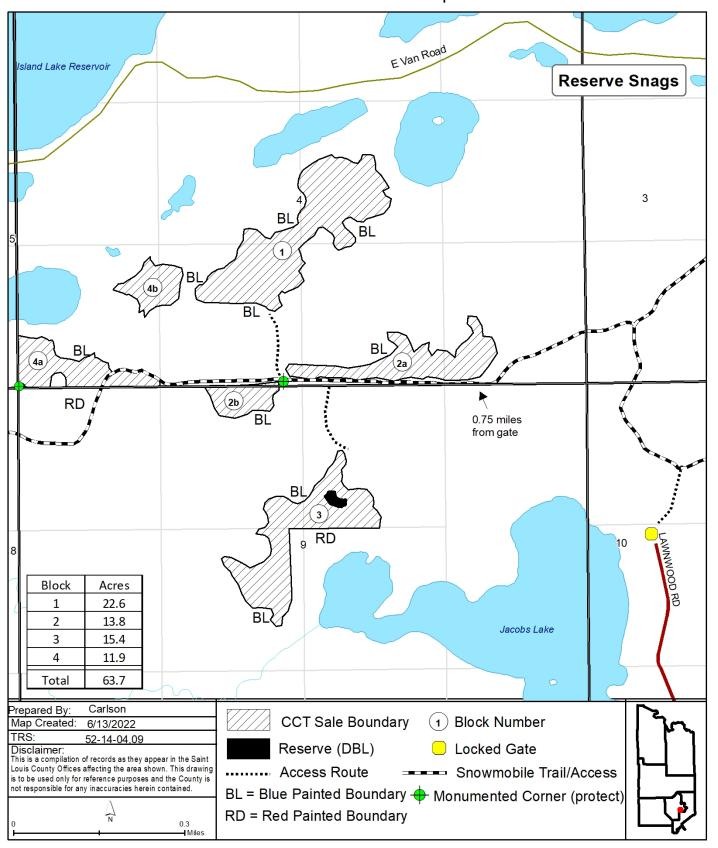
Sale is accessed utilizing the snowmobile trail.

Block	Operational Periods
1, 2, 3, 4	Frozen ground

SOAV	Product	No Bid	Total Volume	Α	ppraised V	'alue	Total Value
Total	For All Blocks						
	Aspen pulp & bolts		4 Cords	@	\$5.00	=	\$20.00
	Balm Of Gilead pulpwood		3 Cords	@	\$5.00	=	\$15.00
	Balsam Fir pulpwood		13 Cords	@	\$5.00	=	\$65.00
SOAV	Birch pulpwood		138 Cords	@	\$5.00	=	\$690.00
SOAV	Red Maple pulpwood		120 Cords	@	\$5.00	=	\$600.00
SOAV	Sugar Maple pulpwood		2 Cords	@	\$5.00	=	\$10.00
	Black Spruce pulp & bolts		686 Cords	@	\$5.00	=	\$3,430.00
	Tamarack pulpwood		5 Cords	@	\$5.00	=	\$25.00
			Т	otal	Appraised	Value:	\$4,855.00

Volume Per Block	Block 1	Block 2	Block 3	Block 4
Aspen pulp & bolts			4	
Balm Of Gilead pulpwood				3
Balsam Fir pulpwood			4	9
Birch pulpwood			79	59
Red Maple pulpwood			67	53
Sugar Maple pulpwood				2
Black Spruce pulp & bolts	441	245		
Tamarack pulpwood	5			

St. Louis County K22-521404 Sale Map







Tract #: 21 Pike Lake Area C19220105 **Total Acres: 37.4**

Blocks: 1

K22-531401 **Total Appraised:** \$6,472.82 **Down Payment Required:** \$970.92

Twp. 53N Rge. 14W Sec. 1, 12

Sale Administrator: Erik Anton

47° 5.928' N 92° 3.419' W

Species	Sticks	Dia.
Aspen	4.2	9.5
Birch	4.4	13.1
Balsam Fir	1.7	6.4
Spruce-White	3.7	10.7
Pine-Norway	5.7	19.3

Comments:

Expires: 4/15/2025

- There is an outbreak of Spruce Budworm infecting the conifer species on this sale. Only currently live trees were cruised.

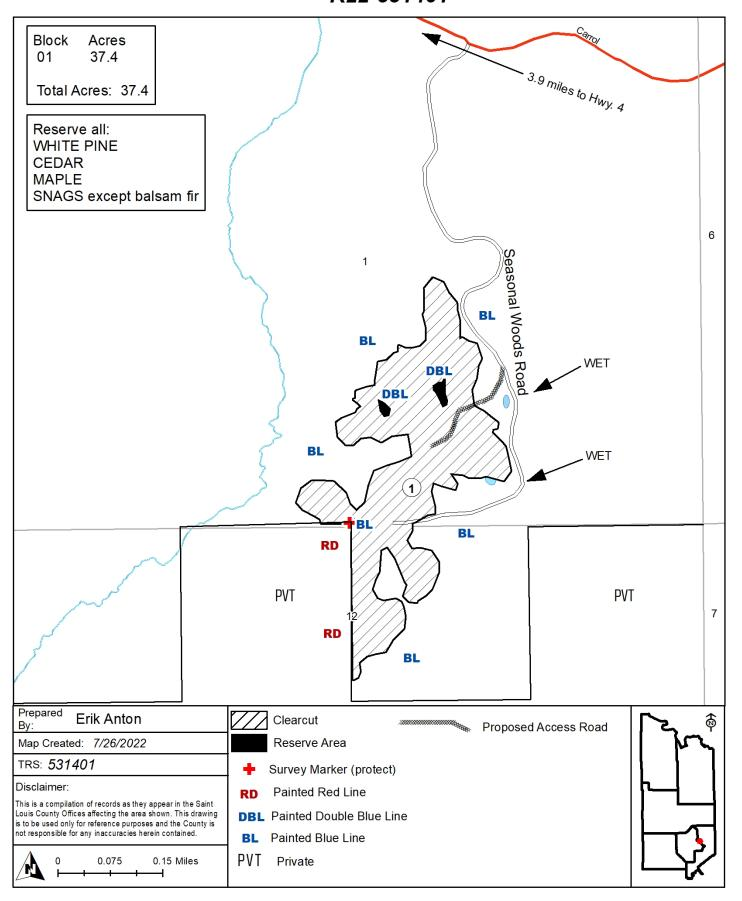
Access:

Sale access will be off the DNR managed Carrol Trail. To access the sale area a pre-existing tax forfeit woods road will be used for approximately 0.65 miles. This road will need to be widened, brushed, and possibly crowned. Proposed access will be constructed into the sale area for approximately 0.15 miles or further if desired.

Block		Operational Periods					
1		Frozen ground or Dry soil after road restriction	ons are lifted				
SOAV	Product	No Bid	Total Volume	Appraised Value	Total Value		

SOAV	Product	No Bid	Total Volume	Α	ppraised V	'alue	Total Value
Total	For All Blocks						
	Aspen pulpwood		227 Cords	@	\$17.67	=	\$4,011.09
	Balsam Fir pulpwood		159 Cords	@	\$5.00	=	\$795.00
SOAV	Birch pulpwood		223 Cords	@	\$5.04	=	\$1,123.92
	Norway Pine pulp & bolts		8 Cords	@	\$29.92	=	\$239.36
	White Spruce pulp & bolts		21 Cords	@	\$14.45	=	\$303.45
			To	otal	Appraised	Value:	\$6,472.82

St. Louis County *K22-531401*









Tract #: 22 Pike Lake Area C19220106

Total Acres: 66.7

Blocks: 3

K22-531533

Total Appraised: \$5,570.00 yment Required: \$835.50

Down Payment Required: \$835.50 Expires: 4/15/2025

Sale Administrator: Josh Carlson

Twp. 53N Rge. 15W Sec. 33

47° 1.792' N 92° 15.294' W

Species	Sticks	Dia.
Maple-Sugar	3.1	9.8
Basswood	4.3	11.4
Maple-Red	3.6	11.8
Birch	3.8	9.8
Birch-Yellow	3.4	11.9
Balsam Fir	3.6	8.9

Comments:

-Whole tree chipping/grinding will not be allowed.

Access:

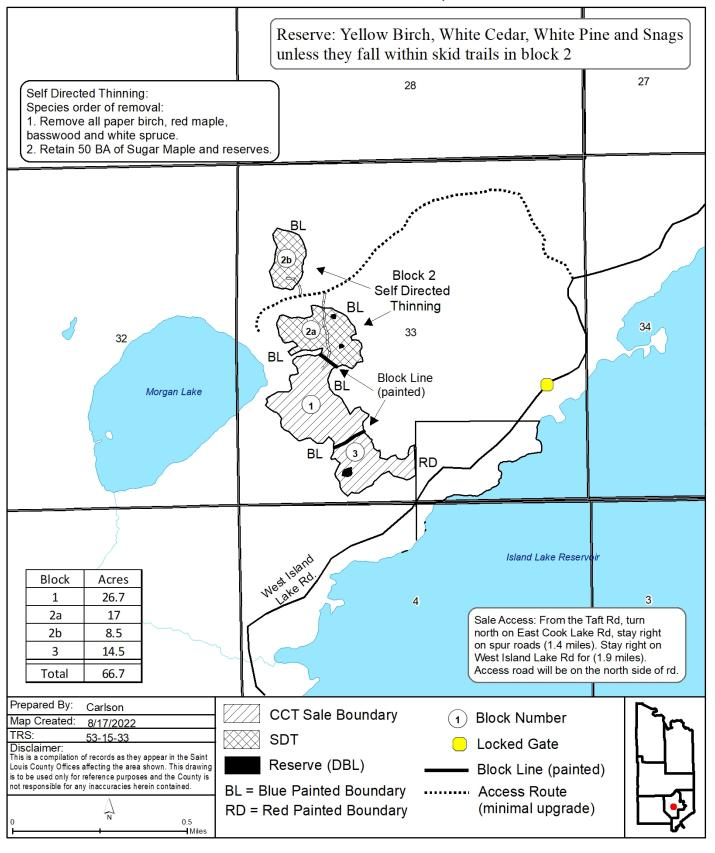
Timber is in good condition. Access road will need very little road work to make it drivable. Access will be through a locked Minnesota Power gate that will remain open for the duration of the sale.

Block	Operational Periods
1, 2, 3	Frozen ground

SOAV	Product	No Bid	Total Volume	Α	ppraised V	alue	Total Value
Total	For All Blocks						
	Ash pulpwood		13 Cords	@	\$5.00	=	\$65.00
	Aspen pulpwood		22 Cords	@	\$5.00	=	\$110.00
	Balsam Fir pulpwood		44 Cords	@	\$5.00	=	\$220.00
	Basswood pulpwood		300 Cords	@	\$5.00	=	\$1,500.00
	Birch pulpwood		110 Cords	@	\$5.00	=	\$550.00
	Yellow Birch pulpwood		1 Cords	@	\$5.00	=	\$5.00
	N.White Cedar pulpwood		1 Cords	@	\$5.00	=	\$5.00
	Red Maple pulpwood		165 Cords	@	\$5.00	=	\$825.00
	Sugar Maple pulpwood		446 Cords	@	\$5.00	=	\$2,230.00
	White Pine pulpwood		1 Cords	@	\$5.00	=	\$5.00
	White Spruce pulpwood		11 Cords	@	\$5.00	=	\$55.00
			Т	otal	Appraised	Value:	\$5,570.00

Volume Per Block	Block 1	Block 2	Block 3
Ash pulpwood	13		
Aspen pulpwood	5		17
Balsam Fir pulpwood	8		36
Basswood pulpwood	213	13	74
Birch pulpwood	49	48	13
Yellow Birch pulpwood		1	
N.White Cedar pulpwood		1	
Red Maple pulpwood	45	93	27
Sugar Maple pulpwood	174	185	87
White Pine pulpwood		1	
White Spruce pulpwood		11	

St. Louis County K22-531533 Sale Map









Tract #: 23 Pike Lake Area C19220107

Blocks: 3

Total Acres: 108.2

B22-551415

Total Appraised: \$61,286.28

Down Payment Required: \$9,192.94

Expires: 4/15/2025

Sale Administrator: Anna Earley

Twp. 55N Rge. 14W Sec. 10, 15

47° 15.181' N 92° 6.326' W

Species	Sticks	Dia.
Aspen	4.6	9.6
Balsam Fir	2.7	6.3
Birch	3.9	9.7
Maple-Red	2.8	7.7
Balm Of Gilead	4.4	7.7
Spruce-White	5.6	17.2

Comments:

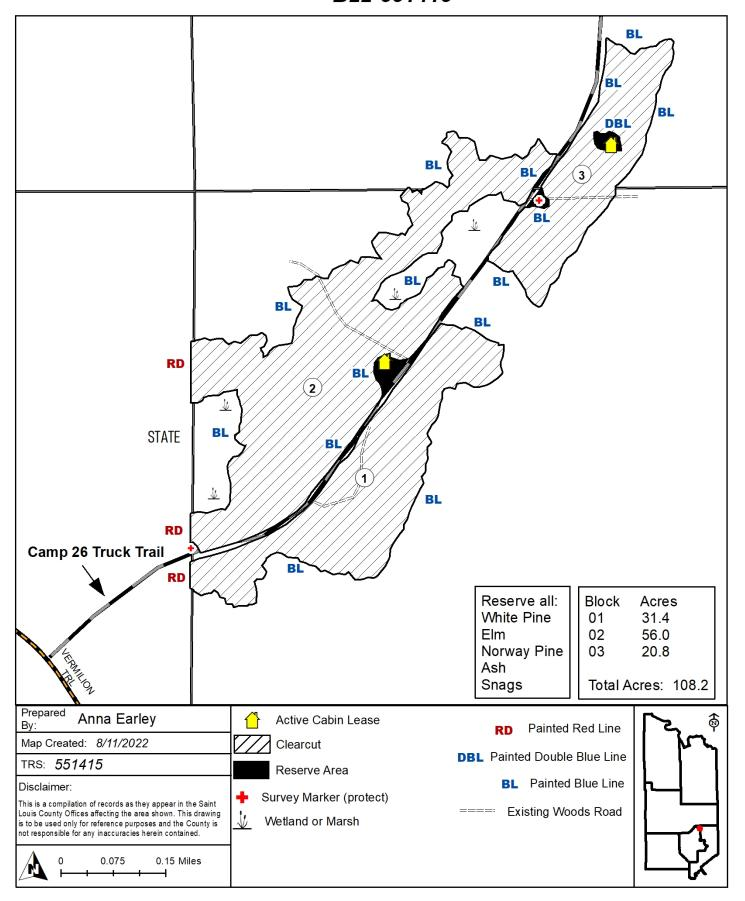
- The purchaser will be required to secure a Road Use Permit from the USFS Laurentian Ranger District in Aurora, MN. The Road Use Permit will involve road toll fees or a maintenance agreement.
- There is an outbreak of Spruce Budworm infecting the conifer species on this sale. Only currently live trees were cruised.

Block	Operational Periods
1, 2, 3	Frozen ground

SOAV	Product	No Bid	Total Volume	Α	ppraised V	alue	Total Value
Total	For All Blocks						
	Aspen pulpwood		2487 Cords	@	\$21.21	=	\$52,749.27
	Balm Of Gilead pulpwood		56 Cords	@	\$20.38	=	\$1,141.28
	Balsam Fir pulpwood		425 Cords	@	\$12.38	=	\$5,261.50
SOAV	Birch pulpwood		143 Cords	@	\$6.05	=	\$865.15
SOAV	Red Maple pulpwood		66 Cords	@	\$3.56	=	\$234.96
	Black Spruce pulpwood		8 Cords	@	\$20.89	=	\$167.12
	White Spruce pulpwood		50 Cords	@	\$17.34	=	\$867.00
			Т	otal	Appraised	Value:	\$61,286.28

Volume Per Block	Block 1	Block 2	Block 3
Aspen pulpwood	870	1295	322
Balm Of Gilead pulpwood	49	7	
Balsam Fir pulpwood	178	153	94
Birch pulpwood	6	88	49
Red Maple pulpwood	5	46	15
Black Spruce pulpwood		5	3
White Spruce pulpwood	26	24	

St. Louis County *B22-551415*









Tract #: 24
Pike Lake Area
C19220108

Total Acres: 124.2

Blocks: 3

B22-531212

Total Appraised: \$12,294.13

Down Payment Required: \$1,844.12

Expires: 4/15/2025

Sale Administrator: Anna Earley

Twp. 53N Rge. 12W Sec. 1, 2, 11, 12

47° 5.913' N 91° 48.518' W

Species	Sticks	Dia.
Birch	3.9	10.8
Balsam Fir	2.7	6.4
Aspen	3.8	9.5
Ash	3.3	8.8
Maple-Sugar	3.0	7.8
Spruce-White	4.4	10.7

Comments:

- This sale is being re-offered.
- This sale is in the Emerald Ash Borer Quarantine Area.
- There is an outbreak of Spruce Budworm infecting mainly the Balsam Fir on this sale. Only currently live trees were cruised.

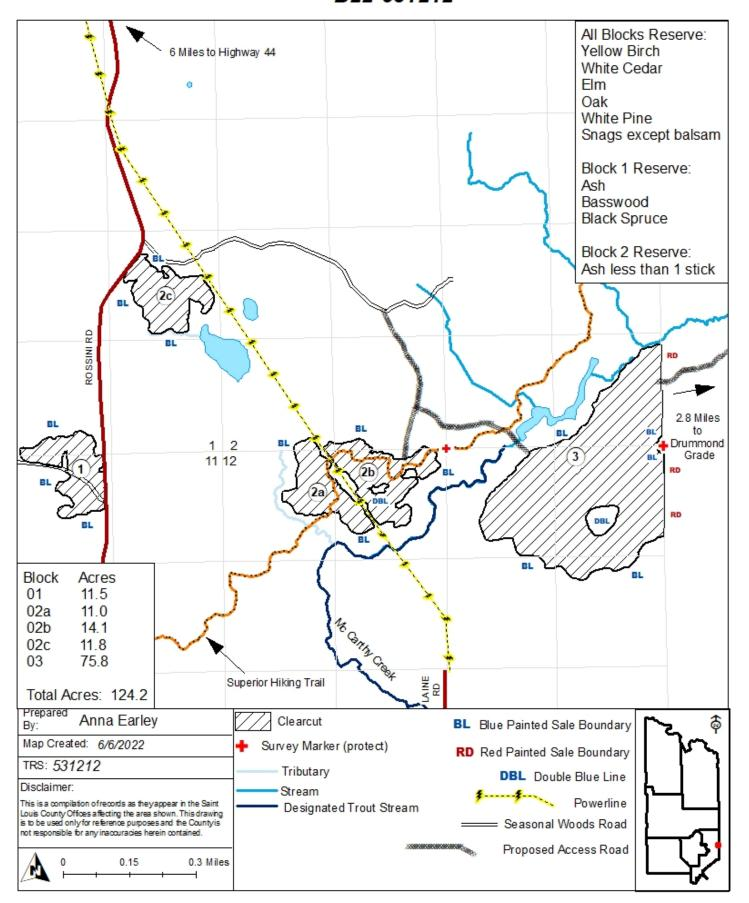
Operational Periods:

Block	Operational Periods
1	Frozen ground or Dry soil after July 1st
2 & 3	Frozen ground

SOAV	Product	No Bid	Total Volume	A	ppraised V	'alue	Total Value	
Total	Total For All Blocks							
SOAV	Ash pulpwood		161 Cords	@	\$3.00	=	\$483.00	
	Aspen pulpwood		321 Cords	@	\$17.67	=	\$5,672.07	
	Largetooth Aspen pulpwood		75 Cords	@	\$17.67	=	\$1,325.25	
SOAV	Balsam Fir pulpwood	Х	244 Cords	@	\$5.00	=	\$1,220.00	
SOAV	Basswood pulpwood		22 Cords	@	\$4.34	=	\$95.48	
SOAV	Birch pulpwood		291 Cords	@	\$5.04	=	\$1,466.64	
SOAV	Red Maple pulpwood		79 Cords	@	\$3.41	=	\$269.39	
SOAV	Sugar Maple pulpwood		110 Cords	@	\$3.41	=	\$375.10	
	Black Spruce pulpwood		2 Cords	@	\$14.45	=	\$28.90	
	White Spruce pulpwood		94 Cords	@	\$14.45	=	\$1,358.30	
			Т	otal	Appraised	Value:	\$12,294.13	

Volume Per Block	Block 1	Block 2	Block 3
Ash pulpwood		97	64
Aspen pulpwood	25	36	260
Largetooth Aspen pulpwood			75
Balsam Fir pulpwood	161	83	
Basswood pulpwood	8		14
Birch pulpwood	18	175	98
Red Maple pulpwood		3	76
Sugar Maple pulpwood	15	95	
Black Spruce pulpwood		2	
White Spruce pulpwood	3	91	

St. Louis County B22-531212









Tract #: 25 Pike Lake Area C19220109

Blocks: 5

C19220109 Total Acres: 104.1 B22-541320

Total Appraised: \$25,251.69

Down Payment Required: \$3,787.75

Expires: 4/15/2025

Sale Administrator: Robert Benson

Twp. 54N Rge. 13W Sec. 17, 20

47° 9.307' N 92° 0.853' W

Species	Sticks	Dia.
Aspen	3.8	11.1
Birch	3.8	11.9
Spruce-Black	3.2	7.3
Spruce-White	4.2	13.1
Balsam Fir	2.3	7.1
Balm Of Gilead	2.6	9.3

Comments:

- The purchaser has the option to purchase this sale as advertised or to purchase all species as Sold On Appraised Volume (SOAV).
- Whole tree chipping/grinding will not be allowed if the sale is purchased as a scaled option.

Access:

Access is off the North Branch Carrol Trail, which is located approximately 7 1/4 miles east off Hwy 4. An alternative route may be utilized which extends north from the Hulligan Forest Management Road and has a similar ETA.

Operational Periods:

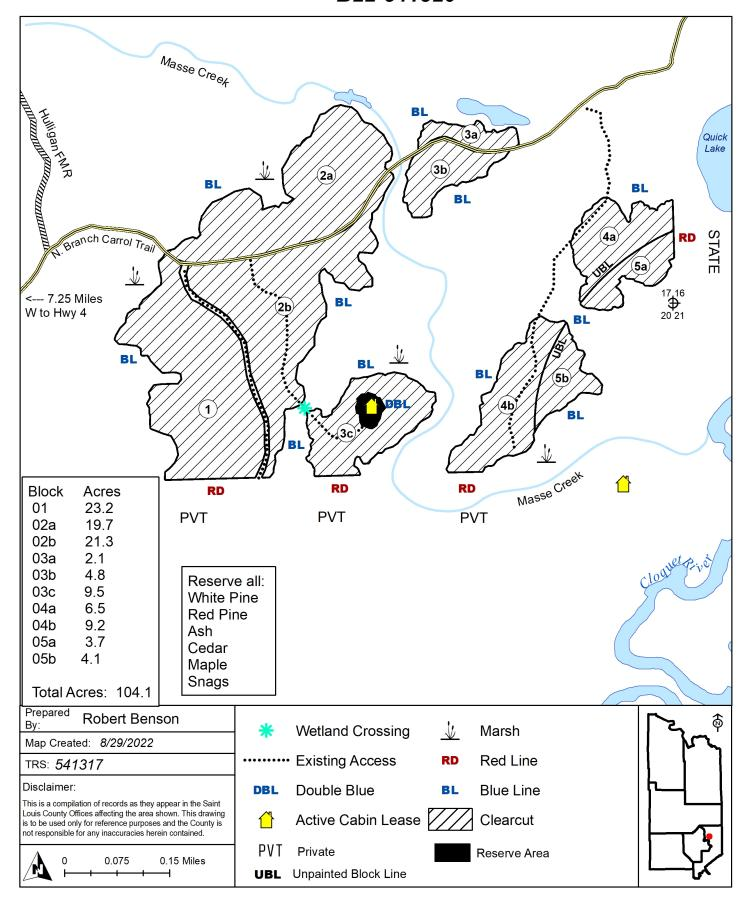
- Wood Turtle: After September 15 for Block 5

Block	Operational Periods
1, 2, 3, 4	Frozen ground or Dry soil after July 1st
5	Frozen ground

SOAV	Product	No Bid	Total Volume	Α	ppraised V	alue	Total Value
Total	For All Blocks						
	Aspen pulpwood		953 Cords	@	\$19.44	=	\$18,526.32
	Balm Of Gilead pulpwood		12 Cords	@	\$18.68	=	\$224.16
SOAV	Balsam Fir pulpwood		101 Cords	@	\$11.35	=	\$1,146.35
SOAV	Birch pulpwood		384 Cords	@	\$5.54	=	\$2,127.36
	Black Spruce pulpwood		88 Cords	@	\$19.15	=	\$1,685.20
	White Spruce pulpwood		97 Cords	@	\$15.90	=	\$1,542.30
			Т	otal	Appraised	Value:	\$25,251.69

Volume Per Block	Block 1	Block 2	Block 3	Block 4	Block 5
Aspen pulpwood	152	298	166	227	110
Balm Of Gilead pulpwood		3		6	3
Balsam Fir pulpwood	15	32	25	20	9
Birch pulpwood	157	99	26	66	36
Black Spruce pulpwood		69	19		
White Spruce pulpwood		31	37	19	10

St. Louis County *B22-541320*






Exhibit B1. Harvesting Provisions Standard Contract Provisions

1. Access, Landings and Skid Trails

1.1. Location

- 1.1.1 Std The location and construction of roads, skid trails, and landings must be approved by the Seller.
- 1.1.2 Std Place fueling and maintenance areas outside of filter strips, riparian management zones and wetlands, where possible. Locations must be approved by the Seller.

1.2. Specifications

- 1.2.1 Std No leaning, hanging or bent trees will be left, nor will stumps or debris be pushed against standing timber.
- 1.2.2 Std Placement of earthen material or corduroy may be required to prevent excessive rutting on roads or skid trails, as determined by the Seller.
- 1.2.3 Std All borrow pits, ditches and other exposed soil areas must be sloped to 2:1 or flatter unless approved by the Seller.
- 1.2.4 Std All logging roads and skid trails must be shaped so as to allow for proper drainage and erosion control at all times.
- 1.2.5 Std Water control structures, such as water bars, slash mats, diversion channels, hay bales or other appropriate measures must be constructed and maintained as needed or as determined by the seller.

1.3. Maintenance

1.3.1 Std - Purchaser must maintain or immediately repair any access that is located on an established road or trail. If damage occurs to a public road, purchaser will immediately contact the Seller and the road authority for direction and repair requirements.

1.4. Gating and Signing

1.4.1 Std - A sign, provided by the Seller, with the Timber Harvesting Contract number will be posted and maintained by Purchaser on the access to the sale area.

2. Slash

2.0.1 Std - No slash may be left within 50 feet of any road, trail, stream, red painted harvest boundary or structure unless otherwise agreed upon.

3. Harvest Practices

- 3.0.1 Std Cutting must proceed in a manner which will protect site productivity and ensure regeneration.
- 3.0.2 Std Painted boundary trees must not be cut.
- 3.0.3 Std Exposure of mineral soil must be minimized in filter strips. Equipment movement in the filter strip should generally be perpendicular to the wetland and not parallel to it.

Standard Contract Provisions Exhibit B1 - Page 1 of 3

Exhibit B1. Harvesting Provisions Standard Contract Provisions

- 3.0.4 Std Skidding of timber within the right-of-way or across any road must be approved by the Seller.
- 3.0.5 Std Stump heights must be no more than the stem diameter or 10" whichever is less.

4. Reserves

4.0.1 Std - Reserve and limit damage to pre-existing coarse woody debris.

5. Operational Periods

5.1. Harvest and Skidding

- 5.1.1 Std Purchaser is responsible for monitoring conditions and postponing, shutting down or modifying operations to prevent site damage.
- 5.1.16 Std -If this contract was purchased under restricted bidding conditions, the contract is deemed non-transferable and cannot be reassigned.

7. Other

7.0.1 Std - If an unsafe condition is identified, the purchaser is required to take immediate steps to mitigate the hazard and notify the Seller.

8. Scaling of Timber

- 8.0.1 Std Products to be ground scaled must be piled so that an accurate scale can be made.
- 8.0.2 Std Consumer Scaling
 - (1) The instructions in the load ticket booklet are part of this agreement.
 - (2) A scale ticket must accompany each load of scaled species delivered.
 - (3) Any penalties assessed against the Purchaser will be charged to the contract and subtracted from any block credit, downpayment balance or will be billed for each penalty assessed.
 - (4) Consumer Scaling is not allowed after the contract completion date unless a Consumer Scaling extension has been authorized by the Seller. Therefore, with the exception of SOAV wood and wood under a Consumer Scaling extension, all cut products that remain on the landings must be scaled by the seller.
- 8.0.3 Std Purchaser must give the Seller three days notice before on-site scales will be made. The Seller's costs may be billed to the Purchaser for all scaling involving less than 30 cords per scaling trip.

9. Timber Utilization


9.0.1 Std - No snags or coarse woody debris may be utilized.

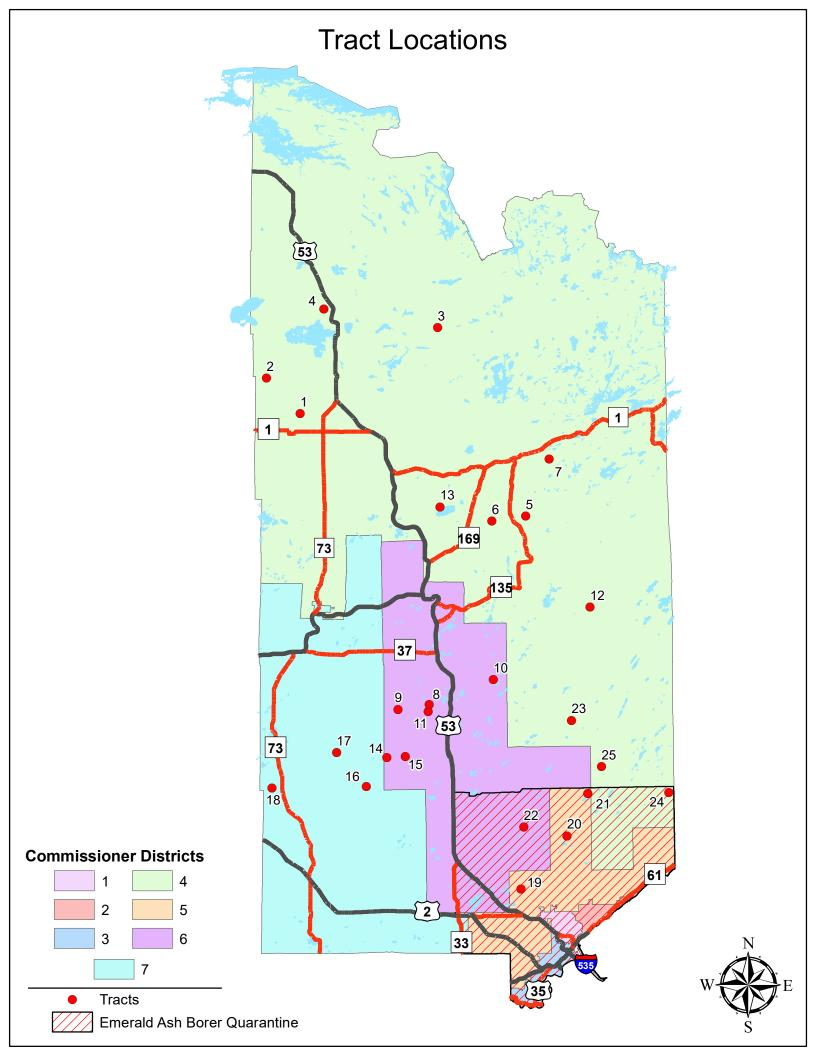
Standard Contract Provisions Exhibit B1 - Page 2 of 3

Exhibit B1. Harvesting Provisions Standard Contract Provisions

- 9.0.2 Std All bole material in the main stem of trees of the species listed in the Contract as harvest trees which contain one 100-inch cordwood sticks with a top diameter of at least 3 inches for spruce and tamarack and 4 inches for all other species are included in the sale volume. All other material will be defined as residual (tops, limbs and undersized).
- 9.0.3 Std Purchaser will be billed for any timber that is sold and not utilized.
- 9.0.4 Std Some or all of the down payment may be held to ensure removal of bio-fuels piles.
- 9.0.5 Std Piles left on site beyond one year from completion of a Block may be disposed of by the Seller at the Purchaser's expense.
- 9.0.6 Std The Purchaser will notify the Seller of their intention to store cut products, including residues to be chipped, prior to placing any piles. The location of piles and their size will be at the Seller's discretion.
- 9.0.7 Std No less than 20% of the harvested tops on the sale must be reserved and evenly distributed on the site. The Seller and Purchaser will determine which species or combination of species will have tops reserved. No refunds will be made for residuals that are reserved.
- 9.0.8 Std SOAV species are intended to include the entire above ground portion of the tree, including residuals and may be removed at the discretion of the contractor, unless otherwise specified. Roundwood measure is shown for bidding purposes only, and does not include any estimate of residuals.
- 9.0.9 Std The residuals of the Scaled species will be available for purchase on this sale. A contract amendment for the additional volume must be completed and additional payment made before any residuals may be removed.

Standard Contract Provisions Exhibit B1 - Page 3 of 3







Land and Minerals Department

Public Oral Timber Auction



November 3, 2022 11:00 A.M. Cotton Town Hall - Cotton, MN

Barrier Free: All St. Louis County Timber Auctions are accessible to the handicapped. Attempts will be made to accommodate any other individual needs for special services. Contact the St. Louis County Land and Minerals Department (218-726-2606) prior to the auction, so necessary arrangements can be made.